The Honorable Robert S. Lasnik 1 2 3 4 5 6 UNITED STATES DISTRICT COURT 7 WESTERN DISTRICT OF WASHINGTON AT TACOMA 8 SUSAN SOTO PALMER, et al., NO. 3:22-cv-05035-RSL 9 Plaintiffs, 10 DECLARATION OF NICHOLAS PHARRIS IN SUPPORT OF DEFENDANT SECRETARY OF STATE STEVEN 11 v. HOBBS'S MEMORANDUM STEVEN HOBBS, et al., REGARDING REMEDIAL MAPS 12 Defendants. 13 JOSE TREVINO, et al. 14 15 Intervenor-Defendants. 16 I, Nicholas Pharris, declare as follows: 17 I am over the age of 18, competent to testify as to the matters herein, and make 18 this declaration based on my personal knowledge. I am currently employed as the Support Lead 19 for the VoteWA/TotalAddress election management system in the Elections Division of the Office 20 of the Secretary of State, a position I have held since 2019. 21 2. In 2011 and 2012, I worked for the Washington State Redistricting Commission 22 as a GIS and data analyst. 23 I served as Washington's designated Redistricting Data Liaison for the 2020 24 Census. 25 26

24

25





A possible remedy is to move block 530019505001067 (population 8) from LD 9 to LD 13. This area is actually contiguous with the unincorporated area to the east in LD 13 along

13

14

15

16

17

18

19

20

21

22

23

24

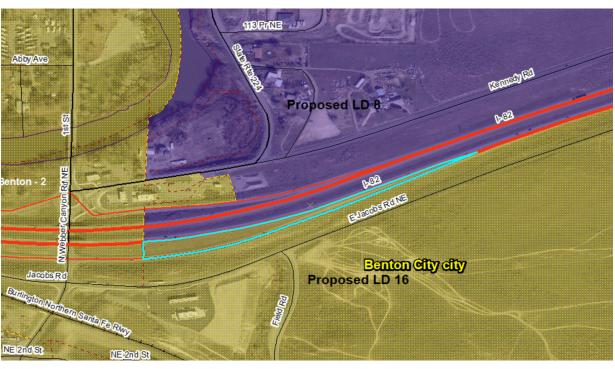
25

the right of way of Cemetery Rd; for Census purposes, the city limits are approximated as 1 running along the centerline of the road. 2 10. Benton County: LD 15/LD 16, Benton County Commissioner Districts 1 and 2: 3 4 5 6 7 8 Proposed LD 16 9 10 Proposed LD 15 11 12 13 14 15 16 17 18 Benton -19 Proposed LD 16 20 21 22 23 24 Proposed LD 15 25 26

A possible remedy is to move block 530050120001039 (population zero) from LD 16 to LD 15.

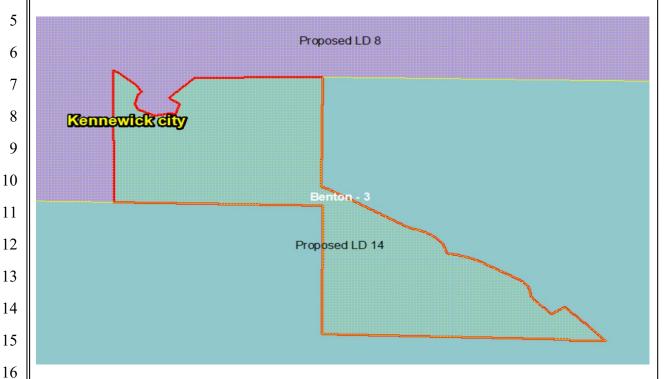
11. Benton County: LD 8/LD 16, city limits of Benton City:





A possible remedy is to move block 530050108071017 (population zero) from LD 16 to LD 8.

12. Benton County: LD 8/LD 14, city limits of Kennewick as modified by Ordinance 6001, effective 12/14/2022:





1

2

3

4

17

18

19

20

21

22

23

24

25

A possible remedy is to move blocks 530050115042006 and 530050115061031 (total population 8) from LD 14 to LD 8.

13. Franklin County: LD 8/LD 16, city limits of Pasco:

1

2

3

16

17

18

19

20

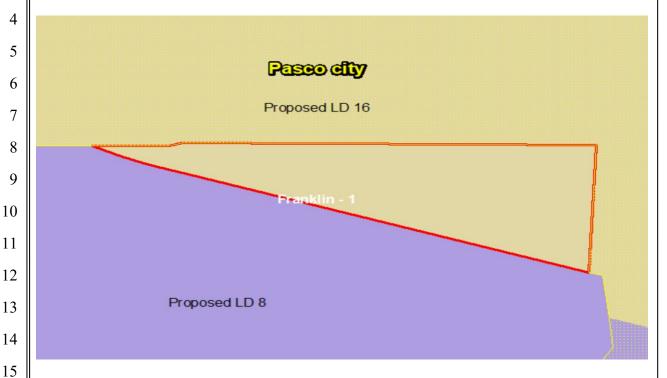
21

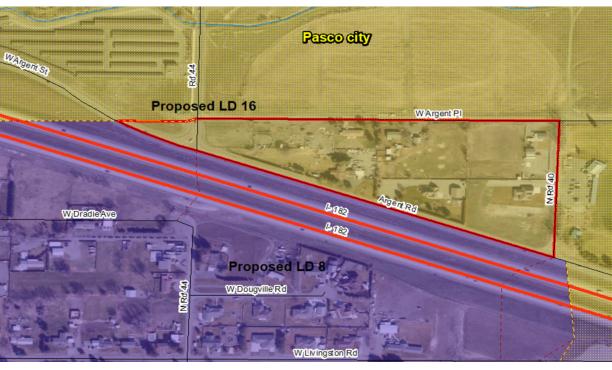
22

23

24

25





A possible remedy is to move blocks 530210206051057 and 530210206051059 (total population 17) from LD 16 to LD 8.

14. King County: LD 5/LD12, city limits of North Bend:

1

2

3

16

17

18

19

20

21

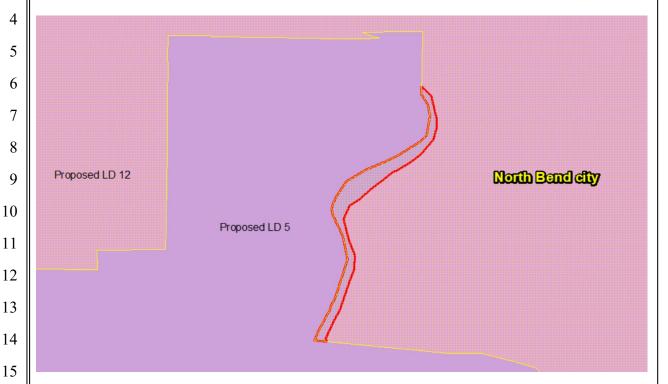
22

23

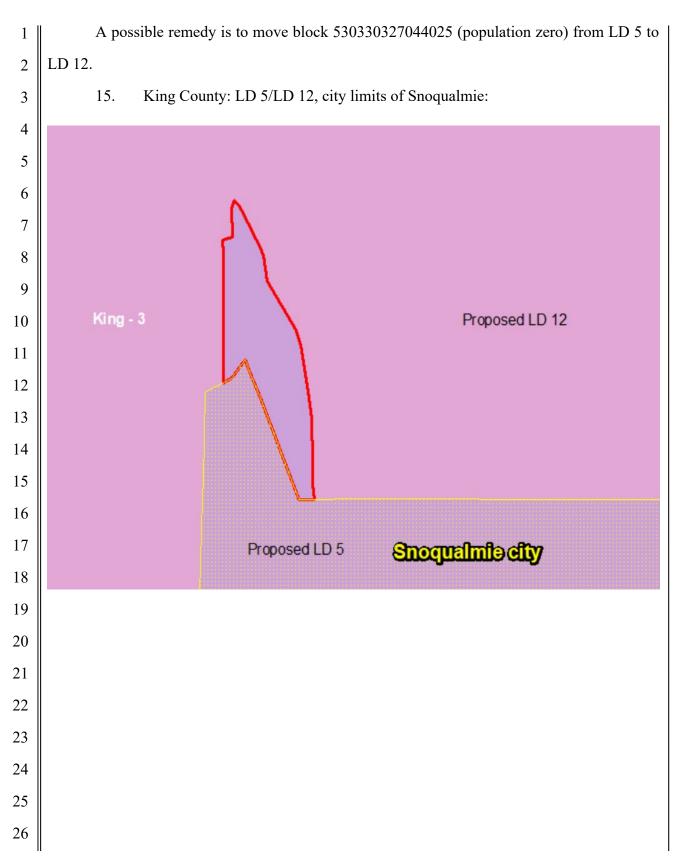
24

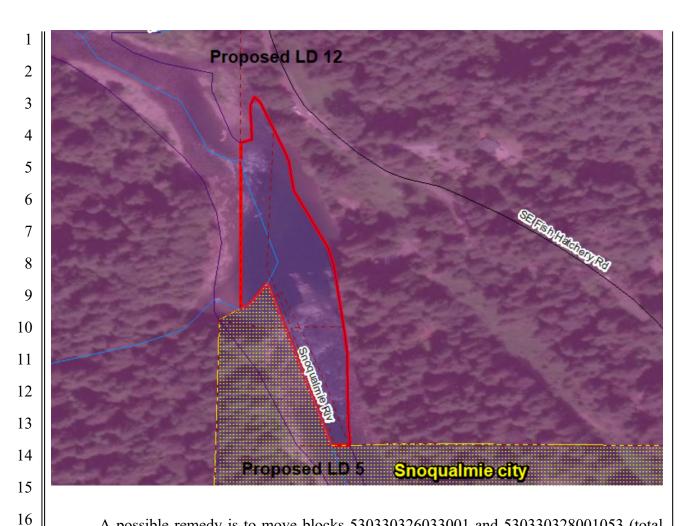
25

26









A possible remedy is to move blocks 530330326033001 and 530330328001053 (total population zero) from LD 5 to LD 12.

16. King County: LD 5/LD 12, city limits of Snoqualmie:

17

18

19

20

21

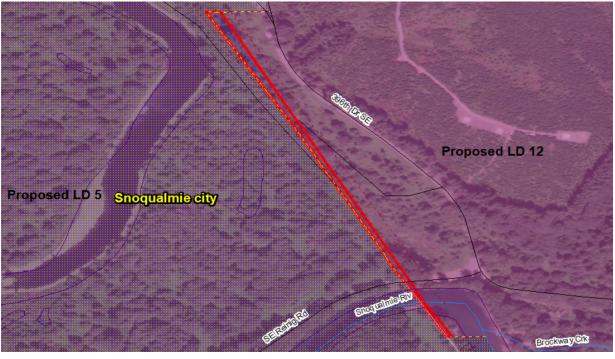
22

23

24

25





A possible remedy is to move blocks 530330327032002 and 530330328001041 (total population zero) from LD 5 to LD 12.

14

15

16

17

18

19

20

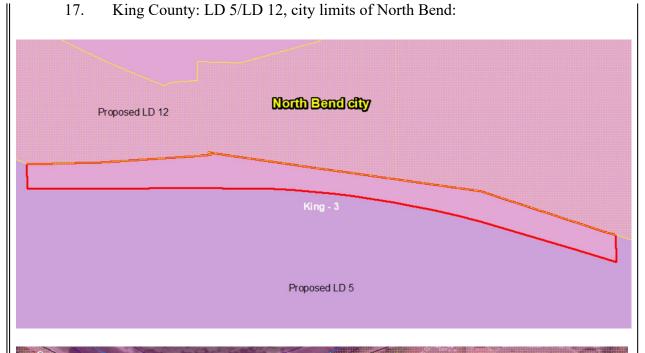
21

22

23

24

25

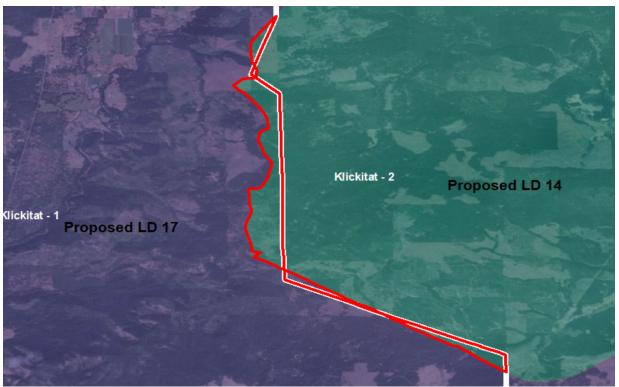




A possible remedy is to move block 530330327041013 (population zero) from LD 12 to LD 5.

18. Klickitat County: five zero-population polygons created by the interweaving of the proposed LD 14/LD 17 boundary with the boundary between Klickitat County Commissioner Districts 1 and 2:





1

2

3

15

16

17

18

19

20

21

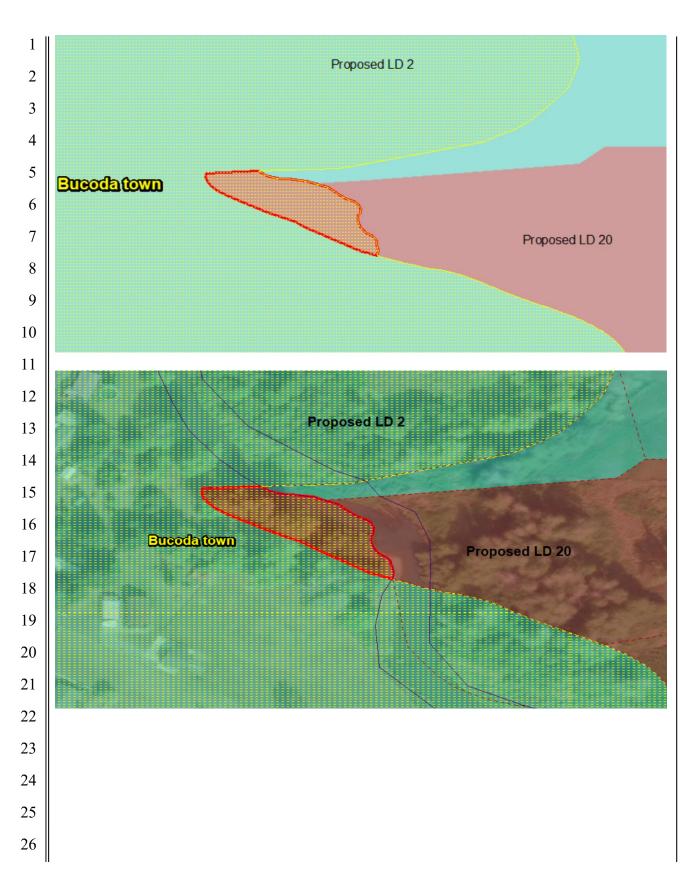
22

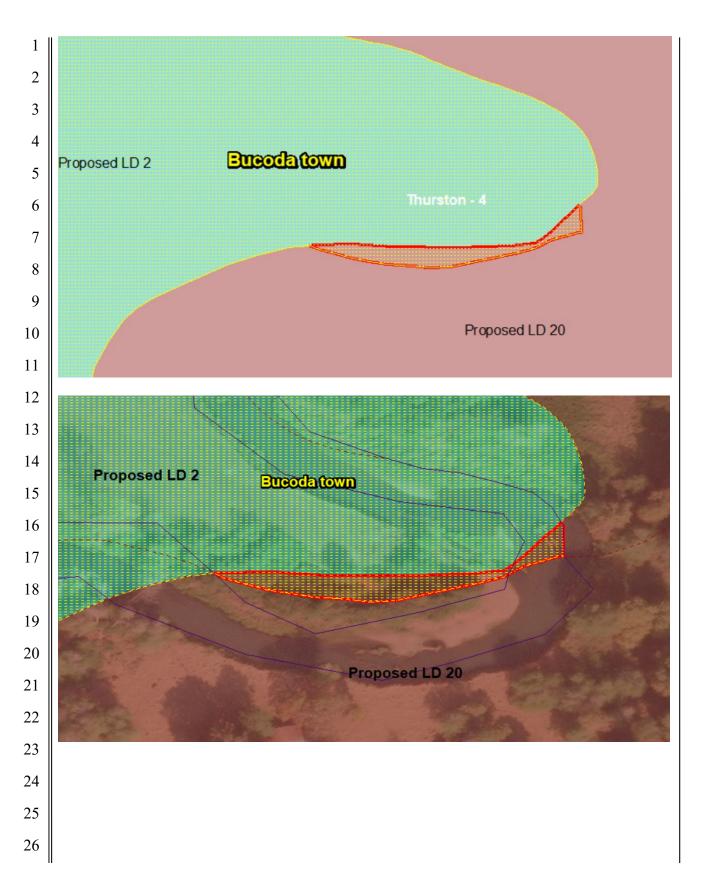
23


24

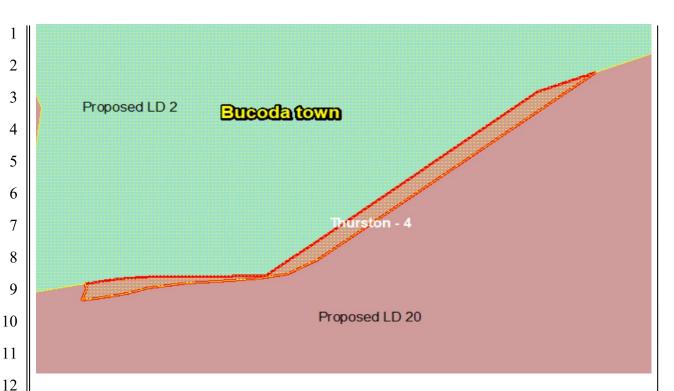
25

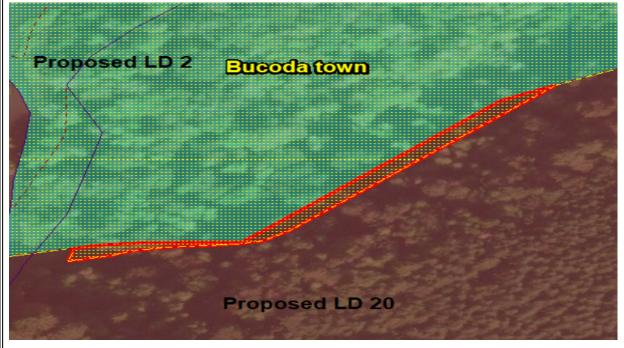
I have not identified a good solution for this. Plaintiffs' proposed line is the federally 1 recognized boundary of the Yakama Nation reservation. 2 19. Thurston County: LD 2/LD 20, town limits of Bucoda (five zero-population 3 polygons): 4 5 6 Proposed LD 20 7 8 9 Thurston. 10 11 12 Proposed LD 2 **Eucoda town** 13 14 15 16 17 18 19 Proposed LD 20 20 21 22 23 24 Proposed LD 2 **Bucoda town** 25 26











A possible remedy is to move block 530670126201015 (population zero) from LD 2 to LD 20; move blocks 530670126205018, 530670126205032, 530670126205071, 530670126205028, 530670126205038 (total population zero) from LD 20 to LD 2.

13

14

15

16

17

18

19

20

21

22

23

24

25

20. Thurston County: LD 2/LD 20, town limits of Bucoda (enumerated population 8, 1 but from aerial photos it looks like the population is really located in an adjacent block): 2 3 4 Proposed LD 2 **Eucodatown** 5 6 7 8 9 10 Proposed LD 20 11 12 13 14 15 ERRIDSI 16 17 18 Proposed LD 2 **Bucoda town** 19 20 21 22 23 Proposed LD 20 24 25 26

A possible remedy is to move block 530670126205057 (population supposedly 8) from 1 LD 20 to LD 2. 2 21. Yakima County: LD 14/LD 15, city limits of Yakima: 3 4 5 6 7 8 Proposed LD 15 9 10 **Yakima city** Proposed LD 14 11 12 13 14 15 16 17 18 19 20 Proposed LD 15 21 22 Proposed LD 14 23 24 25

A possible remedy is to move block 530770016022016 (population zero) from LD 15 to LD 14.

22. Yakima County: LD 14/LD 15, city limits of Yakima:

1

2

3

16

17

18

19

20

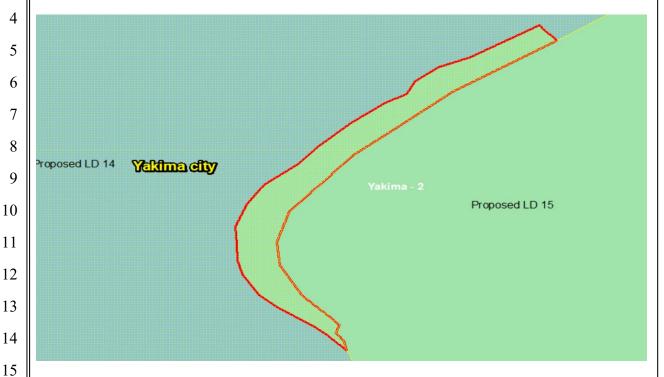
21

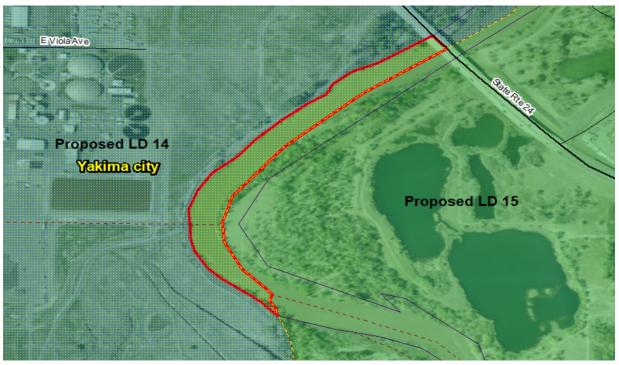
22

23

24

25

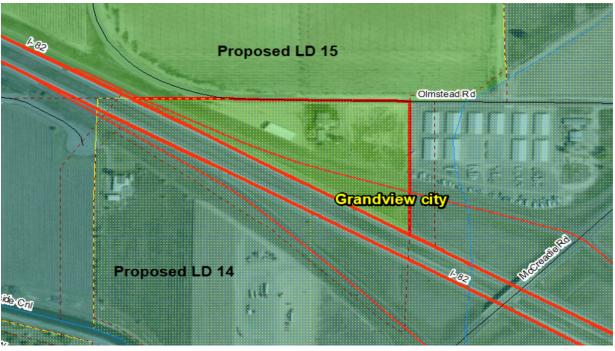




A possible remedy is to move blocks 530770017021015 and 530770017021018 (total population zero) from LD 15 to LD 14.

23. Yakima County: LD 14/LD 15, city limits of Grandview as modified by Ordinance 2022-12, effective 8/29/2022:





1

2

3

4

16

17

18

19

20

21

22


23

24

25

A possible remedy is to move the portion of block 530770018013012 currently lying within the city limits of Grandview from LD 15 to LD 14 (the annexation survey recorded two people in one dwelling in the area to be moved, and there is one voter registered there).

24. Yakima County: LD 14/LD 15, city limits of Grandview as modified by Ordinance 2021-13, effective 10/4/2021:



1

2

3



A possible remedy is to move the portion of block 530770018012077 currently lying within the city limits of Grandview from LD 15 to LD 14. The annexation survey recorded no population in the annexed area.

25. Yakima County: LD 14/LD 15, city limits of Sunnyside as modified by Ordinance 2020-06A, effective 8/10/2020:

12

13

14

15

16

17

18

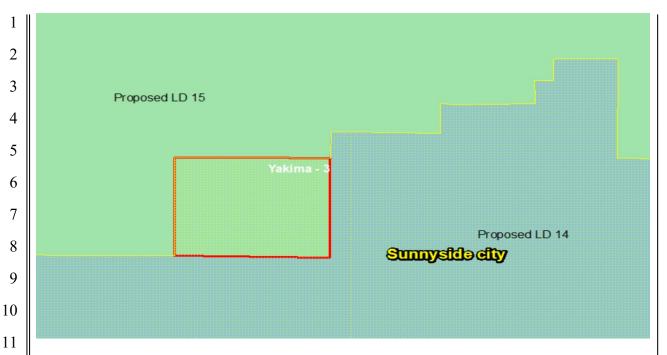
19

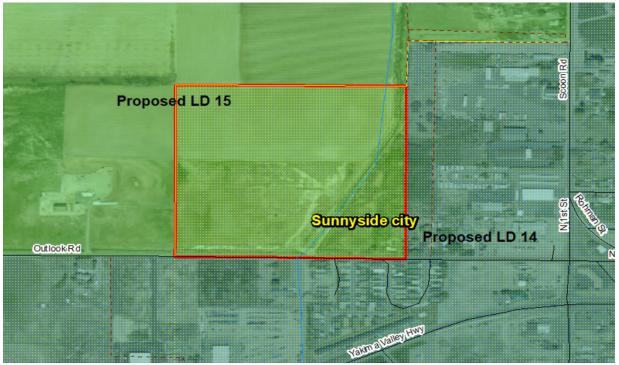
20

21

22

23





A possible remedy is to move the portions of blocks 530770020042004 and 530770020042005 currently lying within the city limits of Sunnyside from LD 15 to LD 14. The annexation survey recorded two people in one dwelling in the area to be moved.

12

13

14

15

16

17

18

19

20

21

22

23

24

25

Yakima County: LD 14/LD 15, city limits of Sunnyside as modified by 26. 1 Ordinance 2021-06, effective 6/21/2021: 2 3 4 5 6 7 8 Proposed LD 15 **Sumyside city** 9 10 Proposed LD 14 11 12 13 14 15 16 Allen Rd EAllen Rd 17 18 19 Picard PI 20 Proposed LD 15 21 Proposed LD 14 22 23 1-82 1-82 24 25 26

A possible remedy is to move the portion of block 530770018011075 currently lying within the city limits of Sunnyside from LD 15 to LD 14. The annexation survey recorded two people in one dwelling in the area to be moved, and there are two voters registered there. I declare under penalty of perjury under the laws of the State of Washington and the United States that the foregoing is true and correct. SIGNED this 23rd day of February 2024, at Olympia, Washington. VoteWA Support Lead

DECLARATION OF SERVICE 1 I hereby declare that on this day I caused the foregoing document to be electronically 2 filed with the Clerk of the Court using the Court's CM/ECF System which will serve a copy of 3 this document upon all counsel of record. 4 5 DATED this 23rd day of February 2024, at Olympia, Washington. 6 s/Leena Vanderwood 7 Leena Vanderwood Paralegal 1125 Washington Street SE 8 PO Box 40100 9 Olympia, WA 98504-0100 $(360)^{1}753-6200$ 10 Leena.Vanderwood@atg.wa.gov 11 12 13 14 15 16 17 18 19 20 21 22 23 24 25 26