#### IN THE SUPREME COURT OF OHIO

LEAGUE OF WOMEN VOTERS OF OHIO, et al.,

ν.

Relators,

Case No. 2021-1193

OHIO REDISTRICTING COMMISSION, et al.,

Respondents.

BRIA BENNETT, et al.,

Relators,

Case No. 2021-1198

v.

OHIO REDISTRICTING COMMISSION, et al.,

Respondents.

THE OHIO ORGANIZING COLLABORATIVE, et al.,

 $\nu$ .

Relators,

Case No. 2021-1210

OHIO REDISTRICTING COMMISSION, et al.,

Respondents.

#### DOCUMENTS PRODUCED IN DISCOVERY - APPENDIX OF

#### **EXHIBITS Volume 11 of 13**

(counsel listing on next page)

Freda J. Levenson (0045916) ACLU of Ohio Foundation, Inc. 4506 Chester Avenue Cleveland, Ohio 44103 Tel: 614-586-1972 x 125 flevenson@acluohio.org

David J. Carey (0088787)
ACLU of Ohio Foundation, Inc.
1108 City Park Avenue, Suite 203
Columbus, OH 43206
(614) 586-1972 x2004
dcarey@acluohio.org

Alora Thomas (PHV 22010-2021) Kelsey Miller\* Julie A. Ebenstein (PHV 25423-2021) American Civil Liberties Union 125 Broad Street New York, NY 10004 (212) 519-7866 athomas@aclu.org jebenstein@aclu.org

Robert D. Fram (PHV 25414-2021)
Donald Brown\*\* (PHV 25480-2021)
Joshua González (PHV 25424-2021)
Juliana Goldrosen (PHV 25193-2021)
David Denuyl (PHV 25452-2021)
COVINGTON & BURLING LLP
Salesforce Tower
415 Mission Street, Suite 5400
San Francisco, CA 94105-2533
(415) 591 6000
rfram@cov.com

DAVE YOST
OHIO ATTORNEY GENERAL
Michael J. Hendershot (0081842)
Michael A. Walton (0092201)
Bridget C. Coontz (0072919)
Julie M. Pfeiffer (0069762)
30 E. Broad Street Columbus, OH 43215
Tel: (614) 466-2872
Fax: (614) 728-7592
Michael.Hendershot@OhioAttorneyGeneral.g
ov Michael.Walton@OhioAGO.gov
bridget.coontz@ohioago.gov
julie.pfeiffer@ohioago.gov

Counsel for Respondents Governor Mike DeWine, Secretary of State Frank LaRose, and Auditor Keith Faber

W. Stuart Dornette (0002955)
Beth A. Bryan (0082076)
Philip D. Williamson (0097174)
TAFT STETTINIUS & HOLLISTER LLP
425 Walnut St., Suite 1800
Cincinnati, Ohio 45202-3957
T: (513) 381-2838
dornette@taftlaw.com
bryan@taftlaw.com
pwilliamson@taftlaw.com

Phillip J. Strach (PHV 25444-2021)
Thomas A. Farr (PHV 25461-2021)
John E. Branch, III (PHV 25460-2021) Alyssa
M. Riggins (PHV 25441-2021) NELSON
MULLINS RILEY & SCARBOROUGH LLP 4140
Parklake Ave., Suite 200
Raleigh, North Carolina 27612
phil.strach@nelsonmullins.com
tom.farr@nelsonmullins.com
john.branch@nelsonmullins.com
alyssa.riggins@nelsonmullins.com
T: (919) 329-3812

Counsel for Respondents Senate President Matt Huffman and House Speaker Robert Cupp James Smith\*
Megan C. Keenan (PHV 25410-2021)
L. Brady Bender (PHV 25192-2021)
Alexander Thomson (PHV 25462-2021)
COVINGTON & BURLING LLP
One CityCenter
850 Tenth Street, NW
Washington, DC 20001-4956
(202) 662-6000
mkeenan@cov.com

Anupam Sharma (PHV 25418-2021) James Hovard (PHV 25420-2021) Yale Fu (PHV 25419-2021) COVINGTON & BURLING LLP 3000 El Camino Real 5 Palo Alto Square, 10th Floor Palo Alto, CA 94306-2112 (650) 632-4700 asharma@cov.com

Madison Arent\*
COVINGTON & BURLING LLP
The New York Times Building
620 Eighth Avenue
New York, NY 10018-1405
(212) 841 1000
marent@cov.com

Counsel for Relators
League of Women Voters et al.
\*Pro Hac Vice Motion Forthcoming
\*\*Pro Hac Vice Motion Pending

Abha Khanna (PHV 2189-2021)
Ben Stafford (PHV 25433-2021) ELIAS
LAW GROUP
1700 Seventh Ave, Suite 2100
Seattle, WA 98101
akhanna@elias.law
bstafford@elias.law
T: (206) 656-0176
F: (206) 656-0180

John Gilligan (Ohio Bar No. 0024542)
Diane Menashe (Ohio Bar No. 0070305)
ICE MILLER LLP
250 West Street, Suite 700
Columbus, Ohio 43215
John.Gilligan@icemiller.com
Diane.Menashe@icemiller.com

Counsel for Respondents Senator Vernon Sykes and House Minority Leader Emilia Sykes

Erik J. Clark (Ohio Bar No. 0078732)
Ashley Merino (Ohio Bar No. 0096853)
ORGAN LAW LLP
1330 Dublin Road
Columbus, Ohio 43215
T: (614) 481-0900
F: (614) 481-0904
ejclark@organlegal.com
amerino@organlegal.com

Counsel for Respondent
Ohio Redistricting Commission

Aria C. Branch (PHV 25435-2021)
Jyoti Jasrasaria (PHV 25401-2021)
Spencer W. Klein (PHV 25432-2021)
ELIAS LAW GROUP
10 G St NE, Suite 600
Washington, DC 20002
abranch@elias.law
jjasrasaria@elias.law
sklein@elias.law
T: (202) 968-4490
F: (202) 968-4498

Donald J. McTigue\* (Ohio Bar No. 0022849)
\*Counsel of Record
Derek S. Clinger (Ohio Bar No. 0092075)
McTigue & Colombo LLC
545 East Town Street
Columbus, OH 43215
dmctigue@electionlawgroup.com
dclinger@electionlawgroup.com
T: (614) 263-7000
F: (614) 368-6961

Counsel for Relators Bria Bennett, et al.

Peter M. Ellis (0070264)

Counsel of Record

M. Patrick Yingling (PHV 10145-2021)

REED SMITH LLP

10 South Wacker Drive, 40th Floor

Chicago, IL 60606

Tel: (312) 207-1000

Fax: (312) 207-6400

pellis@reedsmith.com

mpyingling@reedsmith.com

Brad A. Funari (PHV 3139-2021) Danielle L. Stewart (0084086) Reed Smith LLP 225 Fifth Avenue Pittsburgh, PA 15222

Tel: 412-288-4583 Fax: 412-288-3063 bfunari@reedsmith.com dstewart@reedsmith.com

Brian A. Sutherland (PHV 25406-2021)

REED SMITH LLP 101 Second Street, Suite 1800 San Francisco, CA 94105

Tel: (415) 543-8700 Fax: (415) 391-8269

bsutherland@reedsmith.com

Ben R. Fliegel (PHV 25411-2021)

REED SMITH LLP

355 South Grand Avenue, Suite 2900

Los Angeles, CA 90071 Tel: (213) 457-8000 Fax: (213) 457-8080

bfliegel@reedsmith.com

Alicia L. Bannon (PHV 25409-2021)

Yurij Rudensky (PHV 25422-2021)

Michael Li (PHV 25430-2021)\*

Ethan Herenstein (PHV 25429-2021)

BRENNAN CENTER FOR JUSTICE

AT NYU SCHOOL OF LAW

120 Broadway, Suite 1750

New York, NY 10271

Tel: (646) 292-8310

Fax: (212) 463-7308 alicia.bannon@nyu.edu

Counsel for Relators
Ohio Organizing Collaborative et al.
\*Pro Hac Vice Motion Forthcoming

# DOCUMENTS PRODUCED IN DISCOVERY – APPENDIX OF EXHIBITS

#### Volume 11 of 13

## **Index of Documents**

ITEM	FILE NAME	BATES RANGE
387	SOS 001095	SOS_001095-160
388	SOS 001161	SOS_001161-162
389	SOS 001163	SOS_001163-169
390	SOS_001170	SOS_001170-171
391	SOS 001172	SOS_001172
392	SOS_001173	SOS_001173
393	SOS_001174	SOS_001174-178
394	SOS_001179	SOS_001179
395	SOS_001180	SOS_001180
396	SOS_001181	SOS_001181-182
397	SOS_001183	SOS_001183-184
398	SOS_001185	SOS_001185-186
399	SOS_001187	SOS_001187-188
400	SOS_001189	SOS_001189
401	SOS_001190	SOS_001190
402	SOS_001191	SOS_001191-256
403	SOS_001257	SOS_001257
404	SOS_001258	SOS_001258
405	SOS_001259	SOS_001259-260
406	SOS_001261	SOS_001261
407	SOS_001262	SOS_001262-325
408	SOS_001326	SOS_001326-351
409	SOS_001352	SOS_001352
410	SOS_001353	SOS_001353
411	SOS_001354	SOS_001354
412	SOS_001355	SOS_001355-359
413	SOS_001360	SOS_001360-364
414	SOS_001365	SOS_001365
415	SOS_001366	SOS_001366
416	SOS_001380	SOS_001380
417	SOS_001381	SOS_001381
418	SOS_001382	SOS_001382
419	SOS_001394	SOS_001394
420	SOS_001396	SOS_001396-397
421	SOS_001399	SOS_001399
422	SOS_001415	SOS_001415

423	SOS_001416	SOS_001416-417
424	SOS_001418	SOS_001418-419
425	SOS_001420	SOS_001420-421
426	SOS_001422	SOS_001422-423
427	SOS 001424	SOS 001424

# AN OHIO APPORTIONMENT PLAN FOR 2012-2022

Submitted by
Ray DiRossi & Heather Mann
Joint Secretaries to the
Ohio Apportionment Board

As Amended on September 28, 2011

As Amended and Engrossed on September 30, 2011

#### **Table of Contents**

- I. Ohio House Districts Map (As Adopted)
- II. Ohio Senate Districts Map (As Adopted)
- III. House District Legal Definitions (As Adopted)
- IV. Senate District Legal Definitions (As Adopted)
- V. Statistical Information Ohio House Districts (As Adopted)
- VI. Statistical Information Ohio Senate Districts (As Adopted)
- VII. User Notes on Plan Geography

#### Map of Ohio House Districts (As Adopted)



#### 11 21 23 Williams OH Ottawa OH Sandusky OH Wood OH Henry OH Trumbull OH 02 Defiance OH 32 13 26 Huron OH Medina OH 18 Paulding OH 01 28 Mahoning OH Putnam OH Hancock OH 22 29 Wayne OH Van Wert OH Stark OH Richland OH Hardin OH Auglitze OH Holmes OH Marion OH Mercer OH Morrow OH Tuscarawas OH Logan OH 31 Union OH Coshocton OH Delaware OH 19 Darke OH Champaign OH **Micking OH** 20 Miami OH Clark OH 115 Preble OH 05 Fairfield OH Greene OH Pickaway OH Perry OH Morgan OH 07 Washington/OH Butler OH 04 Highland OH 14 Adams OH

### **Map of Ohio Senate Districts (As Adopted)**

#### HOUSE DISTRICT LEGAL DEFINITIONS

#### **HOUSE DISTRICT 1**

WAYNE COUNTY

**HOUSE DISTRICT 2** 

RICHLAND COUNTY

**HOUSE DISTRICT 3** 

**WOOD COUNTY** 

**HOUSE DISTRICT 4** 

ALLEN COUNTY

**HOUSE DISTRICT 5** 

**COLUMBIANA COUNTY** 

#### **HOUSE DISTRICT 6**

#### CUYAHOGA COUNTY (part)

Bentleyville Village

Brecksville City

**Broadview Heights City** 

Chagrin Falls Township

Chagrin Falls Village

Gates Mills Village

Glenwillow Village

Highland Heights City

Hunting Valley Village

Independence City

Lyndhurst City

Mayfield Village

Moreland Hills Village

Oakwood Village

Seven Hills City

Solon City

Valley View Village

Walton Hills Village

#### **HOUSE DISTRICT 7**

#### CUYAHOGA COUNTY (part)

Berea City

North Royalton City

Olmsted Falls City

Olmsted Township

Strongsville City

#### **HOUSE DISTRICT 8**

#### CUYAHOGA COUNTY (part)

**Beachwood City** 

Cleveland City (part)

Ward 10 (part)

Precincts H, P, Q, R, S, T

East Cleveland City

**Euclid City** 

Richmond Heights City

South Euclid City

Woodmere Village

#### **HOUSE DISTRICT 9**

#### CUYAHOGA COUNTY (part)

Cleveland City (part)

Ward 2 (part)

Precincts G, H, I, J, K, L, M, N, O, P, Q, R, S

Ward 4

Cleveland Heights City

Shaker Heights City

University Heights City

#### **HOUSE DISTRICT 10**

#### CUYAHOGA COUNTY (part)

Bratenahl Village

Cleveland City (part)

Ward 3, 8, 9, 11, 14

Ward 10 (part)

Precincts A, B, C, D, E, F, G, I, J, K, L, M, N, O

#### **HOUSE DISTRICT 11**

```
CUYAHOGA COUNTY (part)
Cleveland City (part)
Ward 5, 6, 7, 12,
Ward 2 (part)
Precincts A, B, C, D, E, F
Garfield Heights City
Newburgh Heights Village
```

#### **HOUSE DISTRICT 12**

```
CUYAHOGA COUNTY (part)
Bedford City
Bedford Heights City
Cleveland City (part)
Ward 1
Highland Hills Village
Maple Heights City
Mayfield Heights City
North Randall Village
Orange Village
Pepper Pike City
Warrensville Heights City
```

#### **HOUSE DISTRICT 13**

```
CUYAHOGA COUNTY (part)
Cleveland (part)
Wards 16, 17
Ward 15 (part)
Precincts D, E, F, G, H, I, J, K, L, M, N, O, P, Q
Lakewood City
Linndale Village
```

#### **HOUSE DISTRICT 14**

```
CUYAHOGA COUNTY (part)
Brooklyn City
Brook Park City
Cleveland City (part)
Wards 18, 19
Middleburg Heights City
Parma Heights City
```

#### **HOUSE DISTRICT 15**

```
CUYAHOGA COUNTY (part)
      Brooklyn Heights Village
      Cleveland City
             Ward 13
             Ward 15 (part)
                    Precincts A, B, C
      Cuyahoga Heights Village
      Parma City
HOUSE DISTRICT 16
CUYAHOGA COUNTY (part)
      Bay Village City
      Fairview Park City
      North Olmsted City
      Rocky River City
      Westlake City
HOUSE DISTRICT 17
FRANKLIN COUNTY (part)
      Columbus City (part)
             Wards 10, 11, 29, 32, 36, 37, 49, 57, 58
             Ward 31 (part)
                    Precincts B, C, D, E
             Ward 50 (part)
                    Precinct C (part)
                           Noncontiguous portion adjoining Hamilton Township Precinct A
             Ward 79 (part)
                    Precinct D
                           All portions except the noncontiguous portions adjoining
                           Columbus City Precinct 79-C
      Franklin Township (part)
```

Precincts A, B, C, E, F

Precinct D (part)

All portions except the noncontiguous portion adjoining Columbus City

Precinct 37-E

Hamilton Township (part)

Precinct A (part)

Two noncontiguous portions circumscribed by Columbus City Precinct

49-H

Precinct B (part)

Two noncontiguous portions circumscribed by Columbus City Precinct Noncontiguous portion adjoining to Grove City Precinct 3-G Marblecliff Village Valleyview Village HOUSE DISTRICT 18 FRANKLIN COUNTY (part) **Bexley City** Clinton Township (part) Precinct C (part) All portions except four portions circumscribed by Columbus City Precinct 15-A and two portions adjoining Upper Arlington City Precinct 3-C Columbus City (part) Wards 1, 2, 8, 9, 12, 14, 16, 33, 38, 39, 40, 41, 55 Ward 31 (part) Precinct A Grandview Heights City **HOUSE DISTRICT 19** FRANKLIN COUNTY (part) Blendon Township (part) Precincts A, B, D, E, F Precinct C (part) Noncontiguous portions adjoining Minerva Park Village Noncontiguous portions adjoining Columbus City Precinct 66-F Columbus (part) Ward 73, 82 Ward 81 (part) Precincts B, C Gahanna City Jefferson Township (part) Precinct A (part) All noncontiguous portions circumscribed by Gahanna City Mifflin Township (part) Precinct A (part) Noncontiguous portion adjoining Columbus City Precinct 26-B Minerva Park Village New Albany City Plain Township Sharon Township (part) Precinct A (part)

Portions adjoining Westerville City Precinct 4-A

Westerville City

#### **HOUSE DISTRICT 20**

```
FRANKLIN COUNTY (part)
```

Canal Winchester City

Columbus City (part)

Ward 46, 86

Ward 45 (part)

Precincts E, G, I, J, L

**Groveport City** 

Hamilton Township (part)

Precinct C

Precinct A (part)

All portions except the two noncontiguous portions circumscribed by

Columbus City Ward 49-H

Precinct B (part)

All portions except the two noncontiguous portions circumscribed by

Columbus City Precinct 49-E and noncontiguous portion adjacent to

Grove City Precinct 3-G

Jefferson Township (part)

Precincts B, C, D, E, F, G

Precinct A (part)

Portion not circumscribed by Gahanna City

Lithopolis Village

Lockbourne Village

Madison Township (part)

Precincts A, B, E

Precinct C (part)

Noncontiguous portion adjoining Obetz Village

Obetz Village

Pickerington City

Reynoldsburg City

Truro Township (part)

Precinct A (part)

All portions except the noncontiguous portion circumscribed by Columbus

City Ward 84

Whitehall City

#### **HOUSE DISTRICT 21**

FRANKLIN COUNTY (part)

Worthington City

**Dublin City** 

Columbus City (part)

Wards 60, 64, 65, 69, 72, 74

Norwich Township (part)

Precinct C (part)

Noncontiguous portion circumscribed by Columbus City Precinct 69-D

Perry Township (part)

Precinct A, B, D

Precinct C (part)

Noncontiguous portion adjoining Columbus City Precinct 60-F

Noncontiguous portion adjoining Columbus City Precinct 64-A

Noncontiguous portions circumscribed by or adjoining Columbus City

Precinct 60-G

Riverlea Village

Sharon Township (part)

Precinct A (part)

Noncontiguous portion adjoining Perry Township Precinct D

Westernmost noncontiguous portion adjoining the Franklin-Delaware

County border

Noncontiguous portion adjoining Sharon Township Precinct B

Precinct B (part)

Noncontiguous portions circumscribed by Worthington City Precinct 1-C

Noncontiguous portion adjoining Columbus City Precinct 72-D

Northernmost noncontiguous portion

Washington Township (part)

Precinct A (part)

All noncontiguous pieces circumscribed by or adjoining Dublin City

All noncontiguous pieces circumscribed by Columbus City Precinct 69-I

#### **HOUSE DISTRICT 22**

FRANKLIN COUNTY (part)

Blendon Township (part)

Precinct C (part)

Noncontiguous portion circumscribed by Columbus City Ward 66

Noncontiguous portion adjoining Columbus City Precinct 52-F

Clinton Township (part)

Precinct A (part)

All portions except noncontiguous portion adjoining Clinton Township

Precinct B

Precinct C (part)

#### FINAL OHIO APPORTIONMENT PLAN As Amended, Adopted And Engrossed on September 30, 2011

```
Four portions circumscribed by Columbus City Precinct 15-A
                     Two portions adjoining Upper Arlington City Precinct 3-C
       Columbus City
              Wards 15, 19, 20, 30, 42, 43, 52, 53, 61, 66, 70, 71, 80
              Ward 22 (part)
                     Precinct D, E, F
              Ward 59 (part)
                     Precinct A, B, D, E
                     Precinct C (part)
                            All portions contiguous to Columbus City Precinct 70-D
       Perry Township (part)
              Precinct C (part)
                     Two portions circumscribed by Columbus City Precinct 59-C
       Sharon Township (part)
              Precinct A (part)
                     Portions either circumscribed by or adjoining the border of Columbus City
                     Ward 71 except the portion adjoining Sharon Township Precinct B
                     Portions circumscribed by Columbus City Ward 61
HOUSE DISTRICT 23
FRANKLIN COUNTY (part)
       Columbus City (part)
              Wards 67, 75, 76, 78, 87
              Ward 79 (part)
                     Precincts A, B, C
                            Precinct D (part)
                                   Noncontiguous portions adjoining Columbus City Precinct
                                   79-C
                                   Noncontiguous portions circumscribed by Grove City
                                   Precinct 4-B
       Franklin Township (part)
              Precinct D (part)
                     Noncontiguous portion adjoining Columbus City Precinct 37-E
       Grove City
       Hilliard City (part)
              Ward 4 (part)
                     Precincts C, D
       Jackson Township
       Norwich Township (part)
              Precinct A (part)
                     Noncontiguous portions adjoining or circumscribed by Columbus City
                     Ward 75
       Prairie Township (part)
              Precincts D, F, G, H, I, J
```

Precinct B (part)

Noncontiguous portion circumscribed by Columbus City Precinct 79-C

Precinct C (part)

All portions except noncontiguous portion adjoining Brown Township

Precinct A

Precinct K (part)

Noncontiguous portion adjoining Columbus City Precinct 67-B

Urbancrest

#### **HOUSE DISTRICT 24**

#### FRANKLIN COUNTY (part)

Brown Township

Columbus City (part)

Ward 21, 63, 77

Ward 22 (part)

Precincts A, B, C, G

Franklin Township (part)

Precinct C (part)

Two noncontiguous portions circumscribed by Columbus City Precinct

77-A

Harrisburg Village

Hilliard City (part)

Wards 1, 2, 3

Ward 4 (part)

Precincts A, B, E, F, G

Norwich Township (part)

Precincts B, D

Precinct A (part)

All portions except noncontiguous portions adjoining or circumscribed by Columbus City Ward 75

Precinct C (part)

All portions except the noncontiguous portion circumscribed by Columbus City Ward 69

Perry Township (part)

Precinct C (part)

Two noncontiguous portions adjoining Upper Arlington City Precinct 6-F Noncontiguous portion circumscribed by Columbus City Precinct 63-G Northernmost noncontiguous portion adjoining Columbus City Precinct 59-C

Westernmost noncontiguous portion adjoining Columbus City Precinct 60-D

Noncontiguous portion adjoining Columbus City Precinct 77-C

Pleasant Township

Prairie Township (part)

Precinct A, E, L, M

Precinct B (part)

All portions except the noncontiguous portion circumscribed by Columbus City Precinct 79-C

Precinct C (part)

Portion adjoining Brown Township Precinct A

Precinct K (part)

All portions except the noncontiguous portion adjoining Columbus City Precinct 67-B

Sharon Township (part)

Precinct B (part)

Noncontiguous portion adjoining Columbus City Precinct 59-C

Upper Arlington City

Washington Township (part)

Precinct A (part)

Two noncontiguous portions adjoining Brown Township Precinct B

Noncontiguous portion adjoining Hilliard City Precinct 2-E

Noncontiguous portion adjoining Columbus City Precinct 69-J

#### **HOUSE DISTRICT 25**

#### FRANKLIN COUNTY (part)

Blendon Township (part)

Precinct C (part)

Three noncontiguous portions circumscribed or adjoining Columbus City

Ward 62

Three noncontiguous portions on the shared border of Columbus City

Precinct 81-D and Columbus City Precinct 56-A

Noncontiguous portion adjoining Columbus City Precinct 54-F

Clinton Township (part)

Precinct B

Precinct A (part)

Noncontiguous portion adjoining Clinton Township Precinct B

Columbus City (part)

Wards 6, 7, 13, 17, 18, 23, 24, 25, 26, 27, 54, 56, 62, 83

Ward 81 (part)

Precincts A, D, E

Mifflin Township (part)

Precinct B

Precinct A

All portions except noncontiguous portion adjoining Gahanna City

Sharon Township (part)

Precinct A (part)

Portion circumscribed by Columbus City Ward 54

#### **HOUSE DISTRICT 26**

```
FRANKLIN COUNTY (part)
       Brice Village
       Columbus City (part)
              Wards 3, 4, 5, 28, 34, 35, 44, 47, 48, 51, 68, 84, 85
              Ward 45 (part)
                     Precincts A, B, C, D, F, H, K
              Ward 50 (part)
                     Precincts A, B, D
                     Precinct C (part)
                            Noncontiguous portion adjoining Columbus City Precinct 50-D
       Madison Township (part)
              Precincts D, G, F, H
              Precincts C
                     All portions except noncontiguous portion adjoining Obetz Village
       Truro Township (part)
              Precinct B
              Precinct A (part)
                     Noncontiguous portion circumscribed by Columbus City Ward 84
```

#### **HOUSE DISTRICT 27**

#### HAMILTON COUNTY (part)

Anderson Township

Cincinnati City (part)

Wards 1, 5

Columbia Township (part)

Precincts G, H

Fairfax Village

**Loveland City** 

Mariemont Village

Milford City

Newtown Village

Symmes Township

Terrace Park Village

The Village of Indian Hill City

#### **HOUSE DISTRICT 28**

```
HAMILTON COUNTY (part)
       Blue Ash City
       Deer Park City
       Evandale Village
       Fairfield City
       Forest Park City
       Glendale Village
       Greenhills Village
       Madeira City
       Montgomery City
       Reading City
       Sharonville City
       Springdale City
       Springfield Township (part)
              Precincts Aa, D, T
       Sycamore Township (part)
              Precincts B, C, D, E, F, G, H, I, J, K, L, M, N, O, P
```

#### **HOUSE DISTRICT 29**

```
HAMILTON COUNTY (part)
Addyston Village
Cincinnati City (part)
Wards 19, 20
Cleves Village
Colerain Township
Crosby Township
Harrison City
Harrison Township
Miami Township
North Bend Village
Whitewater Township
```

#### **HOUSE DISTRICT 30**

```
HAMILTON COUNTY (part)
Cheviot City
Delhi Township
Green Township
Cincinnati (part)
Ward 25 (part)
Precincts C, D, E, F, H, I, K, L, M, N, O
```

#### **HOUSE DISTRICT 31**

#### HAMILTON COUNTY (part)

Amberly Village

Cincinnati City (part)

Wards 2, 3, 4, 9, 11, 12, 15

Columbia Township (part)

Precincts A, B, C, D, E, F, L

Norwood City

Silverton Village

St. Bernard Village

#### **HOUSE DISTRICT 32**

#### HAMILTON COUNTY (part)

Cincinnati City (part)

Wards 6, 8, 10, 16, 17, 18, 21, 22, 23, 26

Ward 25 (part)

Precincts A, B, G, J

Mt. Healthy City

North College Hill City

Springfield Township (part)

Precinct K

#### **HOUSE DISTRICT 33**

#### HAMILTON COUNTY (part)

Arlington Heights Village

Cincinnati City (part)

Wards 7, 13, 14, 24,

Elmwood Place Village

Golf Manor Village

Lincoln Heights Village

Lockland Village

Springfield Township (part)

Precincts A, B, C, E, F, G, H, I, J, L, M, N, O, P, Q, R, S, U, V, W, X, Y, Z, Bb

Sycamore Township (part)

Precinct A

Woodlawn Village

**Wyoming City** 

#### FINAL OHIO APPORTIONMENT PLAN As Amended, Adopted And Engrossed on September 30, 2011

#### **HOUSE DISTRICT 34**

```
SUMMIT COUNTY (part)
       Akron City (part)
             Wards 1, 3, 4, 5, 8
             Ward 2 (part)
                     Precincts A, B, E, G, I, J, K, L
       Bath Township (part)
             Precinct H (part)
                     Noncontiguous portion of Bath Township, Precinct H adjoining both
                     Fairlawn Ward 5-A and Fairlawn Ward 6-A
             Precinct K (part)
                     Noncontiguous portion of Bath Township, Precinct K on the shared border
                     of Akron Ward 8-J and Akron Ward 8-O
                     Noncontiguous portions of Bath Township Precinct K adjoining the
                     northern border of Fairlawn Ward 6-A
       Cuyahoga Falls (part)
             Ward 8 (part)
                     Precinct B (part)
                            Noncontiguous portion of Cuyahoga Falls, Ward 8-B
                            circumscribed by Akron Ward 8-T
                            Noncontiguous portions of Cuyahoga Falls Ward 8-B on the
                            shared border of Akron Ward 8-O and Akron Ward 8-T
                            Noncontiguous portion of Cuyahoga Falls Ward 8-B circumscribed
                            by Akron Ward 1-F
HOUSE DISTRICT 35
```

```
SUMMIT COUNTY (part)
       Akron City (part)
              Wards 6, 7, 9, 10
              Ward 2 (part)
                     Precincts C, D, F, H
       Barberton City
       Coventry Township (part)
              Precinct A (part)
                     Noncontiguous portions of Coventry Township Precinct A circumscribed
                     by Akron City Ward 7-N
                     Noncontiguous portion adjoining the southern border of Akron City Ward
                     7-C
              Precinct F (part)
                     Noncontiguous portion of Coventry Township Precinct F adjoining the
                     southern border of Akron City Ward 7-K
              Precinct G (part)
```

Noncontiguous portion of Coventry Township Precinct G surrounded by Akron City Ward 7-N

Precinct H (part)

Noncontiguous portion of Coventry Township Precinct H that shares a border with Barberton City Ward 1-A

Springfield Township (part)

Precinct A (part)

All portions of Springfield Township Precinct A except for the portion that adjoins Springfield Township Precinct L

#### **HOUSE DISTRICT 36**

```
SUMMIT COUNTY (part)
```

Coventry Township (part)

Precincts B, C, D, E, I, J

Precinct F (part)

Noncontiguous portion adjoining Coventry Township Precinct

Precinct G (part)

Noncontiguous portion adjoining Coventry Township Precinct

D

Precinct H (part)

Noncontiguous portion adjoining Coventry Township Precinct I

Precinct A (part)

Noncontiguous portion adjoining Akron City Ward 7-M

Noncontiguous portion adjoining Coventry Township Precinct J

Cuyahoga Falls (part)

Wards 1, 2, 3, 4, 5, 6, 7

Ward 8 (part)

Precinct B (part)

Noncontiguous portion adjoining Cuyahoga Falls City Ward 3

Green City

Lakemore Village

Mogadore Village

Springfield Township (part)

Precincts B, C, D, E, F, G, H, I, J, K, L, M, N

Precinct A (part)

Noncontiguous portion that adjoins Springfield Township Precinct L

Tallmadge City

#### **HOUSE DISTRICT 37**

```
SUMMIT COUNTY (part)
       Cuyahoga Falls (part)
             Ward 8 (part)
                     Precincts A, C, D, E, F
                     Precinct B (part)
                           Noncontiguous portion that adjoins Cuyahoga Falls City Ward 8-C
       Hudson City
       Macedonia City
       Munroe Falls City
       Northfield Center Township
       Northfield Village
       Reminderville Village
       Silver Lake Village
       Stow City
       Twinsburg City
       Twinsburg Township
HOUSE DISTRICT 38
STARK COUNTY (part)
       Beach City Village
       Brewster Village
       Canal Fulton City
       Lawrence Township
       Massillon City (part)
             Ward 6
       Sugar Creek Township
       Tuscarawas Township (part)
             All portions except for any noncontiguous portions circumscribed by Massillon
             City
       Wilmot Village
SUMMIT COUNTY (part)
       Bath Township (part)
             Precincts A, B, C, D, E, F, G, I, J
             Precinct H (part)
                     Portion adjoining Copley Township Precinct O
                     Noncontiguous portion adjoining Fairlawn City Ward 5-A and Bath
                    Township Precinct K
             Precinct K (part)
                     Noncontiguous portions adjoining Bath Township Precinct A
                     Noncontiguous portion that adjoins shared border of Fairlawn City Ward
                     5-A and Akron City Ward 8-J
```

```
Boston Heights Village
       Boston Township
       Clinton Village
       Copley Township
       Fairlawn City
       New Franklin City
       Norton City
       Peninsula Village
       Richfield Township
       Richfield Village
       Sagamore Hills Township
HOUSE DISTRICT 39
MONTGOMERY COUNTY (part)
       Dayton City (part)
              Wards 1, 4, 5, 6, 7, 8, 10, 11, 12, 13, 14, 15, 16, 17, 18, 19, 21, 22,
       Jefferson Township
       Trotwood City (part)
              Ward 4 (part)
                     Precinct B (part)
                            Noncontiguous portion adjoining Dayton City Ward 15-B
                     Precinct C (part)
                            Noncontiguous portion adjoining Dayton City Ward 15-B
HOUSE DISTRICT 40
MONTGOMERY COUNTY (part)
       Butler Township
       Clayton City (part)
              Ward 1 (part)
                     Precincts A, C
                     Precinct B (part)
                            Noncontiguous portion adjoining Clay Township Precinct B
       Clay Township (part)
              Precincts A, C,
              Precinct B (part)
                     Portions contiguous to Clayton City
       Dayton City (part)
              Ward 2
              Ward 3 (part)
                     Precincts A, C, E, G, H, I, J, K, L
                     Precinct B (part)
                            Noncontiguous portion circumscribed by Butler City and Vandalia
                            City
```

Englewood City
Harrison Township (part)
Precinct C (part)
Portion adjoining Huber Heights
Huber Heights City
Phillipsburg Village
Riverside City (part)
Precincts B, E, F, K, M
Union City
Vandalia City
Verona Village
Wayne Township

#### **HOUSE DISTRICT 41**

MONTGOMERY COUNTY (part)
Centerville City

Dayton City (part)

Ward 9, 20

Kettering City

Oakwood City

Riverside City (part)

Precincts A, C, D, G, H, I, J, L, Paige Manor

#### **HOUSE DISTRICT 42**

MONTGOMERY COUNTY (part)

Carlisle Village

German Township

Germantown City

Miamisburg City

Miami Township

Moraine City

Springboro City

Washington Township

West Carrollton City

#### **HOUSE DISTRICT 43**

#### PREBLE COUNTY

MONTGOMERY COUNTY (part)

**Brookville City** 

Clayton City (part)

Ward 2, 3

Ward 1 (part)

```
Precinct D
                     Precinct B (part)
                            Noncontiguous portion adjoining Clayton City Precinct 1-D
       Dayton City (part)
              Ward 3 (part)
                     Precinct D, F
                     Precinct B (part)
                            Noncontiguous portion adjoining Harrison Township
       Farmersville Village
       Harrison Township (part)
              Precincts A, B, D, E, F, G, H, I, J, K, L, M, N
              Precinct C (part)
                     Noncontiguous portion adjoining Dayton City Precinct 3-D
       Jackson Township
       New Lebanon Village
       Perry Township
       Trotwood City (part)
              Ward 1, 2, 3
              Ward 4 (part)
                     Precinct A
                     Precinct B (part)
                            Noncontiguous portion adjoining Trotwood City Precinct 4-A
                     Precinct C (part)
                            Noncontiguous portion adjoining Trotwood City Precinct 4-A
                            Noncontiguous Portion adjoining Trotwood City Precinct 2-A
HOUSE DISTRICT 44
LUCAS COUNTY (part)
       Toledo City (part)
              Wards 2, 4, 5, 6, 8, 10, 12, 13, 14, 15
              Ward 7 (part)
                     Precincts B, H
HOUSE DISTRICT 45
LUCAS COUNTY (part)
       Toledo City (part)
              Wards 1, 3, 9, 11, 19, 20, 21, 22, 23
       Sylvania Township (part)
              Precinct B (part)
                     Noncontiguous portion circumscribed by Toledo City Ward 23
       Washington Township
```

#### **HOUSE DISTRICT 46**

```
LUCAS COUNTY (part)
Harbor View Village
Holland Village
Jerusalem Township
Maumee City
Oregon Township
Springfield Township
Toledo City (part)
Wards 16, 17, 18, 24
Ward 7 (part)
Precincts A, C, D, E, F, G, I
```

#### **HOUSE DISTRICT 47**

#### FULTON COUNTY (part)

Amboy Township

Archbold Village

Chesterfield Township

Clinton Township

Dover Township

Fayette Village

Franklin Township

Fulton Township (part)

All portions except the noncontiguous portions circumscribed by Swanton Village

German Township

Gorham Township

Lyons Township

Metamora Village

Pike Township

Royalton Township

Wauseon City

#### LUCAS COUNTY (part)

Berkey Village

Harding Township

Monclova Township

Ottawa Hills Village

Providence Township

Richfield Township

Spencer Township

Swanton Township

Swanton Village

Sylvania City

Sylvania Township (part)

All portions except for noncontiguous portion of Precinct B circumscribed by Toledo City Ward 23

Waterville City

Waterville Township

Whitehouse Village

#### **HOUSE DISTRICT 48**

#### STARK COUNTY (part)

Bethlehem Township (part)

Precinct 1

Canton Township (part)

Precinct 3, 12

Hills and Dales Village

Jackson Township

Myers Lake Village

Navarre Village

North Canton City

Perry Township (part)

Precincts 1, 2, 5, 6, 7, 8, 9, 10, 11, 12, 13, 14, 15, 16, 17, 18, 19, 20, 21, 22, 23, 24, 25, 26, 27, 29, 30, 31

Precinct 3 (part)

All portions except the noncontiguous portions circumscribed by Massillon City Precinct 1-A

Precinct 4 (part)

All portions except the noncontiguous portions circumscribed by Massillon City Precinct 4-D and the noncontiguous portion adjoining Tuscarawas Township

Precinct 28 (part)

All portions except the noncontiguous portions circumscribed by Massillon City Precinct 4-D and the noncontiguous portion adjoining Massillon City Precinct 4-C that does not adjoin Perry Township Precinct 2

Plain Township (part)

Precincts 3, 6, 8, 10, 11, 12, 14, 15, 16, 18, 22, 24, 25, 26, 27, 31, 32, 33, 34 Precinct 5 (part)

Noncontiguous portions adjoining Plain Township Precinct 13 Noncontiguous portion adjoining Plain Township Precinct 34

Precinct 7 (part)

Noncontiguous portion adjoining Plain Township Precinct 6

Precinct 13 (part)

Noncontiguous portion adjoining Plain Township Precinct 33

Precinct 28 (part)

Two southernmost noncontiguous portions

Precinct 29 (part)

Noncontiguous portion adjoining Plain Township Precinct 5

Precinct 35 (part)

Noncontiguous portions adjoining or circumscribed by North Canton City Precinct 2-A

#### **HOUSE DISTRICT 49**

STARK COUNTY (part)

Bethlehem Township (part)

Precincts 2, 3, 4

**Canton City** 

Canton Township (part)

Precincts 1, 2, 4, 5, 6, 7, 8, 9, 10, 11, 13

East Sparta Village

Massillon City (part)

Wards 1, 2, 3, 4, 5

Osnaburg Township (part)

Precinct 4 (part)

Noncontiguous portion circumscribed by Canton City Precinct 4-A

Perry Township (part)

Precinct 3 (part)

Noncontiguous portion circumscribed by Massillon City Precinct 1-A

Precinct 4 (part)

Noncontiguous portions circumscribed by Massillon City Precinct 4-D and the noncontiguous portion adjoining Tuscarawas Township

Precinct 28 (part)

The noncontiguous portions circumscribed by Massillon City Precinct 4-D and the noncontiguous portion adjoining Massillon City Precinct 4-C that does not adjoin Perry Township Precinct 2

Pike Township

Plain Township (part)

Precincts 1, 2

Precinct 5 (part)

All portions except the noncontiguous portions adjoining the westernmost portion of Plain Township Precinct 13 and the noncontiguous portion adjoining Plain Township Precinct 34

Precinct 7 (part)

Westernmost noncontiguous portion

Precinct 13 (part)

All portions except the noncontiguous portion adjoining Plain Township Precinct 33

Precinct 29 (part)

All portions except the noncontiguous portion adjoining Plain Township Precinct 5

Tuscarawas Township (part)

The noncontiguous portions circumscribed by Massillon City

#### **HOUSE DISTRICT 50**

STARK COUNTY (part)

Alliance City

East Canton Village

Hartville Village

Lake Township

Lexington Township

Limaville Village

Louisville City

Magnolia Village

Marlboro Township

Minerva Village

Nimishillen Township

Osnaburg Township (part)

Precincts 1, 2, 3, 5,

Precinct 4 (part)

All portions except noncontiguous portion circumscribed by Canton City

Precinct 4-A

Paris Township

Plain Township (part)

Precincts 4, 9, 17, 19, 20, 21, 23, 30, 36

Precinct 28 (part)

Northernmost noncontiguous portion

Precinct 35 (part)

All portions except the noncontiguous portions adjoining or circumscribed

by North Canton City Precinct 2-A

Sandy Township

Washington Township

Waynesburg Village

#### **HOUSE DISTRICT 51**

#### **BUTLER COUNTY (part)**

Fairfield City

Fairfield Township (part)

Precinct 1 (part)

Noncontiguous portion adjoining Hamilton City Ham2wd3

Precinct 14

Hamilton City

Hanover Township (part)

Precinct 2 (part)

Noncontiguous portions circumscribed by Hamilton City Precinct 7 (part) Noncontiguous portion circumscribed by Hamilton City Noncontiguous portion adjoining Ross Township Precinct 4 Ross Township St. Clair Township (part) Precinct 3 Precinct 4 (part) Noncontiguous portion circumscribed by Hamilton City **HOUSE DISTRICT 52 BUTLER COUNTY (part)** Fairfield Township (part) Precincts 2, 3, 4, 5, 6, 7, 8, 9, 10, 11, 12, 13, 15, 16, 17, 18 19 Precincts 1 (part) Noncontiguous portion adjoining Fairfield Township Precinct 15 Liberty Township Sharonville City West Chester Township **HOUSE DISTRICT 53 BUTLER COUNTY (part)** College Corner Village Hanover Township (part) Precincts 1, 3, 4, 5, 6, 8, 9, 10 Precinct 2 (part) All portions except the noncontiguous portions circumscribed by Hamilton City Precinct 7 (part) All portions except the noncontiguous portion circumscribed by Hamilton City and the noncontiguous portion adjoining Ross Township Precinct 4 Jacksonburg Village Lemon Township Madison Township Middletown City Wards 1, 3 Ward 2 (part) Precincts Midd2wd2, Midd3wd2, Midd6wd2, Midd7wd2 Milford Township Millville Village Monroe City

Morgan Township New Miami Village

```
Oxford City
      Oxford Township
      Reily Township
      Seven Mile Village
      Somerville Village
      St. Clair Township (part)
             Precincts 2, 6, 8
             Precinct 4 (part)
                    All portions except the noncontiguous portion circumscribed by Hamilton
                    City
      Trenton City
      Wayne Township
HOUSE DISTRICT 54
BUTLER COUNTY (part)
      Middletown City (part)
             Ward 4
             Ward 2 (part)
                    Precincts Midd1wd2, Midd4wd2, Midd5wd2, Midd8wd2
WARREN COUNTY (part)
      Deerfield Township
      Lebanon City
      Mason City
      Monroe City
      Turtlecreek Township
      Union Township (part)
             Precinct 0085 Union-T-W (part)
                    Noncontiguous portion adjoining Turtlecreek Township Precinct 0073 Tc-
                    Two noncontiguous portions circumscribed by Lebanon City Precinct
                    0019 Leb-C-Sw
HOUSE DISTRICT 55
LORAIN COUNTY (part)
      Avon Lake City
      Carlisle Township
      Eaton Township (part)
             Precinct 4 (part)
                    Noncontiguous portion circumscribed by Grafton Village
      Elyria City
      Elyria Township
      Grafton Township (part)
```

Precinct 1

Noncontiguous portion adjoining Carlisle Township

Grafton Village

North Ridgeville (part)

Wards 1, 2

Ward 3 (part)

Precincts B, E

Sheffield Village

#### **HOUSE DISTRICT 56**

## LORAIN COUNTY (part)

Amherst City

Amherst Township

**Brighton Township** 

Brownhelm Township

Camden Township

Henrietta Township

Kipton Village

Lorain City

New Russia Township

Oberlin City

Pittsfield Township

Sheffield Lake City

Sheffield Township

South Amherst Village

Vermillion City

#### **HOUSE DISTRICT 57**

#### **HURON COUNTY**

#### LORAIN COUNTY (part)

**Avon City** 

Columbia Township

Eaton Township (part)

Precincts 1, 2, 3, 5

Precinct 4 (part)

Noncontiguous portion adjoining Eaton Township Precinct 5

Grafton Township (part)

Precinct 2

Precinct 1 (part)

Noncontiguous portion adjoining Grafton Township Precinct 2

**Huntington Township** 

LaGrange Township

LaGrange Village

North Ridgeville City (part)

Ward 4

Ward 3 (part)

Precincts A, C, D

Penfield Township

Rochester Township

Rochester Village

Wellington Township

Wellington Village

#### **HOUSE DISTRICT 58**

## MAHONING COUNTY (part)

Austintown Township (part)

Precincts 1, 2, 3, 4, 6, 7, 8, 9, 10, 11, 12, 13, 14, 15, 17, 18, 19, 20, 21, 22, 24, 25, 26, 28, 29, 30, 31, 32, 33, 34, 35, 36, 37, 38, 39, 40

Campbell City

Coitsville Township

Lowellville Village

Struthers City

Youngstown City

### **HOUSE DISTRICT 59**

### MAHONING COUNTY (part)

Alliance City

Austintown Township (part)

Precincts 5, 16, 23, 27

Beaver Township

Beloit Village

Berlin Township

Boardman Township

Canfield City

Canfield Township

Columbiana City

Craig Beach Village

Ellsworth Township

Goshen Township

Green Township

Jackson Township

Milton Township

New Middletown Village

Poland Township

Poland Village

Salem City Sebring Village Smith Township Springfield Township Washingtonville Village

#### **HOUSE DISTRICT 60**

```
LAKE COUNTY (part)
       Eastlake City
       Fairport Harbor village
       Grand River Village
       Lakeline Village
       Mentor City (part)
              Ward 4
       Mentor-on-the-Lake City
       Painesville City
       Painesville Township (part)
              Precinct J
              Precinct D (part)
                     Noncontiguous portion circumscribed by Painesville Precinct 2b
       Timberlake Village
       Wickliffe City
       Willoughby City
       Willowick City
```

#### **HOUSE DISTRICT 61**

```
LAKE COUNTY (part)
       Concord Township
       Kirtland City
       Kirtland Hills Village
       Leroy Township
       Madison Township
       Madison Village
       Mentor City (part)
              Wards 1, 2, 3
       North Perry Village
       Painesville Township (part)
              Precincts A, B, C, E, K, F, G, H, I
              Precinct D (part)
                     All portions except noncontiguous portion circumscribed by Painesville
                     City Precinct 2b
       Perry Township
       Perry Village
```

Waite Hill Village Willoughby Hills City

#### **HOUSE DISTRICT 62**

## WARREN COUNTY (part)

Blanchester Village

Butlerville Village

Carlisle Village

Clear Creek Township

Corwin Village

Franklin City

Franklin Township

Hamilton Township

Harlan Township

Harveysburg Village

**Loveland City** 

Mainville Village

Massie Township

Middletown City

Morrow Village

Pleasant Plain Village

Salem Township

South Lebanon Village

Springboro City

Union Township (part)

Precinct 0077 Union-T-E

Precinct 0085 Union-T-W (part)

Three noncontiguous portions adjoining South Lebanon Village Precinct 0109 Sol-V-M

Washington Township

Wayne Township

Waynesville Village

#### **HOUSE DISTRICT 63**

### TRUMBULL COUNTY (part)

Bazetta Township

**Brookfield Township** 

**Cortland City** 

Fowler Township

Girard City

Hartford Township

**Hubbard City** 

**Hubbard Township** 

Liberty Township

Lordstown Village

McDonald Village

Newton Falls Village

Newton Township

Niles City

Orangeville Village

Vernon Township

Vienna Township

Weathersfield Township

Yankee Lake Village

Youngstown City

#### **HOUSE DISTRICT 64**

## ASHTABULA COUNTY (part)

Andover Township

Andover Village

Colebrook Township

Orwell Township

Orwell Village

Wayne Township

Williamsfield Township

Windsor Township

## TRUMBULL COUNTY (part)

Bloomfield Townfield

Braceville Township

**Bristol Township** 

Champion Township

Farmington Township

Greene Township

Gustavus Township

Howland Township

Johnston Township

Kinsman Township

Mecca Township

Mesopotamia Township

Warren City

Warren Township

West Farmington Village

Southington Township

#### **HOUSE DISTRICT 65**

## CLERMONT COUNTY (part)

Goshen Township

**Loveland City** 

Miami Township

Milford City

Newtonsville Village

Owensville Village

Stonelick Township

Union Township

Wayne Township

#### **HOUSE DISTRICT 66**

### **BROWN COUNTY**

## CLERMONT COUNTY (part)

Amelia Village

Batavia Township

Batavia Village

Bethel Village

Chilo Village

Felicity Village

Franklin Township

Jackson Township

Monroe Township

Moscow Village

Neville Village

New Richmond Village

Ohio Township

Pierce Township

Tate Township

Washington Township

Williamsburg Township

Williamsburg Village

#### **HOUSE DISTRICT 67**

## **DELAWARE COUNTY (part)**

Ashley Village

Berlin Township

Brown Township

Concord Township

**Delaware City** 

Delaware Township **Dublin City** Liberty Township Marlboro Township Orange Township (part) Precincts A, B, C, D, E, F, G, H, I, J, L, M, N, O Precinct K (part) Noncontiguous portion adjoining Precinct C Ostrander Village Oxford Township Powell City Radnor Township Scioto Township Shawnee Hills Village Thompson Township Troy Township **HOUSE DISTRICT 68 KNOX COUNTY** DELAWARE COUNTY (part) Berkshire Township Columbus City Galena Village Genoa Township Harlem Township Kingston Township Orange Township (part) Precinct K (part)

> Three noncontiguous portions circumscribed by Westerville City Two noncontiguous portions adjoining the shared border of Westerville

City Precinct G and Columbus City Precinct D

# Porter Township Sunbury Village

Trenton Township

Westerville City

### **HOUSE DISTRICT 69**

#### MEDINA COUNTY (part)

Brunswick City (part)

Ward 1

Brunswick Hills Township (part)

Precinct A (part)

Two noncontiguous portions circumscribed by Brunswick City Ward 1 Noncontiguous portion adjoining Brunswick City Precinct 1-B immediately to the east

Precinct E (part)

Noncontiguous portion adjoining Brunswick City Precinct 1-C

Chippewa Lake Village

Creston Village

Gloria Glens Park Village

Granger Township

Guilford Township

Harrisville Township

Hinckley Township

Lafayette Township

Lodi Village

Medina City

Medina Township

Montville Township

Rittman City

Seville Village

Sharon Township

York Township (part)

Precinct A (part)

Easternmost noncontiguous portion adjoining the northern border of Lafayette Township Precinct E

Precinct C (part)

Two southernmost noncontiguous portions adjoining Medina City Precinct 1-E

Wadsworth City

Wadsworth Township

Westfield Center Village

Westfield Township

#### **HOUSE DISTRICT 70**

#### ASHLAND COUNTY

#### **HOLMES COUNTY (part)**

Hardy Township

Holmesville Village

Loudonville Village

Millersburg Village

Nashville Village

Prairie Township

Ripley Township

Washington Township

```
MEDINA COUNTY (part)
       Brunswick City (part)
              Wards 2, 3, 4
       Brunswick Hills Township (part)
              Precincts B, C, D, F
              Precinct A (part)
                     Five noncontiguous portions circumscribed by Brunswick City Ward 2
                     Noncontiguous portion adjoining northernmost border of Brunswick City
                     Noncontiguous portion adjoining shared border of Brunswick City
                     Precinct 3-A and Brunswick City Precinct 4-E
                     Portion adjoining Medina Township
              Precinct E (part)
                     All portions except easternmost noncontiguous portion that adjoins
                     Brunswick City Precinct 1-C
       Chatham Township
       Homer Township
       Litchfield Township
       Liverpool Township
       Spencer Township
       Spencer Village
       York Township (part)
              Precinct B
              Precinct A (part)
                     Portion adjoining Litchfield Township Precinct A
                     Easternmost portion that adjoins York Township C
              Precinct C (part)
                    Portion adjoining York Township Precinct B
HOUSE DISTRICT 71
LICKING COUNTY (part)
       Bennington Township
       Burlington Township
       Eden Township
       Etna Township (part)
              Precinct B (part)
                     Noncontiguous portion circumscribed by Reynoldsburg City
                     Precinct 3b
       Granville Township
       Granville Village
       Hartford Township
       Hartford Village
```

Heath City Jersey Township Johnstown Village Liberty Township Madison Township (part) Precinct B (part) Portions circumscribed by Newark City McKean Township Monroe Township New Albany City Newark City Newark Township Newton Township Pataskala City Reynoldsburg City St. Louisville Village

#### **HOUSE DISTRICT 72**

Utica Village

Washington Township

#### COSHOCTON COUNTY

#### PERRY COUNTY

### LICKING COUNTY (part)

Alexandria Village

**Bowling Green Township** 

Buckeye Lake Village

Etna Township (part)

Precincts A, C, D, E, F

Precinct B (part)

Noncontiguous portion not circumscribed by Reynoldsburg 3b

Fallsbury Township

Franklin Township

Gratiot Village

Hanover Township

Hanover Village

Harrison Township

Hebron Village

Hopewell Township

Kirkersville Village

Licking Township

Madison Township (part)

Precincts A, C

Precinct B (part)

Noncontiguous portion not circumscribed by Newark City

Mary Ann Township

Perry Township

St. Albans Township

Union Township

#### **HOUSE DISTRICT 73**

#### GREENE COUNTY (part)

Bath Township

Beavercreek City

Beavercreek Township

Bellbrook City

Centerville City

Clifton Village

Fairborn City

**Huber Heights City** 

**Kettering City** 

Miami Township

Sugarcreek Township

Yellow Springs Village

#### **HOUSE DISTRICT 74**

#### MADISON COUNTY

### CLARK COUNTY (part)

Catawba Village

Harmony Township

Morefield Township (part)

Precincts 2, 4, 5, 6, 7, 8, 9, 10, 11

Precinct 1 (part)

Portion adjoining Morefield Township Precinct 6

Precinct 3 (part)

Portion not circumscribed by Springfield City Precinct 38

Pleasant Township

South Vienna Village

### GREENE COUNTY (part)

Bowersville Village

Caesarscreek Township

Cedarville Village

Cedarville Township

Jamestown Village

Jefferson Township

New Jasper Township

Ross Township

Silvercreek Township

Spring Valley Township

Spring Valley Village

Xenia City

Xenia Township

#### **HOUSE DISTRICT 75**

## PORTAGE COUNTY (part)

Atwater Township

Brady Lake Village

Brimfield Township

Charlestown Township

Deerfield Township

**Edinburg Township** 

Franklin Township

Kent City

Mogadore Village

Palmyra Township

Paris Township

Randolph Township

Ravenna City

Ravenna Township

Rootstown Township

Streetsboro City

Suffield Township

Sugar Bush Knolls Village

Tallmadge City

#### **HOUSE DISTRICT 76**

#### GEAUGA COUNTY (part)

Auburn Township

Bainbridge Township

**Burton Township** 

Burton Village

Chardon Township

Chester Township

Hunting Valley Village

Middlefield Township

Middlefield Village

Munson Township

Newbury Township

Parkman Township

Russell Township

South Russell Village

Troy Township

### PORTAGE COUNTY (part)

Aurora City

Freedom Township

Garrettsville Village

Hiram Township

Hiram Village

Mantua Township

Mantua Village

Nelson Township

Shalersville Township

Windham Township

Windham Village

#### **HOUSE DISTRICT 77**

## FAIRFIELD COUNTY (part)

Baltimore Village

Buckeye Lake Village

Canal Winchester City (part)

Portions adjoining Violet Township

Columbus City

Greenfield Township

Lancaster City

Liberty Township

Millersport Village

Pickerington City

Pleasant Township

Pleasantville Village

Reynoldsburg City

Richland Township

Rushville Village

Thurston Village

Violet Township

Walnut Township

West Rushville Village

#### **HOUSE DISTRICT 78**

#### **HOCKING COUNTY**

#### MORGAN COUNTY

### ATHENS COUNTY (part)

Glouster Village

Jacksonville Village

Trimble Township

Trimble Village

## FAIRFIELD COUNTY (part)

Amanda Township

Amanda Village

Berne Township

Bloom Township

Bremen Village

Canal Winchester (part)

Westernmost noncontiguous portion

Carroll Village

Clearcreek Township

Hocking Township

Lithopolis Village

Madison Township

Rush Creek Township

Stoutsville Village

Sugar Grove Village

Tarlton Village

#### MUSKINGUM COUNTY (part)

Clay Township

Fultonham Village

Newton Township

Roseville Village

South Zanesville Village

### PICKAWAY COUNTY (part)

Ashville Village

Circleville City

Circleville Township (part)

Precinct North (parts)

Portions adjoining Washington Township Precinct Central

Harrison Township

Lockbourne Village

Madison Township

Pickaway Township

Salt Creek Township

South Bloomfield Village

Tarlton Village

Walnut Township

Washington Township

#### **HOUSE DISTRICT 79**

### CLARK COUNTY (part)

Bethel Township

Clifton Village

Donnelsville Village

Enon Village

German Township

Green Township

Madison Township

Mad River Township

Moorefield Township (part)

Precinct 1 (part)

Portions not adjoining Morefield Township Precinct 6

Precinct 3 (part)

Portion circumscribed by Springfield City Precinct 38

New Carlisle City

North Hampton Village

Pike Township

South Charleston Village

Springfield City

Springfield Township

Tremont City Village

#### **HOUSE DISTRICT 80**

#### **MIAMI COUNTY**

### DARKE COUNTY (part)

Adams Township

Arcanum Village

Bradford Village

**Butler Township** 

Castine Village

Franklin Township

Gettysburg Village

Gordan Village
Harrison Township
Hollansburg Village
Ithaca Village
Liberty Township
Monroe Township
Neave Township
New Madison Village
Palestine Village
Pitsburg Village
Twin Township
Van Buren Township

Wayne Lakes Village

#### **HOUSE DISTRICT 81**

HENRY COUNTY

**PUTNAM COUNTY** 

WILLIAMS COUNTY

FULTON COUNTY (part)

Delta Village

Fulton Township (part)

The noncontiguous portions circumscribed by Swanton Village

Swan Creek Township

Swanton Village

York Township

#### **HOUSE DISTRICT 82**

**DEFIANCE COUNTY** 

**PAULDING COUNTY** 

VAN WERT COUNTY

AUGLAIZE (part)

**Buckland Village** 

Duchouchet Township (part)

Precinct W (part)

Portion adjoining Pusheta Township

Noncontiguous portion circumscribed by Wapokoneta City

Logan Township

Moulton Township
Noble Township
Salem Township
St. Marys City
St. Marys Township (part)
Portions circumscribed by St. Marys City
Wapokeneta City

#### **HOUSE DISTRICT 83**

HANCOCK COUNTY

HARDIN COUNTY

LOGAN COUNTY (part)

Belle Center Village

Bokescreek Township

Richland Township

Ridgeway Village

Rush Creek Township

Rushsylvania Village

West Mansfield Village

#### **HOUSE DISTRICT 84**

#### MERCER COUNTY

#### AUGLAIZE COUNTY (part)

Clay Township

Cridersville Village

Duchoquet Township (part)

Precinct E

Precinct W (part)

Noncontiguous portion adjoining Logan Township

German Township

Goshen Township

Jackson Township

Minster Village

New Bremen Village

New Knoxville Village

Pusheta Township

St. Marys Township (part)

Precinct E (part)

Portion not circumscribed by St. Marys City

Precinct W (part)

Portion not circumscribed by St. Marys City

Union Township

Uniopolis Village

Washington Township

Wayne Township

Waynesfield Village

### DARKE COUNTY (part)

Allen Township

Ansonia Village

Brown Township

Burkettsville Village

Greenville City

Greenville Township

Jackson Township

Mississinawa Township

New Weston Village

North Star Village

Osgood Village

Patterson Township

Richland Township

Rossburg Village

Union City Village

Versailles Village

Wabash Township

Washington Township

Wayne Township

Yorkshire Village

York Township

#### SHELBY COUNTY (part)

Anna Village

Botkins Village

Cynthian Township

Dinsmore Township

Fort Loramie Village

Jackson Center Village

Jackson Township

Kettlersville Village

Loramie Township

McLean Township

Russia Village

Turtle Creek Township

Van Buren Township

#### **HOUSE DISTRICT 85**

#### CHAMPAIGN COUNTY

## LOGAN COUNTY (part)

Bellefontaine

Bloomfield Township

De Graff Village

Harrison Township

Huntsville Village

Jefferson Township

Lake Township

Lakeview Village

Liberty Township

McArthur Township

Miami Township

Monroe Township

Perry Township

Pleasant Township

Quincy Village

Russells Point Village

Stokes Township

Union Township

Valley Hi Village

Washington Township

West Liberty Village

Zane Township

Zanesfield Village

## SHELBY COUNTY (part)

Clinton Township

Franklin Township

Green Township

Lockington Village

Orange Township

Perry Township

Port Jefferson Village

Salem Township

Sidney City

Washington Township

#### **HOUSE DISTRICT 86**

#### **UNION COUNTY**

### MARION COUNTY (part)

Big Island Township

**Bowling Green Township** 

Green Camp Township

Green Camp Village

La Rue Village

Marion City

Marion Township

Montgomery Township

New Bloomington Village

Pleasant Township

Prospect Township

Prospect Village

Richland Township

Waldo Township

Waldo Village

#### **HOUSE DISTRICT 87**

#### **CRAWFORD COUNTY**

MORROW COUNTY

#### WYANDOT COUNTY

### MARION COUNTY (part)

Caledonia Village

Claridon Township

Grand Prairie Township

**Grand Township** 

Morral Village

Salt Rock Township

Scott Township

Tully Township

### SENECA COUNTY (part)

Big Spring Township

Loudon Township

New Riegel Village

#### **HOUSE DISTRICT 88**

#### SANDUSKY COUNTY

#### SENECA COUNTY (part)

Adams Township

Attica Village

Bettsville Village

Bloom Township

Bloomville Village

Clinton Township

Eden Township

Fostoria City

Green Springs Village

Hopewell Township

Jackson Township

Liberty Township

Pleasant Township

Reed Township

Republic Village

Scipio Township

Seneca Township

Thompson Township

Tiffin City

Venice Township

#### **HOUSE DISTRICT 89**

**ERIE COUNTY** 

OTTAWA COUNTY

#### **HOUSE DISTRICT 90**

**ADAMS COUNTY** 

SCIOTO COUNTY

### LAWRENCE COUNTY (part)

Coal Grove Village

Hamilton Township

Hanging Rock Village

Ironton City

Upper Township (part)

### Precinct 1 (part)

Noncontiguous portion adjoining Ironton City Precinct 1-B

#### **HOUSE DISTRICT 91**

**CLINTON COUNTY** 

**HIGHLAND COUNTY** 

PIKE COUNTY

ROSS COUNTY (part)

Franklin Township Huntington Township

#### **HOUSE DISTRICT 92**

**FAYETTE COUNTY** 

#### PICKAWAY COUNTY (part)

Circleville Township (part)

Precincts Northwest, South

Precinct North (part)

Portion adjoining Precinct Northwest

Commercial Point Village

Darby Township

Darbyville Village

Deercreek Township

Harrisburg Village

Jackson Township

Monroe Township

Muhlenberg Township

New Holland Village

Orient Village

Perry Township

Scioto Township

Wayne Township

Williamsport Village

### ROSS COUNTY (part)

Adelphi Village

Bainbridge Village

Buckskin Township

Chillicothe Village

Clarksburg Village

Colerain Township

Concord Township

Deerfield Township

Frankfort Village

Green Township

Greenfield City

Harrison Township

Jefferson Township

Kingston Village

Liberty Township

Paint Township

Paxton Township

Scioto Township

South Salem Village

Springfield Township

Twin Township

Union Township

#### **HOUSE DISTRICT 93**

### **GALLIA COUNTY**

#### JACKSON COUNTY

#### LAWRENCE COUNTY (part)

Aid Township

Athalia Village

Chesapeake Village

Decatur Township

Elizabeth Township

Fayette Township

Lawrence Township

Mason Township

Perry Township

Proctorville Village

Rome Township

South Point Village

Symmes Township

Union Township

Upper Township (part)

Precincts 2, 3, 4

Precinct 1 (part)

Portion adjoining Upper Township Precinct 4

Washington Township

Windsor Township

### VINTON COUNTY (part)

Eagle Township

Elk Township

Harrison Township

Jackson Township

McArthur Village

Richland Township

Swan Township

#### **HOUSE DISTRICT 94**

### ATHENS COUNTY (part)

Albany Village

Alexander Township

Ames Township

Amesville Village

Athens City

Athens Township

Bern Township

Buchtel Village

Canaan Township

Carthage Township

Chauncey Village

Coolville Village

Dover Township

Lee Township

Lodi Township

Nelsonville City

Rome Township

Troy Township

Waterloo Township

York Township

#### **MEIGS COUNTY**

### VINTON COUNTY (part)

Brown Township

Clinton Township

Hamden Village

Knox Township

Madison Township

Vinton Township

Wilkesville Township

Wilkesville Village

Zaleski Village

WASHINGTON COUNTY (part)

Belpre City

Belpre Township

Decatur Township

**Dunham Township** 

Fairfield Township

Marietta City (part)

Ward 1, 2, 4

Marietta Township (part)

Precinct West (part)

Southernmost noncontiguous portion

Precinct East A (part)

Westernmost noncontiguous portion adjoining Ohio River

Palmer Township

Warren Township

Wesley Township

#### **HOUSE DISTRICT 95**

**CARROLL COUNTY** 

HARRISON COUNTY

**NOBLE COUNTY** 

### BELMONT COUNTY (part)

Barnesville Village

Belmont Village

Bethesda Village

Fairview Village

Flushing Township

Flushing Village

Goshen Township

Holloway Village

Kirkwood Township

Morristown Village

Richland Township

Somerset Township

St. Clairsville City

Union Township

Warren Township

Wayne Township

Wheeling Township

Wilson Village

#### WASHINGTON COUNTY (part)

Adams Township

Aurelius Township

Barlow Township

Beverly Village

Fearing Township

Grandview Township

Independence Township

Lawrence Township

Liberty Township

Lowell Village

Lower Salem Village

Ludlow Township

Macksburg Village

Marietta City (part)

Ward 3

Marietta Township (part)

Precinct East B, East C, East D

Precinct West (part)

Northernmost noncontiguous portion

Precinct East A (part)

Easternmost portion adjoining Marietta Township Precinct East B

Matamoras Village

Muskingum Township

Newport Township

Salem Township

Waterford Township

Watertown Township

#### **HOUSE DISTRICT 96**

#### JEFFERSON COUNTY

## MONROE COUNTY

### BELMONT COUNTY (part)

Bellaire Village

Bridgeport Village

Brookside Village

Colerain Township

Martins Ferry City

Mead Township

Pease Township

Powhatan Point Village

Pultney Township Shadyside Village Smith Township Washington Township York Township Yorkville Village

#### **HOUSE DISTRICT 97**

#### **GUERNSEY COUNTY**

## MUSKINGUM COUNTY (part)

Adams Township

Adamsville Village

Blue Rock Township

Brush Creek Township

Cass Township

Dresden Village

Falls Township

Frazeyburg Village

Gratiot Village

Harrison Township

Highland Township

Hopewell Township

Jackson Township

Jefferson Township

Licking Township

Madison Township

Meigs Township

Monroe Township

Muskingum Township

New Concord Village

Norwich Village

Perry Township

Philo Village

Rich Hill Township

Salem Township

Salt Creek Township

Springfield Township

Union Township

Washington Township

Wayne Township

#### **HOUSE DISTRICT 98**

#### TUSCARAWAS COUNTY

### **HOLMES COUNTY (part)**

Baltic Village

Berlin Township

Clark Township

Glenmont Village

Killbuck Township

Killbuck Village

Knox Township

Mechanic Township

Monroe Township

Paint Township

Richland Township

Salt Creek Township

Walnut Creek Township

#### **HOUSE DISTRICT 99**

### ASHTABULA COUNTY (part)

Ashtabula City

Ashtabula Township

Austinburg Township

Cherry Valley Township

Conneaut City

Denmark Township

**Dorset Township** 

Geneva City

Geneva Township

Geneva-on-the-Lake Village

Harpersfield Township

Hartsgrove Township

Jefferson Township

Jefferson Village

Kingsville Township

Lenox Township

Monroe Township

Morgan Township

New Lyme Township

North Kingsville Village

Pierpont Township

Plymouth Township

Richmond Township Roaming Shores Village Rock Creek Village Rome Township Saybrook Township Sheffield Township Trumbull Township

## GEAUGA COUNTY (part)

Aquilla Village Chardon City Claridon Township Hambden Township Huntsburg Township Montville Township Thompson Township

#### SENATE LEGAL DEFINITIONS

Senate District 1:	House Districts 81, 82, 83
Senate District 2:	House Districts 3, 47, 89
Senate District 3:	House Districts 17, 19, 20
Senate District 4:	House Districts 51, 52, 53
Senate District 5:	House Districts 39, 43, 80
Senate District 6:	House Districts 40, 41, 42
Senate District 7:	House Districts 27, 54, 62
Senate District 8:	House Districts 28, 29, 30
Senate District 9:	House Districts 31, 32, 33
Senate District 10:	House Districts 73, 74, 79
Senate District 11:	House Districts 44, 45, 46
Senate District 12:	House Districts 4, 84, 85
Senate District 13:	House Districts 55, 56, 57
Senate District 14:	House Districts 65, 66, 90
Senate District 15:	House Districts 18, 25, 26
Senate District 16:	House Districts 21, 23, 24
Senate District 17:	House Districts 91, 92, 93
Senate District 18:	House Districts 61, 75, 76
Senate District 19:	House Districts 22, 67, 68
Senate District 20:	House Districts 77, 78, 97
Senate District 21:	House Districts 9, 10, 11
Senate District 22:	House Districts 2, 69, 70
Senate District 23:	House Districts 13, 14, 15
Senate District 24:	House Districts 6, 7, 16
Senate District 25:	House Districts 8, 12, 60
Senate District 26:	House Districts 86, 87, 88
Senate District 27:	House Districts 1, 37, 38
Senate District 28:	House Districts 34, 35, 36
Senate District 29:	House Districts 48, 49, 50
Senate District 30:	House Districts 94, 95, 96
Senate District 31:	House Districts 71, 72, 98
Senate District 32:	House Districts 63, 64, 99
Senate District 33:	House Districts 5, 58, 59

Senate District 31: Pursuant to Article 11 Section 12 – this Senate district

is assigned to Senator Tim Schaffer

## **Statistical Information – Ohio House Districts**

House District	Population	African-American Voting Age Population	Non-Hispanic African-American Voting Age Population
1	114,520	1.46%	1.45%
2	124,475	9.60%	9.53%
3	125,488	2.51%	2.45%
4	106,331	11.07%	10.98%
5	107,841	2.41%	2.32%
6	121,333	5.70%	5.64%
7	116,897	2.39%	2.33%
8	118,631	50.76%	50.43%
9	121,495	51.63%	51.38%
10	116,644	51.39%	50.69%
11	117,155	61.07%	60.66%
12	113,307	57.75%	57.42%
13	112,814	14.79%	14.09%
14	111,546	5.91%	5.69%
15	112,243	3.32%	3.10%
16	118,056	1.41%	1.37%
17	111,745	13.57%	13.36%
18	115,001	10.36%	10.23%
19	112,092	8.68%	8.60%
20	117,082	21.65%	21.43%
21	117,063	3.28%	3.21%
22	118,513	20.52%	20.30%
23	119,836	6.33%	6.20%
24	111,291	2.57%	2.52%
25	119,779	52.35%	51.98%
26	121,012	52.72%	52.33%
27	112,793	3.15%	3.11%
28	120,572	17.45%	17.33%
29	114,308	10.63%	10.58%
30	111,781	4.31%	4.28%
31	111,683	27.70%	27.55%
32	119,852	50.72%	50.46%
33	111,385	50.63%	50.39%
34	111,642	39.80%	39.52%
35	115,499	12.23%	12.13%
36	117,225	2.20%	2.17%
37	116,920	5.89%	5.84%
38	112,209	3.34%	3.31%

39 112,153 51.14% 50.91% 117,941 9.12% 9.05% 40 41 116,940 3.18% 3.13% 42 111,297 5.10% 5.03% 43 119,092 22.64% 22.56% 44 119,905 45.94% 45.54% 45 115,247 7.42% 7.29% 119,583 8.99% 8.83% 46 47 2.31% 2.28% 115,420 48 111,367 3.07% 3.04% 49 120,749 15.69% 15.59% 3.02% 50 111,757 3.05% 51 8.75% 113,750 8.90% 52 118,753 6.54% 6.44% 4.49% 4.42% 53 117,124 54 120,278 6.40% 6.33% 55 9.57% 9.42% 118,505 120,219 9.87% 9.36% 56 57 122,258 1.01% 0.96% 58 121,674 25.83% 25.27% 117,149 2.29% 2.26% 59 60 112,479 3.78% 3.72% 61 117,562 2.09% 2.06% 62 1.31% 1.29% 110,919 63 110,994 3.74% 3.69% 64 110,725 11.18% 11.09% 65 122,159 1.23% 1.21% 120,050 0.90% 0.88% 66 67 118,314 3.06% 3.03% 68 2.08% 116,821 2.11% 69 118,560 1.13% 1.10% 70 119,720 0.80% 0.80% 71 3.93% 118,881 3.96% 72 120,570 0.87% 0.85% 73 111,783 5.31% 5.22% 74 112,375 8.55% 8.49% 75 4.53% 4.47% 118,137 76 115,763 1.68% 1.68% 77 115,080 5.94% 5.88% 78 1.79% 1.78% 121,666 79 119,183 9.24% 9.17% 1.65% 80 121,643 1.67%

81	114,714	0.53%	0.51%
82	110,749	1.00%	0.96%
83	112,899	1.22%	1.18%
84	115,213	0.28%	0.27%
85	111,337	2.18%	2.16%
86	112,079	5.12%	5.06%
87	111,843	0.46%	0.45%
88	113,794	2.43%	2.37%
89	118,507	5.36%	5.31%
90	122,270	2.42%	2.40%
91	122,263	1.51%	1.49%
92	121,567	6.48%	6.45%
93	120,871	1.39%	1.38%
94	120,653	2.13%	2.11%
95	121,921	2.71%	2.69%
96	122,299	3.66%	3.65%
97	117,784	2.99%	2.96%
98	122,139	0.60%	0.58%
99	110,998	3.34%	3.27%

## **Statistical Information – Ohio Senate Districts**

House District	Population	African-American Voting Age Population	Non-Hispanic African-American Voting Age Population
1	338,362	0.92%	0.88%
2	359,415	3.40%	3.35%
3	340,919	14.68%	14.51%
4	349,627	6.60%	6.49%
5	352,888	24.63%	24.53%
6	346,178	5.79%	5.73%
7	343,989	3.69%	3.64%
8	346,661	11.00%	10.93%
9	342,920	42.72%	42.51%
10	343,341	7.72%	7.64%
11	354,735	21.11%	20.88%
12	332,881	4.42%	4.38%
13	360,982	6.81%	6.58%
14	364,479	1.53%	1.51%
15	355,792	37.22%	36.93%
16	348,190	4.07%	3.98%
17	364,701	3.16%	3.14%
18	351,462	2.80%	2.77%
19	353,648	8.94%	8.84%
20	354,531	3.51%	3.48%
21	355,295	54.53%	54.07%
22	362,755	4.00%	3.96%
23	336,603	7.96%	7.58%
24	356,286	3.18%	3.13%
25	344,418	37.70%	37.46%
26	337,716	2.67%	2.63%
27	343,649	3.59%	3.55%
28	344,366	17.62%	17.49%
29	343,872	7.43%	7.38%
30	364,873	2.83%	2.81%
31	361,590	1.80%	1.78%
32	332,717	6.04%	5.96%
33	346,664	10.56%	10.33%

### User Notes on Plan Geography

#### Part A. General Overview

- 1. To assist users in their review of the legislative district plan, the plan geography is being provided in different formats. These include a geographic data file known as a shape file and a tabular data file known as an assignment file. The geographic file includes the boundaries for each district. The tabular data file includes one record for the lowest level of geography used to create the plan and the district to which it is assigned.
- 2. Users with Geographic Information Systems (GIS) software may note a handful of instances in which the appearance of the geography assigned to each district may not match the legal boundaries. Notes follow on these instances below.
- 3. As a general caveat, whatever the geographic representation might appear to be when the legislative plan is viewed via any software, the controlling document as to the status of any geography is the legal definitions as submitted by the Joint Secretaries to the Ohio Apportionment Board. Those definitions can be found in this document.
- 4. Any geographic area of the state not specifically named in this legal definition for House and Senate Districts that is wholly contained within the boundaries of a district but not contiguous to any district boundary, is assigned to that district. Any geographic area of the state not specifically named in this legal definition that is contiguous to any district boundary is assigned to that district with which it has the longest continuous boundary. If two or more boundaries are of equal length, the area is assigned to the district with less population. All districts are contiguous including those that are contiguous only by bodies of water.
- 5. The legal definition will be posted at the following website designated by the Ohio Apportionment Board: <a href="http://www.reshapeohio.org">http://www.reshapeohio.org</a>.

#### Part B. Geographic Database

The underlying geographic database used to create plans for legislative districts was developed by the Urban Center at Cleveland State University (CSU) in conjunction with the Voinovich Center at Ohio University (OU) as part of the project to develop the 2010 Ohio Common and Unified Redistricting Database (OCURD). CSU was selected by bipartisan action by the co-chairs of the Ohio Legislative Task Force on Redistricting, Reapportionment and Demographic Research. The lowest level of geography in this database is not the census block but the split census block.

- The overall purpose of the project was to accommodate for the fact that many census blocks
  contain portions of multiple higher levels of geography, such as a precinct or a municipality.
  In geographic terms, these are known as 'split' units because they did not nest into the higher
  levels of geography. The project also enabled the creation of geographic layers for wards
  (which were not part of the census geographic products) and precincts that more closely
  reflect the boundaries used in the 2008 and 2010 elections.
- 2. To create a geographic system that allowed for topological integrity, the OCURD project used the boundaries of the higher levels of geography as overlays and assigned the underlying census block, or portions thereof, to each of the higher levels. When the higher level geography crossed the census block, a new geographic unit was created known as a split block. It is this 'block split' layer of geography that was the lowest level of geography from which the legislative districts were created.
- 3. Another goal of the OCURD project was to estimate the population in each portion of the split blocks. The project researched several means by which this could be accomplished and chose a method based upon the length of the streets in each such block. Because the

- population was estimated for each portion, the number of persons was not rounded to a whole person and thus some fractional numbers will be found.
- 4. Another issue arose as the OCURD database was being used by the Joint Secretaries of the Ohio Apportionment Board to create legislative plans. This issue relates to the fact that many of the higher levels of geography, notably municipalities, wards, and precincts, contain multiple pieces of territory that are separated by distances short and long. In geographic terms, these are known as 'non-contiguous areas' (NCA) because there is some other land or water between the pieces. There are two types of NCAs: those that are not contiguous because they are islands surrounded by water and those that are not contiguous because they are legally or technically a portion of a geographic unit but surrounded by other land-based geographic units. Examples of the first type are the islands off the coast of Lake Erie. Examples of the second type abound in the state.
- 5. In most cases, the multi-part units are combined for geographic representation in GIS software. In geographic terms, these are known as 'shapes' and are assigned to a district as one unit, even though there may be separate estimates of population for the blocks that comprise the higher level unit. Because they are combined as an entire shape they can only be assigned to one district by the GIS software used for the redistricting phase of the apportionment process. The software used by the Board to undertake this process was Maptitude for Redistricting (MTR) by Caliper Corporation.
- 6. Requirements of the Ohio Constitution relate to both creating districts from contiguous territory and the maintenance of political subdivision boundaries. Therefore, making use of a multi-part area as the boundary of a district could present a situation in which a political subdivision would be split and a district would be created using non-contiguous territory.
- 7. Whatever the geographic representation of the GIS software, the controlling document as to the status of any geography is the legal definition as adopted by the Apportionment Board.
- 8. Because some areas in the higher geographic levels are multi-part units the software flagged some districts as being non-contiguous. Notes on these situations follow.

### Part C. Notes on Specific Districts:

The following areas include districts that were designated by the Maptitude software as having some non-contiguous areas:

- 1. District 38—Stark County. Block 391517147013085 is split into two pieces including portions of precincts 151ANY & 151AEB. The portion in 151ANY contains no population and is a part of district 49. See the item 4 in Part A and the legal definition.
- 2. District 46—Lucas County. Several islands are located off the Lake Erie coast but are portions of Jerusalem Township. See the item 4 in Part A and the legal definition.
- 3. District 48—Stark County. Block 391517123002009 is split into three pieces including portions of precincts 151ACD, 151AME, and 151ANG. Each of these portions contains no population. The triangular portion at the lower south east of the block is a part of district 49. See the item 4 in Part A and the legal definition.
- 4. District 55—Lorain County. Several islands are located off the Lake Erie coast but are portions of Avon Lake City. See the item 4 in Part A and the legal definition.
- 5. District 83—Hardin and Logan Counties. There is one unit in the 'Block Split' layer, 390650007003086091AAR, that is unassigned in the map. It contains no population and is surrounded by district 83. See the item 4 in Part A and the legal description.
- 6. District 88—Sandusky County. One island is located in Sandusky Bay but is a portion of Riley Township. See the item 4 in Part A and the legal definition.

## FINAL OHIO APPORTIONMENT PLAN As Amended, Adopted And Engrossed on September 30, 2011

7. District 89—Ottawa County. This district has three components: the portion above Sandusky Bay; the portion below Sandusky Bay; and several islands off the Lake Erie coast. See the item 4 in Part A and the legal definition.

From: <u>Madrid, Merle</u>

To: Oliveti, Chris; Armstrong, Austin; Burns, Kimberly

Cc: Grodhaus, Michael

Subject: Fwd: [EXTERNAL] Filing of Ohio Redistricting Commission General Assembly Plan

Date: Thursday, September 16, 2021 4:43:34 PM

Attachments: district-map-173.zip

Article XI, Sec 8(C)(2) Declaration of Members Opinion on Statement.pdf

Article XI, Sec 8(C)(2) Statement.pdf

#### Begin forwarded message:

From: Heather.Blessing@ohiohouse.gov **Date:** September 16, 2021 at 15:25:19 EDT

To: "Madrid, Merle" <mmadrid@ohiosos.gov>, "Grodhaus, Michael"

<mgrodhaus@ohiosos.gov>

Cc: Paul.Disantis@ohiohouse.gov, Frank.Strigari@ohiosenate.gov,

Samantha.Herd@ohiohouse.gov, George.Boas@ohiosenate.gov, mike.rowe@ohiosenate.gov,

Christine.Morrison@ohiohouse.gov

Subject: [EXTERNAL] Filing of Ohio Redistricting Commission General Assembly Plan

\*\*\*\*Secretary of State Security Notice\*\*\*\*

This e-mail is from an external source. Think before you click links or open attachments.

#### Dear Mr. Madrid and Mr. Grodhaus:

On behalf of the Co-Chairs of the Ohio Redistricting Commission, please find attached the General Assembly District Plan, as amended, that was adopted as a 4 year plan by a vote of (5-2) by the Ohio Redistricting Commission pursuant to . Please also find attached:

- The statement of the Commission required by Article XI, Section 8(C)(2)
- The declaration of the opinion of the members of the commission who did not vote in favor of the plan

This email constitutes the filing of the plan with the Ohio Secretary of State.

Sincerely, Heather Blessing

\*\*\*

Heather N. Blessing, Esq.
Deputy Chief Legal Counsel, Office of the Speaker
Ohio House of Representatives
77 S. High Street Columbus,
14th Floor, Ohio 43215

Office: 614.466.9194 Mobile: 614.352.5819 Heather.Blessing@ohiohouse.gov<mailto:Heather.Blessing@ohiohouse.gov>

#### CONFIDENTIALITY NOTICE

The information contained in this e-mail is intended only for the use of the individual or entity to which it is addressed and it may contain information that is privileged, confidential, attorney work product and/or exempt from disclosure under applicable law. If the reader of this message is not the intended recipient (or the employee or agent responsible to deliver it to the intended recipient), you are hereby notified that any dissemination, distribution, or copying of this e-mail is prohibited. If you have received this e-mail in error, please notify the sender by return e-mail.



#### **Minority Report**

September 15, 2021

#### Senator Vernon Sykes, Co-Chair

#### House Minority Leader Emilia Strong Sykes, Commissioner

The state legislative district plan adopted by the Republican members of the Ohio Redistricting Commission egregiously violates the anti-gerrymandering provisions of the Ohio Constitution. These anti-gerrymandering provisions were enshrined in the Ohio Constitution just six years ago for state legislative districts by the overwhelming majority of Ohio voters. Gerrymandering is defined by the Merriam-Webster dictionary as "the practice of dividing or arranging a territorial unit into election districts in a way that gives one political party an unfair advantage in elections." Simply put, gerrymandering is partisan unfairness. The Ohio Constitution requires partisan fairness.

Article XI of the Ohio Constitution is clear in its provisions that dictate the drawing of our state legislative maps. It requires that the maps respect the existing boundaries of counties, townships, and municipalities. It also requires that the maps reflect the statewide political preferences of Ohio voters over the previous decade of partisan statewide elections. Unfortunately, the maps adopted by the Commission's Republican majority today do neither.

Voters never intended for Republicans to draw themselves another ten years of gerrymandered districts and give themselves another decade of unchecked power.

Article XI, Section 6 of the Ohio Constitution contains two new elements not met by the Republican drawn district maps. Part (A) and Part (B) of Section 6 are important guardrails, not aspirational goals, which ensure that the main purpose of the reform effort in 2015 is met by the Commission's majority. Districts must be drawn to meet the requirements of the Constitution – taking into account compactness and contiguousness – including the fairness concept demanded by voters that is enshrined and enforced in Subsections (A) and (B) of Section 6. Subsection (A) of Section 6 states that "No general assembly district plan shall be drawn primarily to favor or disfavor a political party." In contrast, the maps adopted today go to absurd lengths to create a Republican monopoly on legislative power that they have not earned at the ballot box.

Subsection (B) of Section 6 also states that "the statewide proportion of districts whose voters, based on statewide state and federal partisan general election results during the last ten years, favor each political party shall correspond closely to the statewide preferences of the voters of Ohio." The district maps adopted by Republicans today in no way reflect the statewide preferences of voters in Ohio and do not closely correspond to the statewide election results of the last ten years. Subsections (A) and (B) cannot be read separately. Subsection (B) is important because it creates the litmus test for what constitutes primarily favoring or disfavoring a political party. No reasonable person would interpret the maps adopted by the Commission today as reflecting the will of Ohioans and not primarily favoring one party over another, as required in Section 6, Subsections (A) and (B).

In Ohio, over the past decade, the Republican Party won 54% of the statewide partisan general election votes, while Democrats won 46%. See Appendix A. These calculations were

presented to the Commission in extensive witness testimony as well as by researchers at Ohio University (OU) as part of the contract between the Legislative Task Force on Redistricting and OU to produce the Ohio Common Unified Redistricting Database. The election results are not in dispute. They are also publicly available on the Ohio Secretary of State's website. One does not need to be as expert to know the statewide partisan election results. Hundreds of Ohioans were able to draw maps in the constitutionally appropriate timeframe.

Legislative maps would closely correspond with these statewide voter preferences. If they yielded close to 45 House districts that would likely be won by Democratic candidates, 54 House districts that would likely be won by Republican candidates, 15 Senate districts that would likely be won by Democratic candidates, and 18 Senate districts that would likely be won by Republican candidates. The Republicans on the Commission, in a naked attempt to maintain a gerrymandered, unearned supermajority, drew and adopted districts that would likely yield 34 Democratic House districts, 65 Republican House districts, 8 Democratic Senate districts, and 25 Republican Senate districts. The Senate district numbers in the map approved today are even worse than under the current maps approved in 2011, which were so egregiously gerrymandered that they inspired voters to go to the polls twice to put fairness and equity in our redistricting process via constitutional amendments.

In the interest of fairness, bipartisanship, and the realities of geography, demography, and politics, the Democratic members of the Ohio Redistricting Commission produced maps that followed the constitutional demands of proper district drawing, including Art. XI, Section 6 (A) and (B), which were ignored by Republicans. These three maps, respectively, produced 14 likely Democratic Senate seats and 44 likely Democratic House seats, 13 likely Democratic Senate seats and 42 likely Democratic Senate seats and 42 likely

Democratic House seats. These correspond closely to the ratio of proportionality that the Ohio Constitution prescribes in Art. XI, Section 6. The Democratic members of the Commission and their staff worked tirelessly to incorporate Republican feedback into the mapmaking process while also drawing maps that adhere to the requirements of the Ohio Constitution in Art. XI, Section 6. The Democratic members of the Commission produced three separate map plans that did not disproportionately favor either party, that did represent the will of voters demonstrated over the previous decade of statewide partisan elections, and met the criteria of limiting splits of communities.

Throughout the process, Republicans appeared to follow a playbook of delay and deflection. They used as much time as possible before deadlines, skipped deadlines, and then offered unconstitutional map plans and unacceptable ultimatums to Democratic members of the legislature and the Commission. Their actions included a last-minute attempt this spring to change the Constitution to give themselves control of the process; delaying the convening of the Commission until early August; dragging their feet on approving the Commission's rules; blaming the census data delay for not convening the Commission before August 6; purposely missing the September 1 constitutional deadline for releasing a plan, holding hearings, and adopting a plan; and feigning interest in a compromise before the September 15 deadline but only offering gerrymandered maps. See Appendix B. Republicans did not demonstrate good faith participation in the process. Democratic solutions went unheeded while the Republicans made only token changes to their maps that appeared designed to protect their incumbents. This culminated again in heavily gerrymandered maps, in their second offering, sent to Democratic Commission members and staff late on September 14, the night before the constitutional deadline.

Their latest maps would produce 9 likely Democratic Senate districts and a single, additional 50-50 toss-up Republican-leaning Senate district. The remaining 23 Senate districts were drawn clearly to favor the Republican Party. It would produce 32 likely Democratic House districts and 5 toss-up Democratic-leaning House seats. This plan, like the first plan put forward by Republican map drawers, does not reflect the statewide political preferences of Ohio voters because it creates a higher proportion of Republican districts than the proportion of votes they earn in Ohio.

The GOP-adopted map lays out an absurd description of how it allegedly meets the requirements of Section 6(B). The voters of Ohio do not favor Republicans in a range of 54% to 81%.

We, the two members of the minority party, could not in good conscience violate the voters' will as expressed by the redistricting reforms approved in 2015 and 2018, nor could we ignore the Ohio Constitution's clear language that legislative district maps must correspond closely to the statewide preferences of voters as measured by the statewide partisan general election results over the past ten years. The plan adopted by the majority violates that requirement. In fact, the Republican members did not demonstrate any attempt to meet the requirements. For these reasons, we are voting against the maps the majority of the Commission is choosing to adopt.

#### APPENDIX A

Year	Democrat	Republican	Dem. Vote	Rep. Vote
2012	Obama	Romney	2,827,709	2,661,439
2012	Brown	Mandel	2,762,766	2,435,744
2014	FitzGerald	Kasich	1,009,359	1,944,848
2014	Pepper	DeWine	1,178,426	1,882,048
2014	Carney	Yost	1,149,305	1,711,927
2014	Turner	Husted	1,074,475	1,811,020
2014	Pillich	Mandel	1,323,325	1,724,060
2016	Clinton	Trump	2,394,164	2,841,005
2016	Strickland	Portman	1,996,908	3,118,567
2018	Cordray	DeWine	2,067,847	2,231,917
2018	Dettelbach	Yost	2,084,593	2,272,440
2018	Space	Faber	2,006,204	2,152,769
2018	Clyde	LaRose	2,049,944	2,210,356
2018	Richardson	Sprague	2,022,016	2,304,444
2018	Brown	Renacci	2,355,923	2,053,963
2020	Biden	Trump	2,603,681	3,074,418
			30,906,645	36,430,965

Ratio:	45.9%	54.1%	
Senate:	15.1	17.9	
House	45.4	53.6	

#### APPENDIX B

Ohio House of Representatives Representative Emilia Sykes Minority Leader



Ohio Senate Senator Kenny Yuko Minority Leader

June 11, 2021

Governor Mike DeWine Vern Riffe Center 77 S. High St, 30<sup>th</sup> Floor Columbus, OH 43215

Dear Governor DeWine.

We write to urge you to convene the Ohio Redistricting Commission and call its first meeting so that work can begin immediately to prepare for the drawing of fair districts for the next decade. Under Ohio Constitution, Article XI, Section 3(C), the Redistricting Commission must be convened by the Governor. As you know, the Redistricting Commission has the responsibility for determining boundaries of the 99 House of Representatives districts and the 33 Ohio Senate districts. The Commission also must plan for its possible role in the creation of congressional districts. This will set the foundation for our state's form of democratic government for the next 10 years.

The final round of census enumeration and demographic data will be delivered in mid-August and there is much preparation to do over the next two months. Legislative leaders will need to appoint members to the commission and name co-chairs. The commission must adopt rules, hire staff, create a budget, and plan and build a system that allows the public to submit district plans. All of this work, which requires time and significant deliberation, must take place before the Commission begins its task of drawing and adopting maps. We also must provide adequate information and notice to allow for full public participation in the process as required by the constitution.

So that we can begin the work of creating fair districts for our state, we ask you to convene the Redistricting Commission and set its first meeting as soon as possible. We do not want this important work to be conducted at the last minute behind closed doors. Thank you for your time and urgent attention to this matter.

Emilia Sykes Minority Leader

Ohio House of Representatives

Kenny Yuko Minority Leader Ohio Senate

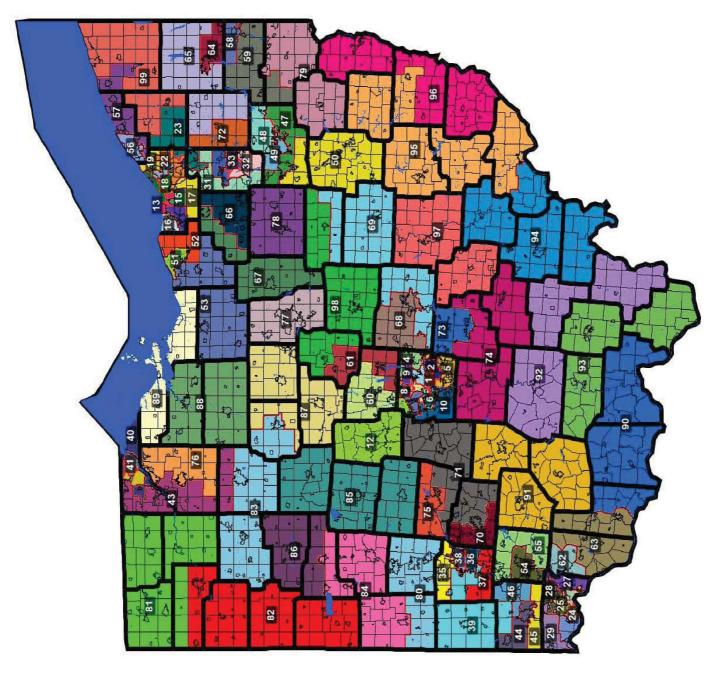
#### Article XI, Section 8(C)(2) Statement

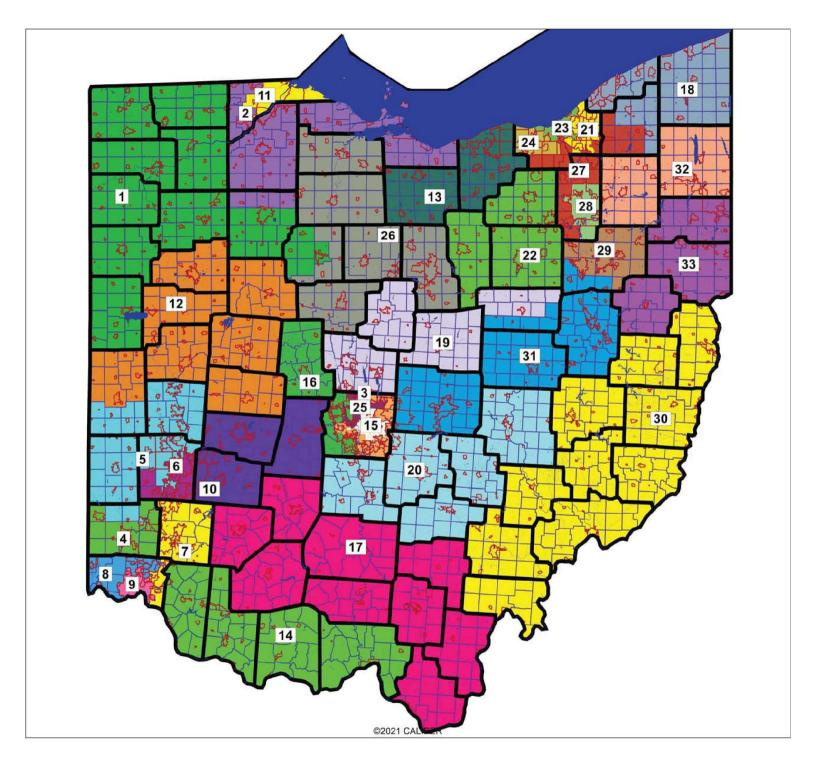
Pursuant to Article XI, Section 8(C)(2) of the Ohio Constitution, the Ohio Redistricting Commission issues the following statement:

The Commission determined that the statewide preferences of the voters of Ohio predominately favor Republican candidates.

The Commission considered statewide state and federal partisan general election results during the last ten years. There were sixteen such contests. When considering the results of each of those elections, the Commission determined that Republican candidates won thirteen out of sixteen of those elections resulting in a statewide proportion of voters favoring statewide Republican candidates of 81% and a statewide proportion of voters favoring statewide Democratic candidates of 19%. When considering the number of votes cast in each of those elections for Republican and Democratic candidates, the statewide proportion of voters favoring statewide Republican candidates is 54% and the statewide proportion of voters favoring statewide Democratic candidates is 46%. Thus, the statewide proportion of voters favoring statewide Republican candidates is between 54% and 81% and the statewide proportion of voters favoring statewide Democratic candidates is between 19% and 46%. The Commission obtained publicly available geographic data for statewide partisan elections in 2016, 2018, and 2020. Publicly available geographic data for those elections was not available for elections in 2012 and 2014. Using this data, the Commission adopted the final general assembly district plan, which contains 85 districts (64.4%) favoring Republican candidates and 47 districts (35.6%) favoring Democratic candidates out of a total of 132 districts. Accordingly, the statewide proportion of districts whose voters favor each political party corresponds closely to the statewide preferences of the voters of Ohio.

The final general assembly district plan adopted by the Commission complies with all of the mandatory requirements of Article XI, Sections 2, 3, 4, 5, and 7 of the Ohio Constitution. The Commission's attempt to meet the aspirational standards of Article XI, Section 6 of the Ohio Constitution did not result in any violation of the mandatory requirements of Article XI, Sections 2, 3, 4, 5, and 7 of the Ohio Constitution.





Pursuant to the 2020 U.S. Census, the population of Ohio as of April 1, 2020 was 11,799,448. The target population for each district is therefore 119,186.

#### **Statistical Information – Proposed Ohio House Districts**

House District	Population	Deviation
1	115,498	-3.09%
2	117,559	-1.37%
3	114,104	-4.26%
4	114,500	-3.93%
5	116,735	-2.06%
6	115,517	-3.08%
7	115,170	-3.37%
8	115,189	-3.35%
9	120,997	1.52%
10	113,326	-4.92%
11	114,236	-4.15%
12	113,760	-4.55%
13	124,554	4.50%
14	125,064	4.93%
15	125,088	4.95%
16	121,879	2.26%
17	124,819	4.73%
18	123,226	3.39%
19	124,679	4.61%
20	125,098	4.96%
21	122,023	2.38%
22	124,633	4.57%
23	122,775	3.01%
24	123,469	3.59%
25	123,568	3.68%
26	124,802	4.71%
27	116,286	-2.43%
28	114,050	-4.31%
29	114,653	-3.80%
30	113,811	-4.51%
31	124,467	4.43%
32	122,679	2.93%
33	123,791	3.86%

34	121,807	2.20%
35	121,171	1.67%
36	114,991	-3.52%
37	125,125	4.98%
38	122,075	2.42%
39	116,366	-2.37%
40	113,280	-4.96%
41	113,996	-4.35%
42	115,350	-3.22%
43	115,804	-2.84%
44	123,473	3.60%
45	123,472	3.60%
46	121,992	2.35%
47	115,745	-2.89%
48	113,975	-4.37%
49	124,555	4.50%
50	113,841	-4.48%
51	125,115	4.97%
52	124,642	4.58%
53	121,772	2.17%
54	121,704	2.11%
55	120,633	1.21%
56	124,454	4.42%
57	124,671	4.60%
58	116,292	-2.43%
59	123,105	3.29%
60	113,964	-4.38%
61	113,860	-4.47%
62	124,425	4.40%
63	113,544	-4.73%
64	124,731	4.65%
65	117,025	-1.81%
66	116,342	-2.39%
67	118,575	-0.51%
68	115,385	-3.19%
69	114,369	-4.04%
70	116,643	-2.13%
71	115,026	-3.49%

72	122,012	2.37%
73	123,971	4.01%
74	121,539	1.97%
75	116,122	-2.57%
76	116,323	-2.40%
77	124,936	4.82%
78	116,894	-1.92%
79	117,815	-1.15%
80	124,211	4.22%
81	113,487	-4.78%
82	122,541	2.81%
83	113,996	-4.35%
84	118,816	-0.31%
85	115,560	-3.04%
86	114,486	-3.94%
87	113,433	-4.83%
88	113,965	-4.38%
89	115,986	-2.68%
90	115,793	-2.85%
91	114,286	-4.11%
92	119,113	-0.06%
93	117,981	-1.01%
94	122,131	2.47%
95	124,027	4.06%
96	124,223	4.23%
97	121,818	2.21%
98	113,571	-4.71%
99	125,112	4.97%

#### **Statistical Information – Proposed Ohio Senate Districts**

Senate District	Population	Deviation
1	350,024	-2.11%
2	348,113	-2.64%
3	346,752	-3.02%
4	368,937	3.18%
5	361,748	1.17%
6	362,191	1.30%
7	358,623	0.30%
8	342,514	-4.21%
9	371,839	3.99%
10	347,791	-2.73%
11	342,626	-4.18%
12	348,862	-2.43%
13	371,529	3.91%
14	353,762	-1.06%
15	347,161	-2.91%
16	341,322	-4.54%
17	351,380	-1.73%
18	374,237	4.66%
19	341,395	-4.52%
20	367,328	2.73%
21	371,335	3.85%
22	351,811	-1.61%
23	372,878	4.28%
24	372,031	4.05%
25	351,356	-1.73%
26	352,334	-1.46%
27	372,061	4.06%
28	368,277	3.00%
29	354,275	-0.92%
30	370,381	3.59%
31	343,595	-3.91%
32	363,768	1.74%
33	357,212	-0.10%

Ohio's 33 Senate districts are comprised of the following Ohio House districts.

Canata District 1.	House Districts 91 92 92	
Senate District 1:	House Districts 81, 82, 83	
Senate District 2:	House Districts 43, 76, 89	
Senate District 3:	House Districts 4, 5, 6	
Senate District 4:	House Districts 44, 45, 46	
Senate District 5:	House Districts 35, 39, 80	
Senate District 6:	House Districts 36, 37, 38	
Senate District 7:	House Districts 27, 54, 55	
Senate District 8:	House Districts 28, 29, 30	
Senate District 9:	House Districts 24, 25, 26	
Senate District 10:	House Districts 70, 71, 75	
Senate District 11:	House Districts 40, 41, 42	
Senate District 12:	House Districts 84, 85, 86	
Senate District 13:	House Districts 51, 52, 53	
Senate District 14:	House Districts 62, 63, 90	
Senate District 15:	House Districts 1, 2, 3	
Senate District 16:	House Districts 10, 11, 12	
Senate District 17:	House Districts 91, 92, 93	
Senate District 18:	House Districts 56, 57, 99	Assigned to Senator Cirino
Senate District 19:	House Districts 60, 61, 98	
Senate District 20:	House Districts 73, 74, 97	
Senate District 21:	House Districts 19, 21, 22	
Senate District 22:	House Districts 66, 67, 78	Assigned to Senator Romanchuk
Senate District 23:	House Districts 13, 18, 20	
Senate District 24:	House Districts 14, 15, 16	Assigned to Senator Dolan
Senate District 25:	House Districts 7, 8, 9	
Senate District 26:	House Districts 77, 87, 88	Assigned to Senator Reineke
Senate District 27:	House Districts 17, 23, 31	
Senate District 28:	House Districts 32, 33, 34	
Senate District 29:	House Districts 47, 48, 49	
Senate District 30:	House Districts 94, 95, 96	
Senate District 31:	House Districts 50, 68, 69	
Senate District 32:	House Districts 64, 65, 72	Assigned to Senator O'Brien
Senate District 33:	House Districts 58, 59, 79	-
	, , ,	

All of the above assignments of Senators are made pursuant to Section 5, Article XI of the Ohio Constitution.

# Document Produced in Native Format

# Document Produced in Native Format

From: <u>Grodhaus, Michael</u>

To: Madrid, Merle; Keeling, Jon; Nichols, Robert; Shaffer, Grant; Oliveti, Chris

Subject: Fwd: [EXTERNAL] Proposed Statement

Date: Wednesday, September 15, 2021 8:01:09 PM

Attachments: Document2.docx

FYI.



#### D. Michael Grodhaus | Chief Legal Counsel

Office of the Ohio Secretary of State

**O:** 614.728.9504 OhioSoS.gov

**Confidentiality Notice:** This message is intended for use only by the individual or entity to whom or which it is addressed and may contain information that is privileged, confidential and/or otherwise exempt from disclosure under applicable law. If the reader of this message is not the intended recipient, or the employee or agent responsible for delivering the message to the intended recipient, you are hereby notified that any dissemination, distribution or copying of this communication is strictly prohibited. If you have received this communication in error, please notify me immediately by telephone. Thank you.

#### Begin forwarded message:

From: "Strigari, Frank" < Frank. Strigari@ohiosenate.gov>

Date: September 15, 2021 at 7:57:08 PM EDT

To: "Grodhaus, Michael" <mgrodhaus@ohiosos.gov>

Subject: [EXTERNAL] Proposed Statement

\*\*\*\*Secretary of State Security Notice\*\*\*\*
This e-mail is from an external source. Think before you click links or open attachments.

See attached.

Frank M. Strigari Chief Legal Counsel Ohio Senate Statehouse, 1 Capitol Square Columbus, Ohio 43215 (614) 995-4868 Frank.Strigari@ohiosenate.gov Confidentiality Notice: This message is intended for use only by the individual or entity to whom or which it is addressed and may contain information that is privileged, confidential and/or otherwise exempt from disclosure under applicable law. If the reader of this message is not the intended recipient, or the employee or agent responsible for delivering the message to the intended recipient, you are hereby notified that any dissemination, distribution or copying of this communication is strictly prohibited. If you have received this communication in error, please notify me immediately by telephone. Thank you.

#### Article XI, Section 8(C)(2) Statement

Pursuant to Article XI, Section 8(C)(2) of the Ohio Constitution, the Ohio Redistricting Commission issues the following statement:

The Commission determined that the statewide preferences of the voters of Ohio predominately favor Republican candidates.

The Commission considered statewide state and federal partisan general election results during the last ten years. There were sixteen such contests. When considering the results of each of those elections, the Commission determined that Republican candidates won thirteen out of sixteen of those elections resulting in a statewide proportion of voters favoring statewide Republican candidates of 81% and a statewide proportion of voters favoring statewide Democratic candidates of 19%. When considering the number of votes cast in each of those elections for Republican and Democratic candidates, the statewide proportion of voters favoring statewide Republican candidates is 54% and the statewide proportion of voters favoring statewide Democratic candidates is 46%. Thus, the statewide proportion of voters favoring statewide Republican candidates is between 54% and 81% and the statewide proportion of voters favoring statewide Democratic candidates is between 19% and 46%. The Commission obtained publicly available geographic data for statewide partisan elections in 2016, 2018, and 2020. Publicly available geographic data for those elections was not available for elections in 2012 and 2014. Using this data, the Commission adopted the final general assembly district plan, which contains 85 districts (64.4%) favoring Republican candidates and 47 districts (35.6%) favoring Democratic candidates out of a total of 132 districts. Accordingly, the statewide proportion of districts whose voters favor each political party corresponds closely to the statewide preferences of the voters of Ohio.

The final general assembly district plan adopted by the Commission complies with all of the mandatory requirements of Article XI, Sections 2, 3, 4, 5, and 7 of the Ohio Constitution. The Commission's attempt to meet the aspirational standards of Article XI, Section 6 of the Ohio Constitution did not result in any violation of the mandatory requirements of Article XI, Sections 2, 3, 4, 5, and 7 of the Ohio Constitution.

From: <u>Madrid, Merle</u>

To: Burns, Kimberly; Wood, Spencer; Grodhaus, Michael

Subject: Fwd: [EXTERNAL] RE: Adopted Plan

Date: Thursday, September 16, 2021 1:38:02 AM

Attachments: Majority Report.pdf

#### Begin forwarded message:

From: Heather.Blessing@ohiohouse.gov

Date: September 16, 2021 at 01:20:32 EDT

To: "Madrid, Merle" <mmadrid@ohiosos.gov>

Cc: Paul.Disantis@ohiohouse.gov, Frank.Strigari@ohiosenate.gov

Subject: [EXTERNAL] RE: Adopted Plan

# \*\*\*\*Secretary of State Security Notice\*\*\*\* This e-mail is from an external source. Think before you click links or open attachments.

Merle,

Here's a clean copy of the Article XI, Section 8(C)(2) Statement adopted by the Commission.

Sincerely, Heather Blessing

\*\*\*

Heather N. Blessing, Esq.
Deputy Chief Legal Counsel, Office of the Speaker
Ohio House of Representatives
77 S. High Street Columbus,
14<sup>th</sup> Floor, Ohio 43215

Office: 614.466.9194 Mobile: 614.352.5819

Heather.Blessing@ohiohouse.gov

#### CONFIDENTIALITY NOTICE

The information contained in this e-mail is intended only for the use of the individual or entity to which it is addressed and it may contain information that is privileged, confidential, attorney work product and/or exempt from disclosure under applicable law. If the reader of this message is not the intended recipient (or the employee or agent responsible to deliver it to the intended recipient), you are hereby notified that any dissemination, distribution, or copying of this e-mail is prohibited. If you have received this e-mail in error, please notify the sender by return e-mail.

From: Blessing, Heather

Sent: Thursday, September 16, 2021 1:05 AM

To: 'mmadrid@OhioSOS.Gov' <mmadrid@OhioSOS.Gov>

Cc: Disantis, Paul < Paul. Disantis@ohiohouse.gov>; Frank Strigari < Frank. Strigari@ohiosenate.gov>

Subject: Adopted Plan

Dear Merle:

Please find attached:

```
<!--[if !supportLists]-->• <!--[endif]-->The files comprising General Assembly redistricting plan as adopted (and amended) by the Ohio Redistricting Commission.
```

<!--[if !supportLists]-->• <!--[endif]-->The Article XI, Section 8(C)(2) Statement adopted by the Commission

<!--[if !supportLists]-->• <!--[endif]-->Report submitted by minority members

Sincerely, Heather Blessing

\*\*\*

Heather N. Blessing, Esq.
Deputy Chief Legal Counsel, Office of the Speaker Ohio House of Representatives
77 S. High Street Columbus,
14<sup>th</sup> Floor, Ohio 43215
Office: 614.466.9194

Office: 614.466.9194 Mobile: 614.352.5819

Heather.Blessing@ohiohouse.gov

#### CONFIDENTIALITY NOTICE

The information contained in this e-mail is intended only for the use of the individual or entity to which it is addressed and it may contain information that is privileged, confidential, attorney work product and/or exempt from disclosure under applicable law. If the reader of this message is not the intended recipient (or the employee or agent responsible to deliver it to the intended recipient), you are hereby notified that any dissemination, distribution, or copying of this e-mail is prohibited. If you have received this e-mail in error, please notify the sender by return e-mail.

#### Article XI, Section 8(C)(2) STATEMENT

Pursuant to Article XI, Section 8(C)(2) of the Ohio Constitution, the Ohio Redistricting Commission issues the following statement:

The Commission determined that the statewide preferences of the voters of Ohio predominately favor Republican candidates.

The Commission considered statewide state and federal partisan general election results during the last ten years. There were sixteen such contests. When considering the results of each of those elections, the Commission determined that Republican candidates won thirteen out of sixteen of those elections resulting in a statewide proportion of voters favoring statewide Republican candidates of 81% and a statewide proportion of voters favoring statewide Democratic candidates of 19%. When considering the number of votes cast in each of those elections for Republican and Democratic candidates, the statewide proportion of voters favoring statewide Republican candidates is 55% and the statewide proportion of voters favoring statewide Democratic candidates is 45%. Thus, the statewide proportion of voters favoring statewide Republican candidates is between 55% and 81% and the statewide proportion of voters favoring statewide Democratic candidates is between 19% and 45%. The Commission obtained publicly available geographic data for statewide partisan elections in 2016, 2018, and 2020. Publicly available geographic data for those elections was not available for elections in 2012 and 2014. Using this data, the Commission adopted the final general assembly district plan, which contains [87] districts [(65.9%)] favoring Republican candidates and [45] districts [(34.1%)] favoring Democratic candidates out of a total of 132 districts. Accordingly, the statewide proportion of districts whose voters favor each political party corresponds closely to the statewide preferences of the voters of Ohio.

The final general assembly district plan adopted by the Commission complies with all of the mandatory requirements of Article XI, Sections 2, 3, 4, 5, and 7 of the Ohio Constitution. The Commission's attempt to meet the aspirational standards of Article XI, Section 6 of the Ohio Constitution did not result in any violation of the mandatory requirements of Article XI, Sections 2, 3, 4, 5, and 7 of the Ohio Constitution.

#### Kevin Conwell council MEMBER, WARD 9

**COMMITTEES:** Finance • Health & Human Services • Transportation

September 15, 2021

Frank LaRose, Ohio Secretary of State 22 North Fourth Street, 16<sup>th</sup> Floor Columbus, Ohio 43215

Dear State Representative Terrence Upchurch,

I am writing this letter in response to the Ohio Redistricting Commission's meeting held on Monday, Sept. 13, at Tri-C's Corporate College and the redistricting of current House District 10.

As result of the redrawn district maps, current House District 10 which includes Cleveland's Wards 7, 8.9, and 10 as well as the city of East Cleveland will be merging with the city of Cleveland Heights and the city of University Heights to become House District 19 and 20.

As a 20 year Cleveland Councilman, representing Ward 9, I see this as problematic.

This change will put residents, living in these Cleveland Wards and East Cleveland, at a competitive disadvantage as merging with Cleveland Heights and University Heights will alter the demographics of the district and spectrum of voting.

In essence, members of the Cleveland Heights and University Heights communities earn high wages and contend with a different set of issues as those living in Cleveland and East Cleveland where abject poverty is more prevalent. And because Cleveland Heights and University Heights historically turn out more voters than the communities that make up the current House District 10, representation for this new district will likely come from these areas and elected officials will focus more on the needs of those who put them in office.

With that, I am asking that you strongly consider keeping Ohio House District 10 intact.

Sincerely,

Councilman Kevin Conwell, Ward 9

evin Conwell

From: Strigari, Frank To: Grodhaus, Michael

Subject: [EXTERNAL] 2011 Final Plan

Date: Wednesday, August 25, 2021 2:48:24 PM Attachments: Final Plan As Amended - 9.30.11.pdf

#### \*\*\*\*Secretary of State Security Notice\*\*\*\* This e-mail is from an external source. Think before you click links or open attachments.

I anticipate it would look something like this, with some obvious changes.

Frank

FRANK M. STRIGARI Chief Legal Counsel Ohio Senate Statehouse, 1 Capitol Square Columbus, Ohio 43215 (614) 995-4868

Frank.Strigari@ohiosenate.gov

Confidentiality Notice: This message is intended for use only by the individual or entity to whom or which it is addressed and may contain information that is privileged, confidential and/or otherwise exempt from disclosure under applicable law. If the reader of this message is not the intended recipient, or the employee or agent responsible for delivering the message to the intended recipient, you are hereby notified that any dissemination, distribution or copying of this communication is strictly prohibited. If you have received this communication in error, please notify me immediately by telephone. Thank you.

# AN OHIO APPORTIONMENT PLAN FOR 2012-2022

Submitted by
Ray DiRossi & Heather Mann
Joint Secretaries to the
Ohio Apportionment Board

As Amended on September 28, 2011

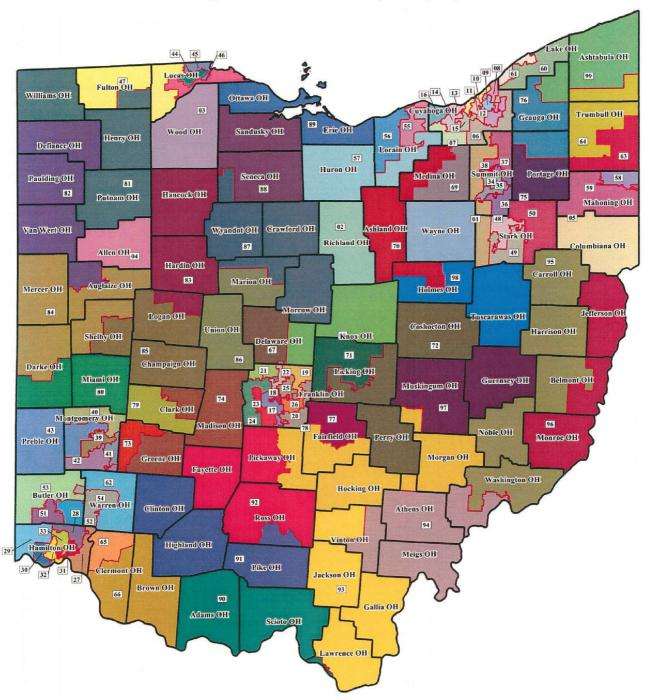
As Amended and Engrossed on September 30, 2011

## FINAL OHIO APPORTIONMENT PLAN AS AMENDED, ADOPTED AND ENGROSSED ON SEPTEMBER 30, 2011

#### **Table of Contents**

- I. Ohio House Districts Map (As Adopted)
- II. Ohio Senate Districts Map (As Adopted)
- III. House District Legal Definitions (As Adopted)
- IV. Senate District Legal Definitions (As Adopted)
- V. Statistical Information Ohio House Districts (As Adopted)
- VI. Statistical Information Ohio Senate Districts (As Adopted)
- VII. User Notes on Plan Geography

#### Map of Ohio House Districts (As Adopted)



#### 11 21 23 Williams OH Ottawa OH Sandusky OH Wood OH Henry OH Trumbull OH 02 Defiance OH 32 13 26 Huron OH Medina OH 18 Paulding OH 01 28 Mahoning OH Putnam OH Hancock OH 22 29 Wyandot OH Wayne OH Van Wert OH Stark OH Richland OH Hardin OH Auglitze OH Holmes OH Marion OH Mercer OH Morrow OH Tuscarawas OH Logan OH 31 Union OH Coshocton OH Delaware OH 19 Darke OH Champaign OH **Micking OH** 20 Miami OH Clark OH 115 Preble OH 05 Fairfield OH Greene OH Pickaway OH Perry OH Morgan OH 07 Washington/OH Butler OH 04 Highland OH 14 Adams OH

**Map of Ohio Senate Districts (As Adopted)** 

### FINAL OHIO APPORTIONMENT PLAN AS AMENDED, ADOPTED AND ENGROSSED ON SEPTEMBER 30, 2011

#### HOUSE DISTRICT LEGAL DEFINITIONS

#### **HOUSE DISTRICT 1**

WAYNE COUNTY

**HOUSE DISTRICT 2** 

RICHLAND COUNTY

**HOUSE DISTRICT 3** 

**WOOD COUNTY** 

**HOUSE DISTRICT 4** 

ALLEN COUNTY

**HOUSE DISTRICT 5** 

**COLUMBIANA COUNTY** 

#### **HOUSE DISTRICT 6**

#### CUYAHOGA COUNTY (part)

Bentleyville Village

Brecksville City

**Broadview Heights City** 

Chagrin Falls Township

Chagrin Falls Village

Gates Mills Village

Glenwillow Village

Highland Heights City

Hunting Valley Village

Training variety vinage

Independence City

Lyndhurst City

Mayfield Village

Moreland Hills Village

Oakwood Village

Seven Hills City

Solon City

Valley View Village

Walton Hills Village

#### **HOUSE DISTRICT 7**

### CUYAHOGA COUNTY (part)

Berea City

North Royalton City

Olmsted Falls City

Olmsted Township

Strongsville City

### **HOUSE DISTRICT 8**

### CUYAHOGA COUNTY (part)

**Beachwood City** 

Cleveland City (part)

Ward 10 (part)

Precincts H, P, Q, R, S, T

East Cleveland City

**Euclid City** 

Richmond Heights City

South Euclid City

Woodmere Village

#### **HOUSE DISTRICT 9**

### CUYAHOGA COUNTY (part)

Cleveland City (part)

Ward 2 (part)

Precincts G, H, I, J, K, L, M, N, O, P, Q, R, S

Ward 4

Cleveland Heights City

Shaker Heights City

University Heights City

### **HOUSE DISTRICT 10**

### CUYAHOGA COUNTY (part)

Bratenahl Village

Cleveland City (part)

Ward 3, 8, 9, 11, 14

Ward 10 (part)

Precincts A, B, C, D, E, F, G, I, J, K, L, M, N, O

#### **HOUSE DISTRICT 11**

```
CUYAHOGA COUNTY (part)
Cleveland City (part)
Ward 5, 6, 7, 12,
Ward 2 (part)
Precincts A, B, C, D, E, F
Garfield Heights City
Newburgh Heights Village
```

### **HOUSE DISTRICT 12**

```
CUYAHOGA COUNTY (part)

Bedford City

Bedford Heights City

Cleveland City (part)

Ward 1

Highland Hills Village

Maple Heights City

Mayfield Heights City

North Randall Village

Orange Village

Pepper Pike City

Warrensville Heights City
```

#### **HOUSE DISTRICT 13**

```
CUYAHOGA COUNTY (part)
Cleveland (part)
Wards 16, 17
Ward 15 (part)
Precincts D, E, F, G, H, I, J, K, L, M, N, O, P, Q
Lakewood City
Linndale Village
```

### **HOUSE DISTRICT 14**

```
CUYAHOGA COUNTY (part)
Brooklyn City
Brook Park City
Cleveland City (part)
Wards 18, 19
Middleburg Heights City
Parma Heights City
```

#### **HOUSE DISTRICT 15**

```
CUYAHOGA COUNTY (part)
      Brooklyn Heights Village
      Cleveland City
             Ward 13
             Ward 15 (part)
                    Precincts A, B, C
      Cuyahoga Heights Village
      Parma City
HOUSE DISTRICT 16
CUYAHOGA COUNTY (part)
      Bay Village City
      Fairview Park City
      North Olmsted City
      Rocky River City
      Westlake City
HOUSE DISTRICT 17
FRANKLIN COUNTY (part)
      Columbus City (part)
             Wards 10, 11, 29, 32, 36, 37, 49, 57, 58
             Ward 31 (part)
                    Precincts B, C, D, E
             Ward 50 (part)
                    Precinct C (part)
                           Noncontiguous portion adjoining Hamilton Township Precinct A
             Ward 79 (part)
                    Precinct D
                           All portions except the noncontiguous portions adjoining
                           Columbus City Precinct 79-C
      Franklin Township (part)
             Precincts A, B, C, E, F
             Precinct D (part)
                    All portions except the noncontiguous portion adjoining Columbus City
                    Precinct 37-E
      Hamilton Township (part)
             Precinct A (part)
```

Two noncontiguous portions circumscribed by Columbus City Precinct

49-H Precinct B (part)

Two noncontiguous portions circumscribed by Columbus City Precinct Noncontiguous portion adjoining to Grove City Precinct 3-G Marblecliff Village Valleyview Village HOUSE DISTRICT 18 FRANKLIN COUNTY (part) **Bexley City** Clinton Township (part) Precinct C (part) All portions except four portions circumscribed by Columbus City Precinct 15-A and two portions adjoining Upper Arlington City Precinct 3-C Columbus City (part) Wards 1, 2, 8, 9, 12, 14, 16, 33, 38, 39, 40, 41, 55 Ward 31 (part) Precinct A Grandview Heights City **HOUSE DISTRICT 19** FRANKLIN COUNTY (part) Blendon Township (part) Precincts A, B, D, E, F Precinct C (part) Noncontiguous portions adjoining Minerva Park Village Noncontiguous portions adjoining Columbus City Precinct 66-F Columbus (part) Ward 73, 82 Ward 81 (part) Precincts B, C Gahanna City Jefferson Township (part) Precinct A (part) All noncontiguous portions circumscribed by Gahanna City Mifflin Township (part) Precinct A (part) Noncontiguous portion adjoining Columbus City Precinct 26-B Minerva Park Village New Albany City Plain Township Sharon Township (part) Precinct A (part)

Portions adjoining Westerville City Precinct 4-A

Westerville City

### **HOUSE DISTRICT 20**

FRANKLIN COUNTY (part)

Canal Winchester City

Columbus City (part)

Ward 46, 86

Ward 45 (part)

Precincts E, G, I, J, L

**Groveport City** 

Hamilton Township (part)

Precinct C

Precinct A (part)

All portions except the two noncontiguous portions circumscribed by

Columbus City Ward 49-H

Precinct B (part)

All portions except the two noncontiguous portions circumscribed by

Columbus City Precinct 49-E and noncontiguous portion adjacent to

Grove City Precinct 3-G

Jefferson Township (part)

Precincts B, C, D, E, F, G

Precinct A (part)

Portion not circumscribed by Gahanna City

Lithopolis Village

Lockbourne Village

Madison Township (part)

Precincts A, B, E

Precinct C (part)

Noncontiguous portion adjoining Obetz Village

Obetz Village

Pickerington City

Reynoldsburg City

Truro Township (part)

Precinct A (part)

All portions except the noncontiguous portion circumscribed by Columbus

City Ward 84

Whitehall City

#### **HOUSE DISTRICT 21**

FRANKLIN COUNTY (part)

Worthington City

**Dublin City** 

Columbus City (part)

Wards 60, 64, 65, 69, 72, 74

Norwich Township (part)

Precinct C (part)

Noncontiguous portion circumscribed by Columbus City Precinct 69-D

Perry Township (part)

Precinct A, B, D

Precinct C (part)

Noncontiguous portion adjoining Columbus City Precinct 60-F

Noncontiguous portion adjoining Columbus City Precinct 64-A

Noncontiguous portions circumscribed by or adjoining Columbus City

Precinct 60-G

Riverlea Village

Sharon Township (part)

Precinct A (part)

Noncontiguous portion adjoining Perry Township Precinct D

Westernmost noncontiguous portion adjoining the Franklin-Delaware

County border

Noncontiguous portion adjoining Sharon Township Precinct B

Precinct B (part)

Noncontiguous portions circumscribed by Worthington City Precinct 1-C

Noncontiguous portion adjoining Columbus City Precinct 72-D

Northernmost noncontiguous portion

Washington Township (part)

Precinct A (part)

All noncontiguous pieces circumscribed by or adjoining Dublin City

All noncontiguous pieces circumscribed by Columbus City Precinct 69-I

### **HOUSE DISTRICT 22**

FRANKLIN COUNTY (part)

Blendon Township (part)

Precinct C (part)

Noncontiguous portion circumscribed by Columbus City Ward 66

Noncontiguous portion adjoining Columbus City Precinct 52-F

Clinton Township (part)

Precinct A (part)

All portions except noncontiguous portion adjoining Clinton Township

Precinct B

Precinct C (part)

### FINAL OHIO APPORTIONMENT PLAN As Amended, Adopted And Engrossed on September 30, 2011

```
Four portions circumscribed by Columbus City Precinct 15-A
                     Two portions adjoining Upper Arlington City Precinct 3-C
       Columbus City
              Wards 15, 19, 20, 30, 42, 43, 52, 53, 61, 66, 70, 71, 80
              Ward 22 (part)
                     Precinct D, E, F
              Ward 59 (part)
                     Precinct A, B, D, E
                     Precinct C (part)
                            All portions contiguous to Columbus City Precinct 70-D
       Perry Township (part)
              Precinct C (part)
                     Two portions circumscribed by Columbus City Precinct 59-C
       Sharon Township (part)
              Precinct A (part)
                     Portions either circumscribed by or adjoining the border of Columbus City
                     Ward 71 except the portion adjoining Sharon Township Precinct B
                     Portions circumscribed by Columbus City Ward 61
HOUSE DISTRICT 23
FRANKLIN COUNTY (part)
       Columbus City (part)
              Wards 67, 75, 76, 78, 87
              Ward 79 (part)
                     Precincts A, B, C
                            Precinct D (part)
                                   Noncontiguous portions adjoining Columbus City Precinct
                                   79-C
                                   Noncontiguous portions circumscribed by Grove City
                                   Precinct 4-B
       Franklin Township (part)
              Precinct D (part)
                     Noncontiguous portion adjoining Columbus City Precinct 37-E
       Grove City
       Hilliard City (part)
              Ward 4 (part)
                     Precincts C, D
       Jackson Township
       Norwich Township (part)
              Precinct A (part)
                     Noncontiguous portions adjoining or circumscribed by Columbus City
                     Ward 75
       Prairie Township (part)
              Precincts D, F, G, H, I, J
```

Precinct B (part)

Noncontiguous portion circumscribed by Columbus City Precinct 79-C

Precinct C (part)

All portions except noncontiguous portion adjoining Brown Township

Precinct A

Precinct K (part)

Noncontiguous portion adjoining Columbus City Precinct 67-B

Urbancrest

#### **HOUSE DISTRICT 24**

FRANKLIN COUNTY (part)

Brown Township

Columbus City (part)

Ward 21, 63, 77

Ward 22 (part)

Precincts A, B, C, G

Franklin Township (part)

Precinct C (part)

Two noncontiguous portions circumscribed by Columbus City Precinct

77-A

Harrisburg Village

Hilliard City (part)

Wards 1, 2, 3

Ward 4 (part)

Precincts A, B, E, F, G

Norwich Township (part)

Precincts B, D

Precinct A (part)

All portions except noncontiguous portions adjoining or circumscribed by Columbus City Ward 75

Precinct C (part)

All portions except the noncontiguous portion circumscribed by Columbus City Ward 69

Perry Township (part)

Precinct C (part)

Two noncontiguous portions adjoining Upper Arlington City Precinct 6-F Noncontiguous portion circumscribed by Columbus City Precinct 63-G Northernmost noncontiguous portion adjoining Columbus City Precinct 59-C

Westernmost noncontiguous portion adjoining Columbus City Precinct 60-D

Noncontiguous portion adjoining Columbus City Precinct 77-C

Pleasant Township

Prairie Township (part)

Precinct A, E, L, M

Precinct B (part)

All portions except the noncontiguous portion circumscribed by Columbus City Precinct 79-C

Precinct C (part)

Portion adjoining Brown Township Precinct A

Precinct K (part)

All portions except the noncontiguous portion adjoining Columbus City Precinct 67-B

Sharon Township (part)

Precinct B (part)

Noncontiguous portion adjoining Columbus City Precinct 59-C

Upper Arlington City

Washington Township (part)

Precinct A (part)

Two noncontiguous portions adjoining Brown Township Precinct B

Noncontiguous portion adjoining Hilliard City Precinct 2-E

Noncontiguous portion adjoining Columbus City Precinct 69-J

#### **HOUSE DISTRICT 25**

### FRANKLIN COUNTY (part)

Blendon Township (part)

Precinct C (part)

Three noncontiguous portions circumscribed or adjoining Columbus City

Ward 62

Three noncontiguous portions on the shared border of Columbus City

Precinct 81-D and Columbus City Precinct 56-A

Noncontiguous portion adjoining Columbus City Precinct 54-F

Clinton Township (part)

Precinct B

Precinct A (part)

Noncontiguous portion adjoining Clinton Township Precinct B

Columbus City (part)

Wards 6, 7, 13, 17, 18, 23, 24, 25, 26, 27, 54, 56, 62, 83

Ward 81 (part)

Precincts A, D, E

Mifflin Township (part)

Precinct B

Precinct A

All portions except noncontiguous portion adjoining Gahanna City

Sharon Township (part)

Precinct A (part)

Portion circumscribed by Columbus City Ward 54

#### **HOUSE DISTRICT 26**

```
FRANKLIN COUNTY (part)
       Brice Village
       Columbus City (part)
              Wards 3, 4, 5, 28, 34, 35, 44, 47, 48, 51, 68, 84, 85
              Ward 45 (part)
                     Precincts A, B, C, D, F, H, K
              Ward 50 (part)
                     Precincts A, B, D
                     Precinct C (part)
                            Noncontiguous portion adjoining Columbus City Precinct 50-D
       Madison Township (part)
              Precincts D, G, F, H
              Precincts C
                     All portions except noncontiguous portion adjoining Obetz Village
       Truro Township (part)
              Precinct B
              Precinct A (part)
                     Noncontiguous portion circumscribed by Columbus City Ward 84
```

### **HOUSE DISTRICT 27**

### HAMILTON COUNTY (part)

Anderson Township

Cincinnati City (part)

Wards 1, 5

Columbia Township (part)

Precincts G, H

Fairfax Village

**Loveland City** 

Mariemont Village

Milford City

Newtown Village

Symmes Township

Terrace Park Village

The Village of Indian Hill City

#### **HOUSE DISTRICT 28**

```
HAMILTON COUNTY (part)
       Blue Ash City
       Deer Park City
       Evandale Village
       Fairfield City
       Forest Park City
       Glendale Village
       Greenhills Village
       Madeira City
       Montgomery City
       Reading City
       Sharonville City
       Springdale City
       Springfield Township (part)
              Precincts Aa, D, T
       Sycamore Township (part)
              Precincts B, C, D, E, F, G, H, I, J, K, L, M, N, O, P
```

### **HOUSE DISTRICT 29**

```
HAMILTON COUNTY (part)
Addyston Village
Cincinnati City (part)
Wards 19, 20
Cleves Village
Colerain Township
Crosby Township
Harrison City
Harrison Township
Miami Township
North Bend Village
Whitewater Township
```

### **HOUSE DISTRICT 30**

```
HAMILTON COUNTY (part)
Cheviot City
Delhi Township
Green Township
Cincinnati (part)
Ward 25 (part)
Precincts C, D, E, F, H, I, K, L, M, N, O
```

#### **HOUSE DISTRICT 31**

### HAMILTON COUNTY (part)

Amberly Village

Cincinnati City (part)

Wards 2, 3, 4, 9, 11, 12, 15

Columbia Township (part)

Precincts A, B, C, D, E, F, L

Norwood City

Silverton Village

St. Bernard Village

#### **HOUSE DISTRICT 32**

### HAMILTON COUNTY (part)

Cincinnati City (part)

Wards 6, 8, 10, 16, 17, 18, 21, 22, 23, 26

Ward 25 (part)

Precincts A, B, G, J

Mt. Healthy City

North College Hill City

Springfield Township (part)

Precinct K

#### **HOUSE DISTRICT 33**

### HAMILTON COUNTY (part)

Arlington Heights Village

Cincinnati City (part)

Wards 7, 13, 14, 24,

Elmwood Place Village

Golf Manor Village

Lincoln Heights Village

Lockland Village

Springfield Township (part)

Precincts A, B, C, E, F, G, H, I, J, L, M, N, O, P, Q, R, S, U, V, W, X, Y, Z, Bb

Sycamore Township (part)

Precinct A

Woodlawn Village

**Wyoming City** 

### FINAL OHIO APPORTIONMENT PLAN As Amended, Adopted And Engrossed on September 30, 2011

#### **HOUSE DISTRICT 34**

```
SUMMIT COUNTY (part)
       Akron City (part)
             Wards 1, 3, 4, 5, 8
             Ward 2 (part)
                     Precincts A, B, E, G, I, J, K, L
       Bath Township (part)
             Precinct H (part)
                     Noncontiguous portion of Bath Township, Precinct H adjoining both
                     Fairlawn Ward 5-A and Fairlawn Ward 6-A
             Precinct K (part)
                     Noncontiguous portion of Bath Township, Precinct K on the shared border
                     of Akron Ward 8-J and Akron Ward 8-O
                     Noncontiguous portions of Bath Township Precinct K adjoining the
                     northern border of Fairlawn Ward 6-A
       Cuyahoga Falls (part)
             Ward 8 (part)
                     Precinct B (part)
                            Noncontiguous portion of Cuyahoga Falls, Ward 8-B
                            circumscribed by Akron Ward 8-T
                            Noncontiguous portions of Cuyahoga Falls Ward 8-B on the
                            shared border of Akron Ward 8-O and Akron Ward 8-T
                            Noncontiguous portion of Cuyahoga Falls Ward 8-B circumscribed
                            by Akron Ward 1-F
HOUSE DISTRICT 35
```

```
SUMMIT COUNTY (part)
       Akron City (part)
              Wards 6, 7, 9, 10
              Ward 2 (part)
                     Precincts C, D, F, H
       Barberton City
       Coventry Township (part)
              Precinct A (part)
                     Noncontiguous portions of Coventry Township Precinct A circumscribed
                     by Akron City Ward 7-N
                     Noncontiguous portion adjoining the southern border of Akron City Ward
                     7-C
              Precinct F (part)
                     Noncontiguous portion of Coventry Township Precinct F adjoining the
                     southern border of Akron City Ward 7-K
              Precinct G (part)
```

Noncontiguous portion of Coventry Township Precinct G surrounded by Akron City Ward 7-N

Precinct H (part)

Noncontiguous portion of Coventry Township Precinct H that shares a border with Barberton City Ward 1-A

Springfield Township (part)

Precinct A (part)

All portions of Springfield Township Precinct A except for the portion that adjoins Springfield Township Precinct L

### **HOUSE DISTRICT 36**

```
SUMMIT COUNTY (part)
```

Coventry Township (part)

Precincts B, C, D, E, I, J

Precinct F (part)

Noncontiguous portion adjoining Coventry Township Precinct

C

Precinct G (part)

Noncontiguous portion adjoining Coventry Township Precinct

D

Precinct H (part)

Noncontiguous portion adjoining Coventry Township Precinct I

Precinct A (part)

Noncontiguous portion adjoining Akron City Ward 7-M

Noncontiguous portion adjoining Coventry Township Precinct J

Cuyahoga Falls (part)

Wards 1, 2, 3, 4, 5, 6, 7

Ward 8 (part)

Precinct B (part)

Noncontiguous portion adjoining Cuyahoga Falls City Ward 3

Green City

Lakemore Village

Mogadore Village

Springfield Township (part)

Precincts B, C, D, E, F, G, H, I, J, K, L, M, N

Precinct A (part)

Noncontiguous portion that adjoins Springfield Township Precinct L

Tallmadge City

#### **HOUSE DISTRICT 37**

```
SUMMIT COUNTY (part)
       Cuyahoga Falls (part)
             Ward 8 (part)
                     Precincts A, C, D, E, F
                     Precinct B (part)
                           Noncontiguous portion that adjoins Cuyahoga Falls City Ward 8-C
       Hudson City
       Macedonia City
       Munroe Falls City
       Northfield Center Township
       Northfield Village
       Reminderville Village
       Silver Lake Village
       Stow City
       Twinsburg City
       Twinsburg Township
HOUSE DISTRICT 38
STARK COUNTY (part)
       Beach City Village
       Brewster Village
       Canal Fulton City
       Lawrence Township
       Massillon City (part)
             Ward 6
       Sugar Creek Township
       Tuscarawas Township (part)
             All portions except for any noncontiguous portions circumscribed by Massillon
             City
       Wilmot Village
SUMMIT COUNTY (part)
       Bath Township (part)
             Precincts A, B, C, D, E, F, G, I, J
             Precinct H (part)
                     Portion adjoining Copley Township Precinct O
                     Noncontiguous portion adjoining Fairlawn City Ward 5-A and Bath
                    Township Precinct K
             Precinct K (part)
                     Noncontiguous portions adjoining Bath Township Precinct A
                     Noncontiguous portion that adjoins shared border of Fairlawn City Ward
                     5-A and Akron City Ward 8-J
```

```
Boston Heights Village
       Boston Township
       Clinton Village
       Copley Township
       Fairlawn City
       New Franklin City
       Norton City
       Peninsula Village
       Richfield Township
       Richfield Village
       Sagamore Hills Township
HOUSE DISTRICT 39
MONTGOMERY COUNTY (part)
       Dayton City (part)
              Wards 1, 4, 5, 6, 7, 8, 10, 11, 12, 13, 14, 15, 16, 17, 18, 19, 21, 22,
       Jefferson Township
       Trotwood City (part)
              Ward 4 (part)
                     Precinct B (part)
                            Noncontiguous portion adjoining Dayton City Ward 15-B
                     Precinct C (part)
                            Noncontiguous portion adjoining Dayton City Ward 15-B
HOUSE DISTRICT 40
MONTGOMERY COUNTY (part)
       Butler Township
       Clayton City (part)
              Ward 1 (part)
                     Precincts A, C
                     Precinct B (part)
                            Noncontiguous portion adjoining Clay Township Precinct B
       Clay Township (part)
              Precincts A, C,
              Precinct B (part)
                     Portions contiguous to Clayton City
       Dayton City (part)
              Ward 2
              Ward 3 (part)
                     Precincts A, C, E, G, H, I, J, K, L
                     Precinct B (part)
                            Noncontiguous portion circumscribed by Butler City and Vandalia
                            City
```

**Englewood City** Harrison Township (part) Precinct C (part) Portion adjoining Huber Heights **Huber Heights City** Phillipsburg Village Riverside City (part) Precincts B, E, F, K, M **Union City** Vandalia City Verona Village Wayne Township

### **HOUSE DISTRICT 41**

MONTGOMERY COUNTY (part)

Centerville City

Dayton City (part)

Ward 9, 20

**Kettering City** 

Oakwood City

Riverside City (part)

Precincts A, C, D, G, H, I, J, L, Paige Manor

#### **HOUSE DISTRICT 42**

MONTGOMERY COUNTY (part)

Carlisle Village

German Township

Germantown City

Miamisburg City

Miami Township

Moraine City

Springboro City

Washington Township

West Carrollton City

#### **HOUSE DISTRICT 43**

PREBLE COUNTY

MONTGOMERY COUNTY (part)

**Brookville City** 

Clayton City (part)

Ward 2, 3

Ward 1 (part)

```
Precinct D
                     Precinct B (part)
                            Noncontiguous portion adjoining Clayton City Precinct 1-D
       Dayton City (part)
              Ward 3 (part)
                     Precinct D, F
                     Precinct B (part)
                            Noncontiguous portion adjoining Harrison Township
       Farmersville Village
       Harrison Township (part)
              Precincts A, B, D, E, F, G, H, I, J, K, L, M, N
              Precinct C (part)
                     Noncontiguous portion adjoining Dayton City Precinct 3-D
       Jackson Township
       New Lebanon Village
       Perry Township
       Trotwood City (part)
              Ward 1, 2, 3
              Ward 4 (part)
                     Precinct A
                     Precinct B (part)
                            Noncontiguous portion adjoining Trotwood City Precinct 4-A
                     Precinct C (part)
                            Noncontiguous portion adjoining Trotwood City Precinct 4-A
                            Noncontiguous Portion adjoining Trotwood City Precinct 2-A
HOUSE DISTRICT 44
LUCAS COUNTY (part)
       Toledo City (part)
              Wards 2, 4, 5, 6, 8, 10, 12, 13, 14, 15
              Ward 7 (part)
                     Precincts B, H
HOUSE DISTRICT 45
LUCAS COUNTY (part)
       Toledo City (part)
              Wards 1, 3, 9, 11, 19, 20, 21, 22, 23
       Sylvania Township (part)
              Precinct B (part)
                     Noncontiguous portion circumscribed by Toledo City Ward 23
       Washington Township
```

#### **HOUSE DISTRICT 46**

```
LUCAS COUNTY (part)
Harbor View Village
Holland Village
Jerusalem Township
Maumee City
Oregon Township
Springfield Township
Toledo City (part)
Wards 16, 17, 18, 24
Ward 7 (part)
Precincts A, C, D, E, F, G, I
```

### **HOUSE DISTRICT 47**

### FULTON COUNTY (part)

Amboy Township

Archbold Village

Chesterfield Township

Clinton Township

Dover Township

Fayette Village

Franklin Township

Fulton Township (part)

All portions except the noncontiguous portions circumscribed by Swanton Village

German Township

Gorham Township

Lyons Township

Metamora Village

Pike Township

Royalton Township

Wauseon City

### LUCAS COUNTY (part)

Berkey Village

Harding Township

Monclova Township

Ottawa Hills Village

Providence Township

Richfield Township

Spencer Township

Swanton Township

Swanton Village

Sylvania City

Sylvania Township (part)

All portions except for noncontiguous portion of Precinct B circumscribed by Toledo City Ward 23

Waterville City

Waterville Township

Whitehouse Village

### **HOUSE DISTRICT 48**

### STARK COUNTY (part)

Bethlehem Township (part)

Precinct 1

Canton Township (part)

Precinct 3, 12

Hills and Dales Village

Jackson Township

Myers Lake Village

Navarre Village

North Canton City

Perry Township (part)

Precincts 1, 2, 5, 6, 7, 8, 9, 10, 11, 12, 13, 14, 15, 16, 17, 18, 19, 20, 21, 22, 23, 24, 25, 26, 27, 29, 30, 31

Precinct 3 (part)

All portions except the noncontiguous portions circumscribed by Massillon City Precinct 1-A

Precinct 4 (part)

All portions except the noncontiguous portions circumscribed by Massillon City Precinct 4-D and the noncontiguous portion adjoining Tuscarawas Township

Precinct 28 (part)

All portions except the noncontiguous portions circumscribed by Massillon City Precinct 4-D and the noncontiguous portion adjoining Massillon City Precinct 4-C that does not adjoin Perry Township Precinct 2

Plain Township (part)

Precincts 3, 6, 8, 10, 11, 12, 14, 15, 16, 18, 22, 24, 25, 26, 27, 31, 32, 33, 34 Precinct 5 (part)

Noncontiguous portions adjoining Plain Township Precinct 13 Noncontiguous portion adjoining Plain Township Precinct 34

Precinct 7 (part)

Noncontiguous portion adjoining Plain Township Precinct 6

Precinct 13 (part)

Noncontiguous portion adjoining Plain Township Precinct 33

Precinct 28 (part)

Two southernmost noncontiguous portions

Precinct 29 (part)

Noncontiguous portion adjoining Plain Township Precinct 5

Precinct 35 (part)

Noncontiguous portions adjoining or circumscribed by North Canton City Precinct 2-A

#### **HOUSE DISTRICT 49**

STARK COUNTY (part)

Bethlehem Township (part)

Precincts 2, 3, 4

**Canton City** 

Canton Township (part)

Precincts 1, 2, 4, 5, 6, 7, 8, 9, 10, 11, 13

East Sparta Village

Massillon City (part)

Wards 1, 2, 3, 4, 5

Osnaburg Township (part)

Precinct 4 (part)

Noncontiguous portion circumscribed by Canton City Precinct 4-A

Perry Township (part)

Precinct 3 (part)

Noncontiguous portion circumscribed by Massillon City Precinct 1-A

Precinct 4 (part)

Noncontiguous portions circumscribed by Massillon City Precinct 4-D and the noncontiguous portion adjoining Tuscarawas Township

Precinct 28 (part)

The noncontiguous portions circumscribed by Massillon City Precinct 4-D and the noncontiguous portion adjoining Massillon City Precinct 4-C that does not adjoin Perry Township Precinct 2

Pike Township

Plain Township (part)

Precincts 1, 2

Precinct 5 (part)

All portions except the noncontiguous portions adjoining the westernmost portion of Plain Township Precinct 13 and the noncontiguous portion adjoining Plain Township Precinct 34

Precinct 7 (part)

Westernmost noncontiguous portion

Precinct 13 (part)

All portions except the noncontiguous portion adjoining Plain Township Precinct 33

Precinct 29 (part)

All portions except the noncontiguous portion adjoining Plain Township Precinct 5

Tuscarawas Township (part)

The noncontiguous portions circumscribed by Massillon City

#### **HOUSE DISTRICT 50**

STARK COUNTY (part)

Alliance City

East Canton Village

Hartville Village

Lake Township

Lexington Township

Limaville Village

Louisville City

Magnolia Village

Marlboro Township

Minerva Village

Nimishillen Township

Osnaburg Township (part)

Precincts 1, 2, 3, 5,

Precinct 4 (part)

All portions except noncontiguous portion circumscribed by Canton City

Precinct 4-A

Paris Township

Plain Township (part)

Precincts 4, 9, 17, 19, 20, 21, 23, 30, 36

Precinct 28 (part)

Northernmost noncontiguous portion

Precinct 35 (part)

All portions except the noncontiguous portions adjoining or circumscribed

by North Canton City Precinct 2-A

Sandy Township

Washington Township

Waynesburg Village

#### **HOUSE DISTRICT 51**

### **BUTLER COUNTY (part)**

Fairfield City

Fairfield Township (part)

Precinct 1 (part)

Noncontiguous portion adjoining Hamilton City Ham2wd3

Precinct 14

**Hamilton City** 

Hanover Township (part)

Precinct 2 (part)

Noncontiguous portions circumscribed by Hamilton City Precinct 7 (part) Noncontiguous portion circumscribed by Hamilton City Noncontiguous portion adjoining Ross Township Precinct 4 Ross Township St. Clair Township (part) Precinct 3 Precinct 4 (part) Noncontiguous portion circumscribed by Hamilton City **HOUSE DISTRICT 52 BUTLER COUNTY (part)** Fairfield Township (part) Precincts 2, 3, 4, 5, 6, 7, 8, 9, 10, 11, 12, 13, 15, 16, 17, 18 19 Precincts 1 (part) Noncontiguous portion adjoining Fairfield Township Precinct 15 Liberty Township Sharonville City West Chester Township **HOUSE DISTRICT 53 BUTLER COUNTY (part)** College Corner Village Hanover Township (part) Precincts 1, 3, 4, 5, 6, 8, 9, 10 Precinct 2 (part) All portions except the noncontiguous portions circumscribed by Hamilton City Precinct 7 (part) All portions except the noncontiguous portion circumscribed by Hamilton City and the noncontiguous portion adjoining Ross Township Precinct 4 Jacksonburg Village Lemon Township Madison Township Middletown City Wards 1, 3 Ward 2 (part) Precincts Midd2wd2, Midd3wd2, Midd6wd2, Midd7wd2 Milford Township Millville Village

Monroe City Morgan Township New Miami Village

```
Oxford City
      Oxford Township
      Reily Township
      Seven Mile Village
      Somerville Village
      St. Clair Township (part)
             Precincts 2, 6, 8
             Precinct 4 (part)
                    All portions except the noncontiguous portion circumscribed by Hamilton
                    City
      Trenton City
      Wayne Township
HOUSE DISTRICT 54
BUTLER COUNTY (part)
      Middletown City (part)
             Ward 4
             Ward 2 (part)
                    Precincts Midd1wd2, Midd4wd2, Midd5wd2, Midd8wd2
WARREN COUNTY (part)
      Deerfield Township
      Lebanon City
      Mason City
      Monroe City
      Turtlecreek Township
      Union Township (part)
             Precinct 0085 Union-T-W (part)
                    Noncontiguous portion adjoining Turtlecreek Township Precinct 0073 Tc-
                    Two noncontiguous portions circumscribed by Lebanon City Precinct
                    0019 Leb-C-Sw
HOUSE DISTRICT 55
LORAIN COUNTY (part)
      Avon Lake City
      Carlisle Township
      Eaton Township (part)
             Precinct 4 (part)
                    Noncontiguous portion circumscribed by Grafton Village
      Elyria City
      Elyria Township
      Grafton Township (part)
```

Precinct 1

Noncontiguous portion adjoining Carlisle Township

Grafton Village

North Ridgeville (part)

Wards 1, 2

Ward 3 (part)

Precincts B, E

Sheffield Village

#### **HOUSE DISTRICT 56**

### LORAIN COUNTY (part)

Amherst City

Amherst Township

**Brighton Township** 

Brownhelm Township

Camden Township

Henrietta Township

Kipton Village

Lorain City

New Russia Township

Oberlin City

Pittsfield Township

Sheffield Lake City

Sheffield Township

South Amherst Village

Vermillion City

#### **HOUSE DISTRICT 57**

#### **HURON COUNTY**

#### LORAIN COUNTY (part)

**Avon City** 

Columbia Township

Eaton Township (part)

Precincts 1, 2, 3, 5

Precinct 4 (part)

Noncontiguous portion adjoining Eaton Township Precinct 5

Grafton Township (part)

Precinct 2

Precinct 1 (part)

Noncontiguous portion adjoining Grafton Township Precinct 2

**Huntington Township** 

LaGrange Township

LaGrange Village

North Ridgeville City (part)

Ward 4

Ward 3 (part)

Precincts A, C, D

Penfield Township

Rochester Township

Rochester Village

Wellington Township

Wellington Village

#### **HOUSE DISTRICT 58**

### MAHONING COUNTY (part)

Austintown Township (part)

Precincts 1, 2, 3, 4, 6, 7, 8, 9, 10, 11, 12, 13, 14, 15, 17, 18, 19, 20, 21, 22, 24, 25,

26, 28, 29, 30, 31, 32, 33, 34, 35, 36, 37, 38, 39, 40

Campbell City

Coitsville Township

Lowellville Village

Struthers City

Youngstown City

#### **HOUSE DISTRICT 59**

### MAHONING COUNTY (part)

Alliance City

Austintown Township (part)

Precincts 5, 16, 23, 27

Beaver Township

Beloit Village

Berlin Township

Boardman Township

Canfield City

Canfield Township

Columbiana City

Craig Beach Village

Ellsworth Township

Goshen Township

Green Township

Jackson Township

Milton Township

New Middletown Village

Poland Township

Poland Village

Salem City Sebring Village Smith Township Springfield Township Washingtonville Village

#### **HOUSE DISTRICT 60**

```
LAKE COUNTY (part)
       Eastlake City
       Fairport Harbor village
       Grand River Village
       Lakeline Village
       Mentor City (part)
              Ward 4
       Mentor-on-the-Lake City
       Painesville City
       Painesville Township (part)
              Precinct J
              Precinct D (part)
                     Noncontiguous portion circumscribed by Painesville Precinct 2b
       Timberlake Village
       Wickliffe City
       Willoughby City
```

### **HOUSE DISTRICT 61**

Willowick City

```
LAKE COUNTY (part)
       Concord Township
       Kirtland City
       Kirtland Hills Village
       Leroy Township
       Madison Township
       Madison Village
       Mentor City (part)
              Wards 1, 2, 3
       North Perry Village
       Painesville Township (part)
              Precincts A, B, C, E, K, F, G, H, I
              Precinct D (part)
                     All portions except noncontiguous portion circumscribed by Painesville
                     City Precinct 2b
       Perry Township
       Perry Village
```

Waite Hill Village Willoughby Hills City

### **HOUSE DISTRICT 62**

### WARREN COUNTY (part)

Blanchester Village

Butlerville Village

Carlisle Village

Clear Creek Township

Corwin Village

Franklin City

Franklin Township

Hamilton Township

Harlan Township

Harveysburg Village

**Loveland City** 

Mainville Village

Massie Township

Middletown City

Morrow Village

Pleasant Plain Village

Salem Township

South Lebanon Village

Springboro City

Union Township (part)

Precinct 0077 Union-T-E

Precinct 0085 Union-T-W (part)

Three noncontiguous portions adjoining South Lebanon Village Precinct 0109 Sol-V-M

Washington Township

Wayne Township

Waynesville Village

### **HOUSE DISTRICT 63**

### TRUMBULL COUNTY (part)

Bazetta Township

**Brookfield Township** 

**Cortland City** 

Fowler Township

Girard City

Hartford Township

**Hubbard City** 

**Hubbard Township** 

Liberty Township

Lordstown Village

McDonald Village

Newton Falls Village

Newton Township

Niles City

Orangeville Village

Vernon Township

Vienna Township

Weathersfield Township

Yankee Lake Village

Youngstown City

### **HOUSE DISTRICT 64**

### ASHTABULA COUNTY (part)

Andover Township

Andover Village

Colebrook Township

Orwell Township

Orwell Village

Wayne Township

Williamsfield Township

Windsor Township

### TRUMBULL COUNTY (part)

Bloomfield Townfield

Braceville Township

**Bristol Township** 

Champion Township

Farmington Township

Greene Township

Gustavus Township

Howland Township

Johnston Township

Kinsman Township

Mecca Township

Mesopotamia Township

Warren City

Warren Township

West Farmington Village

Southington Township

#### **HOUSE DISTRICT 65**

### CLERMONT COUNTY (part)

Goshen Township

**Loveland City** 

Miami Township

Milford City

Newtonsville Village

Owensville Village

Stonelick Township

Union Township

Wayne Township

### **HOUSE DISTRICT 66**

### **BROWN COUNTY**

### CLERMONT COUNTY (part)

Amelia Village

Batavia Township

Batavia Village

Bethel Village

Chilo Village

Felicity Village

Franklin Township

Jackson Township

Monroe Township

Moscow Village

Neville Village

New Richmond Village

Ohio Township

Pierce Township

Tate Township

Washington Township

Williamsburg Township

Williamsburg Village

#### **HOUSE DISTRICT 67**

### **DELAWARE COUNTY (part)**

Ashley Village

Berlin Township

Brown Township

Concord Township

**Delaware City** 

```
Delaware Township
      Dublin City
      Liberty Township
      Marlboro Township
      Orange Township (part)
             Precincts A, B, C, D, E, F, G, H, I, J, L, M, N, O
             Precinct K (part)
                    Noncontiguous portion adjoining Precinct C
      Ostrander Village
      Oxford Township
      Powell City
      Radnor Township
      Scioto Township
      Shawnee Hills Village
      Thompson Township
      Troy Township
HOUSE DISTRICT 68
KNOX COUNTY
DELAWARE COUNTY (part)
      Berkshire Township
      Columbus City
      Galena Village
      Genoa Township
      Harlem Township
      Kingston Township
      Orange Township (part)
             Precinct K (part)
                    Three noncontiguous portions circumscribed by Westerville City
                    Two noncontiguous portions adjoining the shared border of Westerville
```

City Precinct G and Columbus City Precinct D

Porter Township

Sunbury Village

Trenton Township

Westerville City

### **HOUSE DISTRICT 69**

MEDINA COUNTY (part)

Brunswick City (part)

Ward 1

Brunswick Hills Township (part)

Precinct A (part)

Two noncontiguous portions circumscribed by Brunswick City Ward 1 Noncontiguous portion adjoining Brunswick City Precinct 1-B immediately to the east

Precinct E (part)

Noncontiguous portion adjoining Brunswick City Precinct 1-C

Chippewa Lake Village

Creston Village

Gloria Glens Park Village

Granger Township

Guilford Township

Harrisville Township

Hinckley Township

Lafayette Township

Lodi Village

Medina City

Medina Township

Montville Township

Rittman City

Seville Village

Sharon Township

York Township (part)

Precinct A (part)

Easternmost noncontiguous portion adjoining the northern border of Lafayette Township Precinct E

Precinct C (part)

Two southernmost noncontiguous portions adjoining Medina City Precinct 1-E

Wadsworth City

Wadsworth Township

Westfield Center Village

Westfield Township

### **HOUSE DISTRICT 70**

#### ASHLAND COUNTY

#### **HOLMES COUNTY (part)**

Hardy Township

Holmesville Village

Loudonville Village

Millersburg Village

Nashville Village

Prairie Township

Ripley Township

Washington Township

```
MEDINA COUNTY (part)
       Brunswick City (part)
              Wards 2, 3, 4
       Brunswick Hills Township (part)
              Precincts B, C, D, F
              Precinct A (part)
                     Five noncontiguous portions circumscribed by Brunswick City Ward 2
                     Noncontiguous portion adjoining northernmost border of Brunswick City
                     Noncontiguous portion adjoining shared border of Brunswick City
                     Precinct 3-A and Brunswick City Precinct 4-E
                     Portion adjoining Medina Township
              Precinct E (part)
                     All portions except easternmost noncontiguous portion that adjoins
                     Brunswick City Precinct 1-C
       Chatham Township
       Homer Township
       Litchfield Township
       Liverpool Township
       Spencer Township
       Spencer Village
       York Township (part)
              Precinct B
              Precinct A (part)
                     Portion adjoining Litchfield Township Precinct A
                     Easternmost portion that adjoins York Township C
              Precinct C (part)
                    Portion adjoining York Township Precinct B
HOUSE DISTRICT 71
LICKING COUNTY (part)
       Bennington Township
       Burlington Township
       Eden Township
       Etna Township (part)
              Precinct B (part)
                     Noncontiguous portion circumscribed by Reynoldsburg City
                     Precinct 3b
       Granville Township
       Granville Village
       Hartford Township
       Hartford Village
```

Heath City Jersey Township Johnstown Village Liberty Township Madison Township (part) Precinct B (part) Portions circumscribed by Newark City McKean Township Monroe Township New Albany City Newark City Newark Township Newton Township Pataskala City Reynoldsburg City St. Louisville Village Utica Village Washington Township

#### **HOUSE DISTRICT 72**

#### COSHOCTON COUNTY

### PERRY COUNTY

### LICKING COUNTY (part)

Alexandria Village

**Bowling Green Township** 

Buckeye Lake Village

Etna Township (part)

Precincts A, C, D, E, F

Precinct B (part)

Noncontiguous portion not circumscribed by Reynoldsburg 3b

Fallsbury Township

Franklin Township

Gratiot Village

Hanover Township

Hanover Village

Harrison Township

Hebron Village

Hopewell Township

Kirkersville Village

Licking Township

Madison Township (part)

Precincts A, C

Precinct B (part)

Noncontiguous portion not circumscribed by Newark City

Mary Ann Township

Perry Township

St. Albans Township

Union Township

### **HOUSE DISTRICT 73**

### GREENE COUNTY (part)

Bath Township

Beavercreek City

Beavercreek Township

Bellbrook City

Centerville City

Clifton Village

Fairborn City

**Huber Heights City** 

**Kettering City** 

Miami Township

Sugarcreek Township

Yellow Springs Village

#### **HOUSE DISTRICT 74**

### MADISON COUNTY

### CLARK COUNTY (part)

Catawba Village

Harmony Township

Morefield Township (part)

Precincts 2, 4, 5, 6, 7, 8, 9, 10, 11

Precinct 1 (part)

Portion adjoining Morefield Township Precinct 6

Precinct 3 (part)

Portion not circumscribed by Springfield City Precinct 38

Pleasant Township

South Vienna Village

### GREENE COUNTY (part)

Bowersville Village

Caesarscreek Township

Cedarville Village

Cedarville Township

Jamestown Village

Jefferson Township

New Jasper Township

Ross Township

Silvercreek Township

Spring Valley Township

Spring Valley Village

Xenia City

Xenia Township

### **HOUSE DISTRICT 75**

### PORTAGE COUNTY (part)

Atwater Township

Brady Lake Village

Brimfield Township

Charlestown Township

Deerfield Township

**Edinburg Township** 

Franklin Township

Kent City

Mogadore Village

Palmyra Township

Paris Township

Randolph Township

Ravenna City

Ravenna Township

Rootstown Township

Streetsboro City

Suffield Township

Sugar Bush Knolls Village

Tallmadge City

### **HOUSE DISTRICT 76**

### GEAUGA COUNTY (part)

Auburn Township

Bainbridge Township

**Burton Township** 

Burton Village

Chardon Township

Chester Township

Hunting Valley Village

Middlefield Township

Middlefield Village

Munson Township

Newbury Township

Parkman Township

Russell Township

South Russell Village

Troy Township

#### PORTAGE COUNTY (part)

Aurora City

Freedom Township

Garrettsville Village

Hiram Township

Hiram Village

Mantua Township

Mantua Village

Nelson Township

Shalersville Township

Windham Township

Windham Village

#### **HOUSE DISTRICT 77**

#### FAIRFIELD COUNTY (part)

Baltimore Village

Buckeye Lake Village

Canal Winchester City (part)

Portions adjoining Violet Township

Columbus City

Greenfield Township

Lancaster City

Liberty Township

Millersport Village

Pickerington City

Pleasant Township

Pleasantville Village

Reynoldsburg City

Richland Township

Rushville Village

Thurston Village

Violet Township

Walnut Township

West Rushville Village

#### **HOUSE DISTRICT 78**

#### **HOCKING COUNTY**

#### MORGAN COUNTY

#### ATHENS COUNTY (part)

Glouster Village

Jacksonville Village

Trimble Township

Trimble Village

#### FAIRFIELD COUNTY (part)

Amanda Township

Amanda Village

Berne Township

Bloom Township

Bremen Village

Canal Winchester (part)

Westernmost noncontiguous portion

Carroll Village

Clearcreek Township

Hocking Township

Lithopolis Village

Madison Township

Rush Creek Township

Stoutsville Village

Sugar Grove Village

Tarlton Village

#### MUSKINGUM COUNTY (part)

Clay Township

Fultonham Village

Newton Township

Roseville Village

South Zanesville Village

#### PICKAWAY COUNTY (part)

Ashville Village

Circleville City

Circleville Township (part)

Precinct North (parts)

Portions adjoining Washington Township Precinct Central

Harrison Township

Lockbourne Village

Madison Township

Pickaway Township

Salt Creek Township

South Bloomfield Village

Tarlton Village

Walnut Township

Washington Township

#### **HOUSE DISTRICT 79**

#### CLARK COUNTY (part)

Bethel Township

Clifton Village

Donnelsville Village

Enon Village

German Township

Green Township

Madison Township

Mad River Township

Moorefield Township (part)

Precinct 1 (part)

Portions not adjoining Morefield Township Precinct 6

Precinct 3 (part)

Portion circumscribed by Springfield City Precinct 38

New Carlisle City

North Hampton Village

Pike Township

South Charleston Village

Springfield City

Springfield Township

Tremont City Village

#### **HOUSE DISTRICT 80**

#### **MIAMI COUNTY**

#### DARKE COUNTY (part)

Adams Township

Arcanum Village

Bradford Village

**Butler Township** 

Castine Village

Franklin Township

Gettysburg Village

Gordan Village
Harrison Township
Hollansburg Village
Ithaca Village
Liberty Township
Monroe Township
Neave Township
New Madison Village
Palestine Village
Pitsburg Village
Twin Township
Van Buren Township

Wayne Lakes Village

#### **HOUSE DISTRICT 81**

HENRY COUNTY

**PUTNAM COUNTY** 

WILLIAMS COUNTY

FULTON COUNTY (part)

Delta Village

Fulton Township (part)

The noncontiguous portions circumscribed by Swanton Village

Swan Creek Township

Swanton Village

York Township

#### **HOUSE DISTRICT 82**

**DEFIANCE COUNTY** 

**PAULDING COUNTY** 

VAN WERT COUNTY

AUGLAIZE (part)

Buckland Village

Duchouchet Township (part)

Precinct W (part)

Portion adjoining Pusheta Township

Noncontiguous portion circumscribed by Wapokoneta City

Logan Township

Moulton Township
Noble Township
Salem Township
St. Marys City
St. Marys Township (part)
Portions circumscribed by St. Marys City
Wapokeneta City

#### **HOUSE DISTRICT 83**

HANCOCK COUNTY

HARDIN COUNTY

LOGAN COUNTY (part)

Belle Center Village

Bokescreek Township

Richland Township

Ridgeway Village

Rush Creek Township

Rushsylvania Village

West Mansfield Village

#### **HOUSE DISTRICT 84**

#### MERCER COUNTY

#### AUGLAIZE COUNTY (part)

Clay Township

Cridersville Village

Duchoquet Township (part)

Precinct E

Precinct W (part)

Noncontiguous portion adjoining Logan Township

German Township

Goshen Township

Jackson Township

Minster Village

New Bremen Village

New Knoxville Village

Pusheta Township

St. Marys Township (part)

Precinct E (part)

Portion not circumscribed by St. Marys City

Precinct W (part)

Portion not circumscribed by St. Marys City

Union Township

Uniopolis Village

Washington Township

Wayne Township

Waynesfield Village

#### DARKE COUNTY (part)

Allen Township

Ansonia Village

Brown Township

Burkettsville Village

Greenville City

Greenville Township

Jackson Township

Mississinawa Township

New Weston Village

North Star Village

Osgood Village

Patterson Township

Richland Township

Rossburg Village

Union City Village

Versailles Village

Wabash Township

Washington Township

Wayne Township

Yorkshire Village

York Township

#### SHELBY COUNTY (part)

Anna Village

Botkins Village

Cynthian Township

Dinsmore Township

Fort Loramie Village

Jackson Center Village

Jackson Township

Kettlersville Village

Loramie Township

McLean Township

Russia Village

Turtle Creek Township

Van Buren Township

#### **HOUSE DISTRICT 85**

#### CHAMPAIGN COUNTY

#### LOGAN COUNTY (part)

Bellefontaine

Bloomfield Township

De Graff Village

Harrison Township

Huntsville Village

Jefferson Township

Lake Township

Lakeview Village

Liberty Township

McArthur Township

Miami Township

Monroe Township

Perry Township

Pleasant Township

Quincy Village

Russells Point Village

Stokes Township

Union Township

Valley Hi Village

Washington Township

West Liberty Village

Zane Township

Zanesfield Village

#### SHELBY COUNTY (part)

Clinton Township

Franklin Township

Green Township

Lockington Village

Orange Township

Perry Township

Port Jefferson Village

Salem Township

Sidney City

Washington Township

#### **HOUSE DISTRICT 86**

#### **UNION COUNTY**

#### MARION COUNTY (part)

Big Island Township

**Bowling Green Township** 

Green Camp Township

Green Camp Village

La Rue Village

Marion City

Marion Township

Montgomery Township

New Bloomington Village

Pleasant Township

Prospect Township

Prospect Village

Richland Township

Waldo Township

Waldo Village

#### **HOUSE DISTRICT 87**

#### **CRAWFORD COUNTY**

MORROW COUNTY

#### WYANDOT COUNTY

#### MARION COUNTY (part)

Caledonia Village

Claridon Township

Grand Prairie Township

**Grand Township** 

Morral Village

Salt Rock Township

Scott Township

Tully Township

#### SENECA COUNTY (part)

Big Spring Township

Loudon Township

New Riegel Village

#### **HOUSE DISTRICT 88**

#### SANDUSKY COUNTY

#### SENECA COUNTY (part)

Adams Township

Attica Village

Bettsville Village

Bloom Township

Bloomville Village

Clinton Township

Eden Township

Fostoria City

Green Springs Village

Hopewell Township

Jackson Township

Liberty Township

Pleasant Township

Reed Township

Republic Village

Scipio Township

Seneca Township

Thompson Township

Tiffin City

Venice Township

#### **HOUSE DISTRICT 89**

**ERIE COUNTY** 

OTTAWA COUNTY

#### **HOUSE DISTRICT 90**

**ADAMS COUNTY** 

SCIOTO COUNTY

#### LAWRENCE COUNTY (part)

Coal Grove Village

Hamilton Township

Hanging Rock Village

Ironton City

Upper Township (part)

#### Precinct 1 (part)

Noncontiguous portion adjoining Ironton City Precinct 1-B

#### **HOUSE DISTRICT 91**

**CLINTON COUNTY** 

**HIGHLAND COUNTY** 

PIKE COUNTY

ROSS COUNTY (part)

Franklin Township Huntington Township

#### **HOUSE DISTRICT 92**

**FAYETTE COUNTY** 

#### PICKAWAY COUNTY (part)

Circleville Township (part)

Precincts Northwest, South

Precinct North (part)

Portion adjoining Precinct Northwest

Commercial Point Village

Darby Township

Darbyville Village

Deercreek Township

Harrisburg Village

Jackson Township

Monroe Township

Muhlenberg Township

New Holland Village

Orient Village

Perry Township

Scioto Township

Wayne Township

Williamsport Village

#### ROSS COUNTY (part)

Adelphi Village

Bainbridge Village

**Buckskin Township** 

Chillicothe Village

Clarksburg Village

Colerain Township

Concord Township

Deerfield Township

Frankfort Village

Green Township

Greenfield City

Harrison Township

Jefferson Township

Kingston Village

Liberty Township

Paint Township

Paxton Township

Scioto Township

South Salem Village

Springfield Township

Twin Township

Union Township

#### **HOUSE DISTRICT 93**

#### **GALLIA COUNTY**

#### JACKSON COUNTY

#### LAWRENCE COUNTY (part)

Aid Township

Athalia Village

Chesapeake Village

Decatur Township

Elizabeth Township

Fayette Township

Lawrence Township

Mason Township

Perry Township

Proctorville Village

Rome Township

South Point Village

Symmes Township

Union Township

Upper Township (part)

Precincts 2, 3, 4

Precinct 1 (part)

Portion adjoining Upper Township Precinct 4

Washington Township

Windsor Township

#### VINTON COUNTY (part)

Eagle Township

Elk Township

Harrison Township

Jackson Township

McArthur Village

Richland Township

Swan Township

#### **HOUSE DISTRICT 94**

#### ATHENS COUNTY (part)

Albany Village

Alexander Township

Ames Township

Amesville Village

Athens City

Athens Township

Bern Township

**Buchtel Village** 

Canaan Township

Carthage Township

Chauncey Village

Coolville Village

Dover Township

Lee Township

Lodi Township

Nelsonville City

Rome Township

Troy Township

Waterloo Township

York Township

#### **MEIGS COUNTY**

#### VINTON COUNTY (part)

Brown Township

Clinton Township

Hamden Village

Knox Township

Madison Township

Vinton Township

Wilkesville Township

Wilkesville Village

Zaleski Village

WASHINGTON COUNTY (part)

Belpre City

Belpre Township

Decatur Township

**Dunham Township** 

Fairfield Township

Marietta City (part)

Ward 1, 2, 4

Marietta Township (part)

Precinct West (part)

Southernmost noncontiguous portion

Precinct East A (part)

Westernmost noncontiguous portion adjoining Ohio River

Palmer Township

Warren Township

Wesley Township

#### **HOUSE DISTRICT 95**

**CARROLL COUNTY** 

HARRISON COUNTY

**NOBLE COUNTY** 

#### BELMONT COUNTY (part)

Barnesville Village

Belmont Village

Bethesda Village

Fairview Village

Flushing Township

Flushing Village

Goshen Township

Holloway Village

Kirkwood Township

Morristown Village

Richland Township

Somerset Township

St. Clairsville City

Union Township

Warren Township

Wayne Township

Wheeling Township

Wilson Village

#### WASHINGTON COUNTY (part)

Adams Township

Aurelius Township

Barlow Township

Beverly Village

Fearing Township

Grandview Township

Independence Township

Lawrence Township

Liberty Township

Lowell Village

Lower Salem Village

Ludlow Township

Macksburg Village

Marietta City (part)

Ward 3

Marietta Township (part)

Precinct East B, East C, East D

Precinct West (part)

Northernmost noncontiguous portion

Precinct East A (part)

Easternmost portion adjoining Marietta Township Precinct East B

Matamoras Village

Muskingum Township

Newport Township

Salem Township

Waterford Township

Watertown Township

#### **HOUSE DISTRICT 96**

#### JEFFERSON COUNTY

#### MONROE COUNTY

#### BELMONT COUNTY (part)

Bellaire Village

Bridgeport Village

Brookside Village

Colerain Township

Martins Ferry City

Mead Township

Pease Township

Powhatan Point Village

Pultney Township Shadyside Village Smith Township Washington Township York Township Yorkville Village

#### **HOUSE DISTRICT 97**

#### **GUERNSEY COUNTY**

#### MUSKINGUM COUNTY (part)

Adams Township

Adamsville Village

Blue Rock Township

Brush Creek Township

Cass Township

Dresden Village

Falls Township

Frazeyburg Village

Gratiot Village

Harrison Township

Highland Township

Hopewell Township

Jackson Township

Jefferson Township

Licking Township

Madison Township

Meigs Township

Monroe Township

Muskingum Township

New Concord Village

Norwich Village

Perry Township

Philo Village

Rich Hill Township

Salem Township

Salt Creek Township

Springfield Township

Union Township

Washington Township

Wayne Township

#### **HOUSE DISTRICT 98**

#### TUSCARAWAS COUNTY

#### **HOLMES COUNTY (part)**

Baltic Village

Berlin Township

Clark Township

Glenmont Village

Killbuck Township

Killbuck Village

**Knox Township** 

Mechanic Township

Monroe Township

Paint Township

Richland Township

Salt Creek Township

Walnut Creek Township

#### **HOUSE DISTRICT 99**

#### ASHTABULA COUNTY (part)

Ashtabula City

Ashtabula Township

Austinburg Township

Cherry Valley Township

Conneaut City

Denmark Township

**Dorset Township** 

Geneva City

Geneva Township

Geneva-on-the-Lake Village

Harpersfield Township

Hartsgrove Township

Jefferson Township

Jefferson Village

Kingsville Township

Lenox Township

Monroe Township

Morgan Township

New Lyme Township

North Kingsville Village

Pierpont Township

Plymouth Township

Richmond Township Roaming Shores Village Rock Creek Village Rome Township Saybrook Township Sheffield Township Trumbull Township

#### GEAUGA COUNTY (part)

Aquilla Village Chardon City Claridon Township Hambden Township Huntsburg Township Montville Township Thompson Township

#### SENATE LEGAL DEFINITIONS

Senate District 1:	House Districts 81, 82, 83
Senate District 2:	House Districts 3, 47, 89
Senate District 3:	House Districts 17, 19, 20
Senate District 4:	House Districts 51, 52, 53
Senate District 5:	House Districts 39, 43, 80
Senate District 6:	House Districts 40, 41, 42
Senate District 7:	House Districts 27, 54, 62
Senate District 8:	House Districts 28, 29, 30
Senate District 9:	House Districts 31, 32, 33
Senate District 10:	House Districts 73, 74, 79
Senate District 11:	House Districts 44, 45, 46
Senate District 12:	House Districts 4, 84, 85
Senate District 13:	House Districts 55, 56, 57
Senate District 14:	House Districts 65, 66, 90
Senate District 15:	House Districts 18, 25, 26
Senate District 16:	House Districts 21, 23, 24
Senate District 17:	House Districts 91, 92, 93
Senate District 18:	House Districts 61, 75, 76
Senate District 19:	House Districts 22, 67, 68
Senate District 20:	House Districts 77, 78, 97
Senate District 21:	House Districts 9, 10, 11
Senate District 22:	House Districts 2, 69, 70
Senate District 23:	House Districts 13, 14, 15
Senate District 24:	House Districts 6, 7, 16
Senate District 25:	House Districts 8, 12, 60
Senate District 26:	House Districts 86, 87, 88
Senate District 27:	House Districts 1, 37, 38
Senate District 28:	House Districts 34, 35, 36
Senate District 29:	House Districts 48, 49, 50
Senate District 30:	House Districts 94, 95, 96
Senate District 31:	House Districts 71, 72, 98
Senate District 32:	House Districts 63, 64, 99
Senate District 33:	House Districts 5, 58, 59

Senate District 31: Pursuant to Article 11 Section 12 – this Senate district

is assigned to Senator Tim Schaffer

#### **Statistical Information – Ohio House Districts**

House District	Population	African-American Voting Age Population	Non-Hispanic African-American Voting Age Population
1	114,520	1.46%	1.45%
2	124,475	9.60%	9.53%
3	125,488	2.51%	2.45%
4	106,331	11.07%	10.98%
5	107,841	2.41%	2.32%
6	121,333	5.70%	5.64%
7	116,897	2.39%	2.33%
8	118,631	50.76%	50.43%
9	121,495	51.63%	51.38%
10	116,644	51.39%	50.69%
11	117,155	61.07%	60.66%
12	113,307	57.75%	57.42%
13	112,814	14.79%	14.09%
14	111,546	5.91%	5.69%
15	112,243	3.32%	3.10%
16	118,056	1.41%	1.37%
17	111,745	13.57%	13.36%
18	115,001	10.36%	10.23%
19	112,092	8.68%	8.60%
20	117,082	21.65%	21.43%
21	117,063	3.28%	3.21%
22	118,513	20.52%	20.30%
23	119,836	6.33%	6.20%
24	111,291	2.57%	2.52%
25	119,779	52.35%	51.98%
26	121,012	52.72%	52.33%
27	112,793	3.15%	3.11%
28	120,572	17.45%	17.33%
29	114,308	10.63%	10.58%
30	111,781	4.31%	4.28%
31	111,683	27.70%	27.55%
32	119,852	50.72%	50.46%
33	111,385	50.63%	50.39%
34	111,642	39.80%	39.52%
35	115,499	12.23%	12.13%
36	117,225	2.20%	2.17%
37	116,920	5.89%	5.84%
38	112,209	3.34%	3.31%

39 112,153 51.14% 50.91% 117,941 9.12% 9.05% 40 41 116,940 3.18% 3.13% 42 111,297 5.10% 5.03% 43 119,092 22.64% 22.56% 44 119,905 45.94% 45.54% 45 115,247 7.42% 7.29% 119,583 8.99% 8.83% 46 47 2.31% 2.28% 115,420 48 111,367 3.07% 3.04% 49 120,749 15.69% 15.59% 3.02% 50 111,757 3.05% 51 8.75% 113,750 8.90% 52 118,753 6.54% 6.44% 4.49% 4.42% 53 117,124 54 120,278 6.40% 6.33% 55 9.57% 9.42% 118,505 120,219 9.87% 9.36% 56 57 122,258 1.01% 0.96% 58 121,674 25.83% 25.27% 117,149 2.29% 2.26% 59 60 112,479 3.78% 3.72% 61 117,562 2.09% 2.06% 62 1.31% 1.29% 110,919 63 110,994 3.74% 3.69% 64 110,725 11.18% 11.09% 65 122,159 1.23% 1.21% 120,050 0.90% 0.88% 66 67 118,314 3.06% 3.03% 68 2.08% 116,821 2.11% 69 118,560 1.13% 1.10% 70 119,720 0.80% 0.80% 71 3.93% 118,881 3.96% 72 120,570 0.87% 0.85% 73 111,783 5.31% 5.22% 74 112,375 8.55% 8.49% 75 4.53% 4.47% 118,137 76 115,763 1.68% 1.68% 77 115,080 5.94% 5.88% 78 1.79% 1.78% 121,666 79 119,183 9.24% 9.17% 1.65% 80 121,643 1.67%

81	114,714	0.53%	0.51%
82	110,749	1.00%	0.96%
83	112,899	1.22%	1.18%
84	115,213	0.28%	0.27%
85	111,337	2.18%	2.16%
86	112,079	5.12%	5.06%
87	111,843	0.46%	0.45%
88	113,794	2.43%	2.37%
89	118,507	5.36%	5.31%
90	122,270	2.42%	2.40%
91	122,263	1.51%	1.49%
92	121,567	6.48%	6.45%
93	120,871	1.39%	1.38%
94	120,653	2.13%	2.11%
95	121,921	2.71%	2.69%
96	122,299	3.66%	3.65%
97	117,784	2.99%	2.96%
98	122,139	0.60%	0.58%
99	110,998	3.34%	3.27%

#### **Statistical Information – Ohio Senate Districts**

House District	Population	African-American Voting Age Population	Non-Hispanic African-American Voting Age Population
1	338,362	0.92%	0.88%
2	359,415	3.40%	3.35%
3	340,919	14.68%	14.51%
4	349,627	6.60%	6.49%
5	352,888	24.63%	24.53%
6	346,178	5.79%	5.73%
7	343,989	3.69%	3.64%
8	346,661	11.00%	10.93%
9	342,920	42.72%	42.51%
10	343,341	7.72%	7.64%
11	354,735	21.11%	20.88%
12	332,881	4.42%	4.38%
13	360,982	6.81%	6.58%
14	364,479	1.53%	1.51%
15	355,792	37.22%	36.93%
16	348,190	4.07%	3.98%
17	364,701	3.16%	3.14%
18	351,462	2.80%	2.77%
19	353,648	8.94%	8.84%
20	354,531	3.51%	3.48%
21	355,295	54.53%	54.07%
22	362,755	4.00%	3.96%
23	336,603	7.96%	7.58%
24	356,286	3.18%	3.13%
25	344,418	37.70%	37.46%
26	337,716	2.67%	2.63%
27	343,649	3.59%	3.55%
28	344,366	17.62%	17.49%
29	343,872	7.43%	7.38%
30	364,873	2.83%	2.81%
31	361,590	1.80%	1.78%
32	332,717	6.04%	5.96%
33	346,664	10.56%	10.33%

#### User Notes on Plan Geography

#### Part A. General Overview

- 1. To assist users in their review of the legislative district plan, the plan geography is being provided in different formats. These include a geographic data file known as a shape file and a tabular data file known as an assignment file. The geographic file includes the boundaries for each district. The tabular data file includes one record for the lowest level of geography used to create the plan and the district to which it is assigned.
- 2. Users with Geographic Information Systems (GIS) software may note a handful of instances in which the appearance of the geography assigned to each district may not match the legal boundaries. Notes follow on these instances below.
- 3. As a general caveat, whatever the geographic representation might appear to be when the legislative plan is viewed via any software, the controlling document as to the status of any geography is the legal definitions as submitted by the Joint Secretaries to the Ohio Apportionment Board. Those definitions can be found in this document.
- 4. Any geographic area of the state not specifically named in this legal definition for House and Senate Districts that is wholly contained within the boundaries of a district but not contiguous to any district boundary, is assigned to that district. Any geographic area of the state not specifically named in this legal definition that is contiguous to any district boundary is assigned to that district with which it has the longest continuous boundary. If two or more boundaries are of equal length, the area is assigned to the district with less population. All districts are contiguous including those that are contiguous only by bodies of water.
- 5. The legal definition will be posted at the following website designated by the Ohio Apportionment Board: <a href="http://www.reshapeohio.org">http://www.reshapeohio.org</a>.

#### Part B. Geographic Database

The underlying geographic database used to create plans for legislative districts was developed by the Urban Center at Cleveland State University (CSU) in conjunction with the Voinovich Center at Ohio University (OU) as part of the project to develop the 2010 Ohio Common and Unified Redistricting Database (OCURD). CSU was selected by bipartisan action by the co-chairs of the Ohio Legislative Task Force on Redistricting, Reapportionment and Demographic Research. The lowest level of geography in this database is not the census block but the split census block.

- The overall purpose of the project was to accommodate for the fact that many census blocks
  contain portions of multiple higher levels of geography, such as a precinct or a municipality.
  In geographic terms, these are known as 'split' units because they did not nest into the higher
  levels of geography. The project also enabled the creation of geographic layers for wards
  (which were not part of the census geographic products) and precincts that more closely
  reflect the boundaries used in the 2008 and 2010 elections.
- 2. To create a geographic system that allowed for topological integrity, the OCURD project used the boundaries of the higher levels of geography as overlays and assigned the underlying census block, or portions thereof, to each of the higher levels. When the higher level geography crossed the census block, a new geographic unit was created known as a split block. It is this 'block split' layer of geography that was the lowest level of geography from which the legislative districts were created.
- 3. Another goal of the OCURD project was to estimate the population in each portion of the split blocks. The project researched several means by which this could be accomplished and chose a method based upon the length of the streets in each such block. Because the

- population was estimated for each portion, the number of persons was not rounded to a whole person and thus some fractional numbers will be found.
- 4. Another issue arose as the OCURD database was being used by the Joint Secretaries of the Ohio Apportionment Board to create legislative plans. This issue relates to the fact that many of the higher levels of geography, notably municipalities, wards, and precincts, contain multiple pieces of territory that are separated by distances short and long. In geographic terms, these are known as 'non-contiguous areas' (NCA) because there is some other land or water between the pieces. There are two types of NCAs: those that are not contiguous because they are islands surrounded by water and those that are not contiguous because they are legally or technically a portion of a geographic unit but surrounded by other land-based geographic units. Examples of the first type are the islands off the coast of Lake Erie. Examples of the second type abound in the state.
- 5. In most cases, the multi-part units are combined for geographic representation in GIS software. In geographic terms, these are known as 'shapes' and are assigned to a district as one unit, even though there may be separate estimates of population for the blocks that comprise the higher level unit. Because they are combined as an entire shape they can only be assigned to one district by the GIS software used for the redistricting phase of the apportionment process. The software used by the Board to undertake this process was Maptitude for Redistricting (MTR) by Caliper Corporation.
- 6. Requirements of the Ohio Constitution relate to both creating districts from contiguous territory and the maintenance of political subdivision boundaries. Therefore, making use of a multi-part area as the boundary of a district could present a situation in which a political subdivision would be split and a district would be created using non-contiguous territory.
- 7. Whatever the geographic representation of the GIS software, the controlling document as to the status of any geography is the legal definition as adopted by the Apportionment Board.
- 8. Because some areas in the higher geographic levels are multi-part units the software flagged some districts as being non-contiguous. Notes on these situations follow.

#### Part C. Notes on Specific Districts:

The following areas include districts that were designated by the Maptitude software as having some non-contiguous areas:

- 1. District 38—Stark County. Block 391517147013085 is split into two pieces including portions of precincts 151ANY & 151AEB. The portion in 151ANY contains no population and is a part of district 49. See the item 4 in Part A and the legal definition.
- 2. District 46—Lucas County. Several islands are located off the Lake Erie coast but are portions of Jerusalem Township. See the item 4 in Part A and the legal definition.
- 3. District 48—Stark County. Block 391517123002009 is split into three pieces including portions of precincts 151ACD, 151AME, and 151ANG. Each of these portions contains no population. The triangular portion at the lower south east of the block is a part of district 49. See the item 4 in Part A and the legal definition.
- 4. District 55—Lorain County. Several islands are located off the Lake Erie coast but are portions of Avon Lake City. See the item 4 in Part A and the legal definition.
- 5. District 83—Hardin and Logan Counties. There is one unit in the 'Block Split' layer, 390650007003086091AAR, that is unassigned in the map. It contains no population and is surrounded by district 83. See the item 4 in Part A and the legal description.
- 6. District 88—Sandusky County. One island is located in Sandusky Bay but is a portion of Riley Township. See the item 4 in Part A and the legal definition.

## FINAL OHIO APPORTIONMENT PLAN As Amended, Adopted And Engrossed on September 30, 2011

7. District 89—Ottawa County. This district has three components: the portion above Sandusky Bay; the portion below Sandusky Bay; and several islands off the Lake Erie coast. See the item 4 in Part A and the legal definition.

From: report@hannah.com
To: Grodhaus, Michael

Subject: [EXTERNAL] HANNAH NEWS UPDATE: Redistricting Commission Accepts Proposed GOP Plan, Sets Hearing

Schedule

Date: Thursday, September 9, 2021 2:43:32 PM

## \*\*\*\*Secretary of State Security Notice\*\*\*\* This e-mail is from an external source. Think before you click links or open attachments.

The Ohio Redistricting Commission Thursday accepted proposed redistricting maps drawn by House and Senate Republican staff as its working document despite objections from Democrats, with Sen. Vern Sykes (D-Akron) saying the partisan proportions of the map "seem worse than what are existing today." Republicans, however, said the plans are just a starting point for the discussion. The commission also set the following public hearing schedule:

Sunday, Sept. 12 at 4 p.m. in Dayton.

Monday, Sept. 13 at 4 p.m. in Cleveland.

Tuesday, Sept. 14 at 10 a.m. in Columbus.

The commission will hold its next meeting on Wednesday, Sept. 15, at 10 a.m. in Statehouse Hearing Room 313. Read more in Thursday's *Hannah Report*.

© 2021 - You are receiving this email because you are a client of Hannah News Service, Inc.

#### **Breaking News**

#### Hannah News Service, Inc.

21 West Broad Street, Suite 1000 | Columbus, Ohio 43215 614.227.5820 - office | 614.228.5897 - fax

info@hannah.com | www.hannah.com

The Unmatched Leader of Statehouse News, Information & Research since 1986.

Capitol Connection | The Hannah Report | The Complete Statehouse | Ohio News Wire | Focus Education | Capitol Monitor | Book of Lobbyists | MEMBERADVANTAGE | Rotunda Insider

From: Strigari, Frank To: Grodhaus, Michael

Subject: [EXTERNAL] Proposed Statement

Date: Wednesday, September 15, 2021 7:57:08 PM

Attachments: Document2.docx

> \*\*\*\*Secretary of State Security Notice\*\*\*\* This e-mail is from an external source. Think before you click links or open attachments.

See attached.

FRANK M. STRIGARI Chief Legal Counsel Ohio Senate Statehouse, 1 Capitol Square Columbus, Ohio 43215 (614) 995-4868

Frank.Strigari@ohiosenate.gov

Confidentiality Notice: This message is intended for use only by the individual or entity to whom or which it is addressed and may contain information that is privileged, confidential and/or otherwise exempt from disclosure under applicable law. If the reader of this message is not the intended recipient, or the employee or agent responsible for delivering the message to the intended recipient, you are hereby notified that any dissemination, distribution or copying of this communication is strictly prohibited. If you have received this communication in error, please notify me immediately by telephone. Thank you.

#### Article XI, Section 8(C)(2) Statement

Pursuant to Article XI, Section 8(C)(2) of the Ohio Constitution, the Ohio Redistricting Commission issues the following statement:

The Commission determined that the statewide preferences of the voters of Ohio predominately favor Republican candidates.

The Commission considered statewide state and federal partisan general election results during the last ten years. There were sixteen such contests. When considering the results of each of those elections, the Commission determined that Republican candidates won thirteen out of sixteen of those elections resulting in a statewide proportion of voters favoring statewide Republican candidates of 81% and a statewide proportion of voters favoring statewide Democratic candidates of 19%. When considering the number of votes cast in each of those elections for Republican and Democratic candidates, the statewide proportion of voters favoring statewide Republican candidates is 54% and the statewide proportion of voters favoring statewide Democratic candidates is 46%. Thus, the statewide proportion of voters favoring statewide Republican candidates is between 54% and 81% and the statewide proportion of voters favoring statewide Democratic candidates is between 19% and 46%. The Commission obtained publicly available geographic data for statewide partisan elections in 2016, 2018, and 2020. Publicly available geographic data for those elections was not available for elections in 2012 and 2014. Using this data, the Commission adopted the final general assembly district plan, which contains 85 districts (64.4%) favoring Republican candidates and 47 districts (35.6%) favoring Democratic candidates out of a total of 132 districts. Accordingly, the statewide proportion of districts whose voters favor each political party corresponds closely to the statewide preferences of the voters of Ohio.

The final general assembly district plan adopted by the Commission complies with all of the mandatory requirements of Article XI, Sections 2, 3, 4, 5, and 7 of the Ohio Constitution. The Commission's attempt to meet the aspirational standards of Article XI, Section 6 of the Ohio Constitution did not result in any violation of the mandatory requirements of Article XI, Sections 2, 3, 4, 5, and 7 of the Ohio Constitution.

From: Paul.Disantis@ohiohouse.gov

To: <u>Grodhaus, Michael; "Matthew.Donahue@governor.ohio.gov"</u>

Subject: [EXTERNAL] description

**Date:** Tuesday, September 28, 2021 7:30:46 PM

Attachments: 2021 district description.pdf

# \*\*\*\*Secretary of State Security Notice\*\*\*\* This e-mail is from an external source. Think before you click links or open attachments.

Attached please find a description of the final general assembly district plan

Paul V Disantis Chief Legal Counsel Ohio House of Representatives 77 South High Street, 14<sup>th</sup> Floor Columbus, OH 43215 614.466.7959

# A DESCRIPTION OF THE FINAL GENERAL ASSEMBLY DISTRICT PLAN

AS ADOPTED BY THE
OHIO REDISTRICTING
COMMISSION

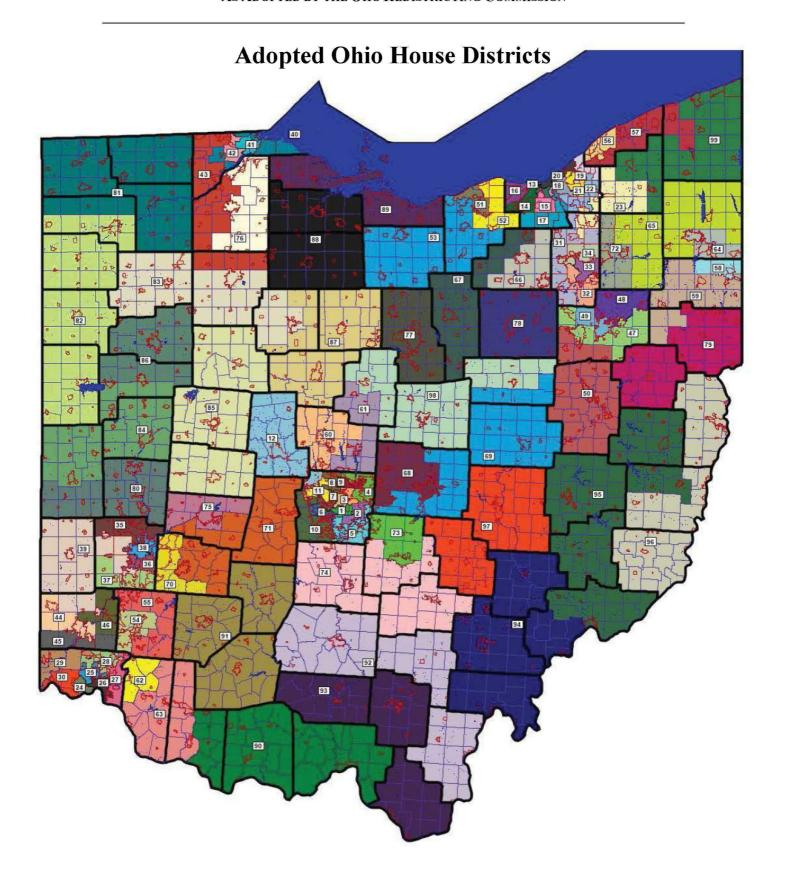
## A DESCRIPTION OF THE FINAL GENERAL ASSEMBLY DISTRICT PLAN AS ADOPTED BY THE OHO REDISTRICTING COMMISSION

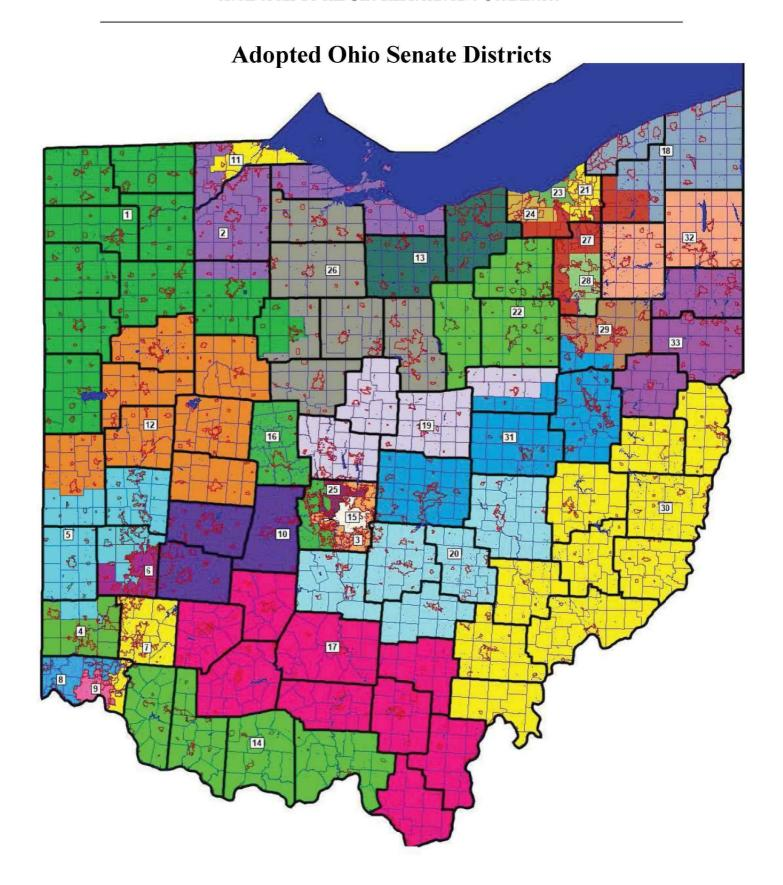
(this page intentionally left blank)

## A DESCRIPTION OF THE FINAL GENERAL ASSEMBLY DISTRICT PLAN AS ADOPTED BY THE OHO REDISTRICTING COMMISSION

#### **Table of Contents**

- I. Ohio House Districts (Image)
- II. Ohio Senate Districts (Image)
- III. Descriptions of Ohio House Districts
- IV. Descriptions of Ohio Senate Districts
- V. Statistical Information for Ohio House Districts
- VI. Statistical Information for Ohio Senate Districts





#### A DESCRIPTION OF THE FINAL GENERAL ASSEMBLY DISTRICT PLAN AS ADOPTED BY THE OHO REDISTRICTING COMMISSION

According to the 2020 U.S. Census, the population of Ohio was 11,799,448. Pursuant to Section 7, Article XI of the Ohio Constitution, all geographic references in this document (including counties, municipal corporations, and townships) are to Ohio's geography as it existed on the date of the 2020 census.

If any geographic area of the state is not specifically named herein, please consult the Block Assignment File (BAF) adopted by the Ohio Redistricting Commission.

#### **DESCRIPTIONS OF OHIO HOUSE DISTRICTS**

```
HOUSE DISTRICT 1
FRANKLIN COUNTY (part)
       Bexley
       Columbus (part)
              Wards 1, 2, 3, 4, 5, 8, 9, 27, 28, 35, 47, 55
              Ward 7 (part)
                     Precincts A, B, C, D
              Ward 29 (part)
                     Precinct A
              Ward 31 (part)
                     Precincts A, C, E
              Ward 32 (part)
                     Precincts A, B, D
              Ward 37 (part)
                     Precincts A, B
              Ward 38 (part)
                     Precinct B
       Franklin Township (part)
              Precinct D (part)
                     Note: Includes the noncontiguous portion circumscribed by Columbus
                     Ward 37 Precinct B
```

#### **HOUSE DISTRICT 2**

```
FRANKLIN COUNTY (part)
Brice
Columbus (part)
Wards 34, 44, 48, 50, 51, 68, 84
Ward 45 (part)
Precincts A, B, C, D, F, H, K, M, N, O
Ward 46 (part)
Precincts A, B, C, D, H, I, J, K, L
Ward 85 (part)
Precinct A, B, E
Hamilton Township (part)
```

Page 6

Note: Includes the noncontiguous portion circumscribed by Columbus Ward 50 Jefferson Township (part)

Precinct H (part)

Note: Includes westernmost noncontiguous portion that borders Columbus

Ward 46 Precinct B and Columbus Ward 46 Precinct C

Note: Includes noncontiguous portion in southern part of Columbus Ward 46 Precinct H but north of Reynoldsburg Ward 2 Precinct G that also touches Columbus Ward 84 Precinct D

Madison Township (part)

Precinct C (part)

Note: Includes the noncontiguous portion circumscribed by Columbus

Ward 85 Precinct A

Note: Includes the northernmost noncontiguous portion that borders

Columbus Ward 85 Precinct B

Precinct D (part)

Note: Includes the northernmost noncontiguous portion

Truro Township (part)

Precinct B

Precinct A (part)

Note: Includes westernmost noncontiguous portions circumscribed by

Columbus Ward 84

Whitehall

# **HOUSE DISTRICT 3**

FRANKLIN COUNTY (part)

Columbus (part)

Wards 6, 12, 13, 14, 17, 23, 24, 25, 26, 42, 56, 83

Ward 7 (part)

Precinct E

Clinton Township (part)

Precinct B

Precinct A (part)

Note: Excludes noncontiguous portion circumscribed by Columbus Ward

22 Precinct D

Note: Excludes noncontiguous portion that borders both Columbus Ward

22 Precinct E and Columbus Ward 42 Precinct A

Note: Excludes noncontiguous portion that border Columbus Ward 22

Precinct D and Columbus Ward 43 Precinct A

Note: Excludes noncontiguous portion that border Columbus Ward 22

Precinct E and Columbus Ward 43 Precinct B

Mifflin Township (part)

Precincts A, B

# **HOUSE DISTRICT 4**

FRANKLIN COUNTY (part)

Blendon Township (part)

Precincts A, E, F

Precinct B (part)

Note: Excludes noncontiguous portion circumscribed by Columbus Ward 82 Precinct L

Precinct C (part)

Note: Excludes all noncontiguous portions except for the portion that shares a border with Precinct F

Precinct D (part)

Note: Excludes the noncontiguous portions circumscribed by Columbus

Columbus (part)

Ward 46 (part)

Precincts E, F, G, M

Ward 82 (part)

Precincts E, F, I, J, N

Gahanna

Jefferson Township (part)

Precincts A, B, C, D, E, F, G, I, J

Precinct H (part)

Note: Excludes westernmost noncontiguous portion that borders

Columbus Ward 46 Precinct B and Columbus Ward 46 Precinct C

Note: Excludes noncontiguous portion in southern part of Columbus Ward 46 Precinct H but north of Reynoldsburg Ward 2 Precinct G that also touches Columbus Ward 84 Precinct D

Note: Excludes the noncontiguous portions that border Reynoldsburg

Ward 2 Precincts A and G

Note: Excludes the three noncontiguous portions that border Reynoldsburg

Ward 2 Precinct G that are not otherwise noted above

New Albany (part)

Note: Excludes the noncontiguous portion circumscribed by Columbus Ward 82

Precinct H

Plain Township (part)

Precinct B

Precinct A (part)

Note: Excludes noncontiguous portions circumscribed by Columbus Ward 73

Note: Excludes noncontiguous portions circumscribed by Columbus Ward 82 notwithstanding the note below

Note: Includes the two noncontiguous portions circumscribed by or that border Columbus Ward 82 Precinct I

Sharon Township (part)

Precinct A (part)

Note: Excludes noncontiguous portions that border or are circumscribed by Columbus Ward 71 Precinct A or Columbus Ward 71 Precinct B or Columbus Ward 72 Precinct F

Note: Excludes the noncontiguous portions circumscribed by Columbus

Ward 61

Note: Excludes the noncontiguous portion that borders Columbus Ward 54

Precinct C and Columbus Ward 30 Precinct A

Westerville

#### **HOUSE DISTRICT 5**

FRANKLIN COUNTY (part)

Canal Winchester

Columbus (part)

Ward 49, 86

Ward 29 (part)

Precincts B, C, D

Ward 37 (part)

Precinct C (part)

Note: Excludes census blocks: 390490083802063

390490083802064

390490083802065

390490083802072

390490083802073

390490083802074

390490083802075

Ward 45 (part)

Precincts E, G, I, J, L

Ward 85 (part)

Precincts C. D

Franklin Township (part)

Precinct D (part)

Note: Includes the noncontiguous portions circumscribed by Columbus

Ward 37 Precinct C

Note: Includes the noncontiguous portions that border Columbus Ward 37

Precinct C and Columbus Ward 37 Precinct B

Groveport

Hamilton Township (part)

Note: Excludes the noncontiguous portion circumscribed by Columbus Ward 50

Jackson Township (part)

Precinct A (part)

Note: Includes the noncontiguous portion circumscribed by Columbus

Ward 37 Precinct C

Jefferson Township (part)

Precinct H (part)

Note: Includes the noncontiguous portions that border Reynoldsburg Ward

2 Precincts A and G

Note: Includes the three noncontiguous portions that border Reynoldsburg

Ward 2 Precinct G but do not border Columbus Ward 84 Precinct D

Lithopolis Lockbourne Madison Township (part) Precinct A, B, E, F, G, H Precinct C (part) Note: Excludes the noncontiguous portion circumscribed by Columbus Ward 85 Precinct A Note: Excludes the northernmost noncontiguous portion that borders Columbus Ward 85 Precinct B Precinct D (part) Note: Excludes the northernmost noncontiguous portion Obetz Reynoldsburg Truro Township (part) Precinct A (part) Note: Excludes westernmost noncontiguous portions circumscribed by Columbus Ward 84 **HOUSE DISTRICT 6** FRANKLIN COUNTY (part) Columbus (part) Wards 11, 36, 57, 58, 67 Ward 31 (part) Precincts B, D Ward 32 (part) Precinct C Ward 37 (part) Precincts D, E Ward 38 (part) Precincts A, C Ward 78 (part) Precincts B, C, D, E, F, G, H, I Franklin Township (part) Precincts A, B, E, F Precinct C (part) Note: Excludes noncontiguous portion circumscribed by Columbus Ward 10 Precinct B Note: Excludes noncontiguous portion circumscribed by Columbus Ward 10 Precinct D Note: Excludes noncontiguous portions circumscribed by Columbus Ward 77 Precinct A Precinct D (part) Note: Excludes the noncontiguous portions circumscribed by Columbus Ward 37 Precinct C

Note: Excludes the noncontiguous portions that border Columbus Ward 37

Precinct B and Columbus Ward 37 Precinct C

Note: Excludes the noncontiguous portion circumscribed by Columbus

Ward 37 Precinct B

Jackson Township (part)

Precinct A (part)

Note: Includes noncontiguous portions circumscribed by Columbus Ward 58 Precinct J

Note: Includes noncontiguous portions that borders both Columbus Ward 37 Precinct E and Columbus Ward 58 Precinct H

Note: Includes noncontiguous portion that borders both Columbus Ward 58 Precinct J and Franklin Township Precinct A but does not border Columbus Ward 79 Precinct B

Prarie Township (part)

Precincts D, F, G, H, I, J

Precinct C (part)

Note: Includes the noncontiguous portions circumscribed by all Precincts of Columbus Ward 78 except Precinct A.

Note: Includes the noncontiguous portion that shares a border with Columbus Ward 78 Precinct A and Columbus Ward 78 Precinct F Note: Includes the noncontiguous portion that shares a border with Precinct F and Precinct G

Note: Includes the noncontiguous portion that borders Columbus Ward 78 Precinct A and Columbus Ward 78 Precinct G

Precinct E (part)

Note: Includes the noncontiguous portion circumscribed by Columbus Ward 78 Precinct H

Precinct K (part)

Note: Includes the noncontiguous portion bordering Columbus Ward 67 Precinct B

Valleyview

#### **HOUSE DISTRICT 7**

FRANKLIN COUNTY (part)

Clinton Township (part)

Precinct C

Precinct A (part)

Note: Includes noncontiguous portion that borders Columbus Ward 22

Precinct D and Columbus Ward 43 Precinct A

Note: Includes noncontiguous portion that borders Columbus Ward 22

Precinct E and Columbus Ward 43 Precinct B

Columbus (part)

Wards 10, 15, 16, 18, 19, 20, 33, 39, 40, 41, 43, 70

Ward 77 (part)

Precincts A, B, C

Franklin Township (part)

Precinct C (part)

Note: Includes noncontiguous portion circumscribed by Columbus Ward

10 Precinct B

Note: Includes noncontiguous portion circumscribed by Columbus Ward

10 Precinct D

Note: Includes noncontiguous portions circumscribed by Columbus Ward

77 Precinct A

Grandview Heights

Marble Cliff

Norwich Township (part)

Precinct A (part)

Note: Includes noncontiguous portion circumscribed by Columbus Ward

77 Precinct A

Note: Includes noncontiguous portions that border both Columbus Ward

77 Precinct A and Franklin Township Precinct C

Note: Includes noncontiguous portion that borders both Columbus Ward

77 Precinct B and Columbus Ward 10 Precinct D

Perry Township (part)

Precinct C (part)

Note: Includes the southernmost noncontiguous portion that borders

Columbus Ward 77 Precinct C

#### **HOUSE DISTRICT 8**

FRANKLIN COUNTY (part)

Clinton Township (part)

Precinct A (part)

Note: Includes noncontiguous portion circumscribed by Columbus Ward 22 Precinct D

Note: Includes noncontiguous portion that borders both Columbus Ward 22 Precinct E and Columbus Ward 42 Precinct A

Columbus (part)

Wards 21, 22, 59, 63, 65, 71, 72, 74, 80

Ward 60 (part)

Precincts A, C

Perry Township (part)

Precinct A, D

Precinct B (part)

Note: Excludes noncontiguous portions circumscribed by Columbus Ward 60 Precinct E

Note: Excludes noncontiguous portions circumscribed by Columbus Ward 60 Precinct G

Note: Excludes southernmost noncontiguous portion that borders both Columbus Ward 60 Precinct A and Columbus Ward 60 Precinct C

Note: Excludes noncontiguous portion that borders Columbus Ward 60

Precinct F

Note: Excludes the noncontiguous portion that borders both Columbus Ward 60 Precinct G and Worthington Ward 1 Precinct C

Precinct C (part)

Note: Excludes the noncontiguous portions circumscribed by Columbus Ward 60

Note: Excludes the noncontiguous portion that borders Columbus Ward 64 Precinct B and Columbus Ward 64 Precinct E and Columbus Ward 64 Precinct F

Note: Excludes the noncontiguous portion that borders Columbus Ward 64 Precinct A and Columbus Ward 64 Precinct B

Note: Excludes the southernmost noncontiguous portion that borders Columbus Ward 77 Precinct C

Riverlea

Sharon Township (part)

Precinct B

Precinct A (part)

Note: Includes noncontiguous portions that border or are circumscribed by Columbus Ward 71 Precinct A or Columbus Ward 71 Precinct B or Columbus Ward 72 Precinct F

Worthington

#### **HOUSE DISTRICT 9**

```
FRANKLIN COUNTY (part)
```

Blendon Township (part)

Precinct B (part)

Note: Includes noncontiguous portion circumscribed by Columbus Ward 82 Precinct L

Precinct C (part)

Note: Includes all noncontiguous portions except for the portion that shares a border with Precinct F

Precinct D (part)

Note: Includes the noncontiguous portions circumscribed by Columbus

Columbus (part)

Wards 30, 52, 53, 54, 61, 62, 66, 73, 81

Ward 82 (part)

Precincts A, B, C, D, G, H, K, L, M, O

Minerva Park

New Albany (part)

Note: Includes the noncontiguous portion circumscribed by Columbus Ward 82

Precinct H

Plain Township (part)

Precinct A (part)

Note: Includes the noncontiguous portions circumscribed by Columbus

Ward 73

Note: Includes the noncontiguous portions circumscribed by Columbus

Ward 82

Note: the above note does not apply to noncontiguous portions that are

circumscribed by or border Columbus Ward 82 Precinct I

Sharon Township (part)

Precinct A (part)

Note: Includes the noncontiguous portions circumscribed by Columbus

Ward 61

Note: Includes the noncontiguous portion that borders Columbus Ward 54

Precinct C and Columbus Ward 30 Precinct A

# **HOUSE DISTRICT 10**

FRANKLIN COUNTY (part)

Brown Township

Columbus (part)

Wards 75, 76, 79, 87

Ward 37 (part)

Precinct C (part)

Note: Includes census blocks: 390490083802063

390490083802064 390490083802065 390490083802072

390490083802073 390490083802074 390490083802075

Ward 77 (part)

Precincts D, E

Ward 78 (part)

Precinct A

**Grove City** 

Harrisburg

Jackson Township (part)

Precincts B, C, D

Precinct A (part)

Note: Excludes noncontiguous portions circumscribed by Columbus Ward 58 Precinct J

Note: Excludes noncontiguous portions that share a border with both Columbus Ward 58 Precinct H and Columbus Ward 37 Precinct E Note: Excludes noncontiguous portion that shares a border with both

Columbus Ward 58 Precinct J and Franklin Township Precinct A but does not border Columbus Ward 79 Precinct B

Norwich Township (part)

Precinct D

Precinct A (part)

Note: Excludes noncontiguous portion circumscribed by Columbus Ward 77 Precinct A

Note: Excludes noncontiguous portions that border both Columbus Ward 77 Precinct A and Franklin Township Precinct C

Note: Excludes noncontiguous portion that borders both Columbus Ward 77 Precinct B and Columbus Ward 10 Precinct D

Note: Excludes noncontiguous portion circumscribed by Hilliard

Note: Excludes noncontiguous portion that borders both Brown Township

Precinct B and Hilliard Ward 4 Precinct B

Note: Excludes 2 noncontiguous portions North of Hilliard Ward 1 Precinct G

Pleasant Township

Prarie Township (part)

Precincts A, B, L, M

Precinct C (part)

Note: Excludes the noncontiguous portions circumscribed by all Precincts of Columbus Ward 78 except Precinct A.

Note: Excludes the noncontiguous portion that shares a border with Columbus Ward 78 Precinct A and Columbus Ward 78 Precinct F

Note: Excludes the noncontiguous portion that shares a border with

Precinct F and Precinct G

Note: Excludes the noncontiguous portion that borders Columbus Ward 78 Precinct A and Columbus Ward 78 Precinct G

Precinct E (part) Note: Excludes the noncontiguous portion circumscribed by Columbus Ward 78 Precinct H Precinct K (part) Note: Excludes the noncontiguous portion bordering Columbus Ward 67 Urbancrest **HOUSE DISTRICT 11** FRANKLIN COUNTY (part) Brown Township (part) Note: Includes noncontiguous portion circumscribed by Hilliard Columbus (part) Ward 64 Ward 60 (part) Precincts B, D, E, F, G Ward 69 (part) Precincts B, C, D, E, F, G, H, J, N Ward 77 (part) Precinct F Hilliard Norwich Township (part) Precincts B, C Precinct A (part) Note: Includes noncontiguous portions circumscribed by Hilliard Note: Includes noncontiguous portion that borders both Brown Township Precinct B and Hilliard Ward 4 Precinct B Note: Includes 2 noncontiguous portions North of Hilliard Ward 1 Precinct G Perry Township (part) Precinct B (part) Note: Includes noncontiguous portions circumscribed by Columbus Ward 60 Precinct E Note: Includes noncontiguous portions circumscribed by Columbus Ward 60 Precinct G Note: Includes the southernmost noncontiguous portion that borders both Columbus Ward 60 Precinct A and Columbus Ward 60 Precinct C Note: Includes noncontiguous portion that borders Columbus Ward 60 Precinct F Note: Includes the noncontiguous portion that borders both Columbus Ward 60 Precinct G and Worthington Ward 1 Precinct C

Note: Includes the noncontiguous portions circumscribed by Columbus

Precinct C (part)

Ward 60

Note: Includes the noncontiguous portion that borders Columbus Ward 64 Precinct B and Columbus Ward 64 Precinct E and Columbus Ward 64 Precinct F

Note: Includes the noncontiguous portion that borders Columbus Ward 64 Precinct A and Columbus Ward 64 Precinct B

Upper Arlington

Washington Township (part)

Note: Includes noncontiguous portion circumscribed by Columbus Ward 69 Precinct J

Note: Includes noncontiguous portion that borders Hilliard Ward 2

Precinct E and Columbus Ward 69 Precinct N

# **HOUSE DISTRICT 12**

**UNION COUNTY** 

```
FRANKLIN COUNTY (part)
```

Columbus (part)

Ward 69 (part)

Precincts A, I, K, L, M

Dublin

Washington Township (part)

Note: Excludes noncontiguous portion circumscribed by Columbus Ward 69

Precinct J

Note: Excludes noncontiguous portion that borders Hilliard Ward 2 Precinct E

and Columbus Ward 69 Precinct N

#### **HOUSE DISTRICT 13**

CUYAHOGA COUNTY (part)

Cleveland (part)

Wards 13, 14

Ward 11 (part)

Precincts B, C, D, E, F, G, H, I, J, K, L, M, N, O, P

Precinct A (part)

Note: Includes census blocks: 390351964002022

390351964002023

390351964002024

390331904002024

390351964002025

390351964003002

390351964003003

390351964003005

390351964003008

Ward 12 (part)

Precinct A

Lakewood

Linndale

#### **HOUSE DISTRICT 14**

CUYAHOGA COUNTY (part)

Berea Brook Park Cleveland (part)

> Wards 16, 17 Ward 11 (part)

> > Precinct A (part)

Note: Includes census blocks: 390351964002026

390351964002027 390351964003001 390351964003004 390351964003006 390351964003007

Middleburg Heights Olmsted Falls Olmsted Township

# **HOUSE DISTRICT 15**

CUYAHOGA COUNTY (part)

Brooklyn Parma

Parma Heights

Seven Hills

#### **HOUSE DISTRICT 16**

**CUYAHOGA COUNTY (part)** 

Bay Village Fairview Park North Olmsted Rocky River Westlake

# **HOUSE DISTRICT 17**

CUYAHOGA COUNTY (part)

Brecksville

**Broadview Heights** 

Brooklyn Heights

Cuyahoga Heights

Independence

Newburgh Heights

North Royalton

Strongsville

Valley View

```
HOUSE DISTRICT 18
```

```
CUYAHOGA COUNTY (part)
```

Cleveland (part)

Wards 2, 4, 5, 6

Ward 1 (part)

Precincts A, B, C, D, E, F, G, H, I, J, K, L, M, O, R, S, T

Ward 9 (part)

Precincts L, P, R

Precinct H (part)

Note: Includes census block 390351183012007

Precinct I (part)

Note: Includes census blocks: 390351183013012

390351183013014 390351183013015 390351183013016 390351183013017 390351183013018

Precinct K (part)

Note: Includes census blocks: 390351991001005

390351991002019

Ward 12 (part)

Note: Excludes Precinct A

# **HOUSE DISTRICT 19**

```
CUYAHOGA COUNTY (part)
```

Euclid

Gates Mills

**Highland Heights** 

Lyndhurst

Mayfield

Richmond Heights

South Euclid

University Heights

# **HOUSE DISTRICT 20**

**CUYAHOGA COUNTY (part)** 

Bratenahl

Cleveland (part)

Wards 3, 7, 8, 10, 15

Ward 9 (part)

Precincts A, B, C, D, E, F, G, J, M, N, O, Q, S, T, U, V, W, X

Precinct H (part)

Note: Includes all census blocks except: 390351183012007

Precinct I (part)

Note: Includes census blocks: 390351183013000

390351183013001

390351183013002

390351183013003

390351183013013

Precinct K (part)

Note: Includes census blocks: 390351991001003

390351991001004

390351991002006

390351991002007

390351991002008

390351991002011

# **HOUSE DISTRICT 21**

CUYAHOGA COUNTY (part)

Beachwood

Cleveland (part)

Ward 1 (part)

Precincts N, P, Q

Cleveland Heights

East Cleveland

**Highland Hills** 

North Randall

Shaker Heights

Warrensville Heights

Woodmere

# **HOUSE DISTRICT 22**

CUYAHOGA COUNTY (part)

Bedford

**Bedford Heights** 

Garfield Heights

**Hunting Valley** 

Maple Heights

Mayfield Heights

Moreland Hills

Orange

Pepper Pike

Solon (part)

Precincts 2A, 2B, 5A, 5B, 7A, 7B

Walton Hills

# **HOUSE DISTRICT 23**

CUYAHOGA COUNTY (part)

Bentleyville

Chagrin Falls

Chagrin Falls Township

Glenwillow

Oakwood

Solon (part)

Precincts 1A, 1B, 3A, 3B, 4A, 4B, 4C, 6A, 6B

# GEAUGA COUNTY (part)

Auburn Township

Bainbridge Township

Burton

**Burton Township** 

Chester Township

Hunting Valley

Newbury Township

Russell Township

South Russell

Troy Township

# SUMMIT COUNTY (part)

**Boston Heights** 

Macedonia

Northfield Center Township

Reminderville

**Twinsburg** 

Twinsburg Township

# **HOUSE DISTRICT 24**

HAMILTON COUNTY (part)

Cincinnati (part)

Wards 6, 8, 10, 11, 16, 17, 18, 19, 20, 21, 22, 25, 26

# **HOUSE DISTRICT 25**

HAMILTON COUNTY (part)

Cincinnati (part)

Wards 7, 14, 15, 23, 24

Columbia Township (part)

Precinct C

Note: Includes noncontiguous portion that borders Norwood Precinct 4C

Elmwood Place

Golf Manor

Lincoln Heights

Mount Healthy

North College Hill

Springfield Township (part)

Precincts E, I, K, L

Wyoming

# **HOUSE DISTRICT 26**

HAMILTON COUNTY (part)

Cincinnati (part)

Wards 1, 2, 3, 4, 5, 9, 12, 13

Columbia Township (part)

Precincts D, E

Norwood

St. Bernard

# **HOUSE DISTRICT 27**

HAMILTON COUNTY (part)

Anderson Township

Columbia Township (part)

Precincts A, B, F, G, H, L

Fairfax

Loveland

Madeira

Marimont

Milford

Newtown

Silverton

Sycamore Township (part)

Precincts C, E, F, G, H, K, L, M, N

Symmes Township

Terrace Park

The Village of Indian Hill

# **HOUSE DISTRICT 28**

HAMILTON COUNTY (part)

Amberly

**Arlington Heights** 

Blue Ash

Deer Park

Evendale

Glendale

Lockland

Montgomery

Reading

Sharonville

Springdale

Springfield Township (part)

Precincts A, B, C, F, G, H, J, M, N, O, P, Q, R, S, U, V, W, X, Y, Z, BB

Sycamore Township (part)

Precincts A, B, D, I, J

Woodlawn

# **HOUSE DISTRICT 29**

HAMILTON COUNTY (part)

Colerain Township

Crosby Township

Fairfield

Forest Park

Greenhills

Harrison

Harrison Township

Springfield Township (part)

Precincts D, T, AA

Whitewater Township

#### **HOUSE DISTRICT 30**

HAMILTON COUNTY (part)

Addyston

Cheviot

Cleves

Delhi Township

Green Township

Miami Township

North Bend

### **HOUSE DISTRICT 31**

SUMMIT COUNTY (part)

Barberton

Bath Township (part)

Precincts A, B, C, E, F, G

Precinct D (part)

Note: Excludes southernmost noncontiguous portion

**Boston Township** 

Clinton

Copley Township

Coventry Township (part)

Note: Includes noncontiguous portion of Precinct E that borders Barberton

Ward 1 Precinct C

Hudson

New Franklin

Northfield

Norton

Peninsula

Richfield

Richfield Township

Sagamore Hills Township

# **HOUSE DISTRICT 32** SUMMIT COUNTY (part) Akron (part) Wards 3, 4, 9 Ward 6 (part) Precincts A, E, F, G, H, J, K, L, M Coventry Township (part) Note: Excludes noncontiguous portions circumscribed by Akron Note: Excludes noncontiguous portion of Precinct E that borders Barberton Ward 1 Precinct C Green Lakemore Springfield Township **HOUSE DISTRICT 33** SUMMIT COUNTY (part) Akron (part) Wards 1, 2, 5, 7, 10 Ward 6 (part) Precincts B, C, D, I Coventry Township (part) Note: Includes noncontiguous portions circumscribed by Akron Mogadore Tallmadge **HOUSE DISTRICT 34** SUMMIT COUNTY (part) Akron (part) Ward 8 Bath Township (part) Precinct H Precinct D (part) Note: Includes southernmost noncontiguous portion Cuyahoga Falls Fairlawn

Munroe Falls Silver Lake Stow

# **HOUSE DISTRICT 35** MONTGOMERY COUNTY (part) **Butler Township** Clay Township Clayton Township Dayton (part) Ward 3 (part) Note: Includes the noncontiguous northernmost portion bordering Vandalia Englewood Harrison Township **Huber Heights** Phillipsburg Riverside (part) Note: Includes the northernmost portions bordering Huber Heights Union Vandalia Verona Wayne

```
HOUSE DISTRICT 36
MONTGOMERY COUNTY (part)
      Dayton (part)
             Wards 8, 9, 10, 14, 20
             Ward 11 (part)
                    Precincts A, C, D
             Ward 19 (part)
                    Precincts B, D
      Jefferson Township (part)
             Note: Includes the noncontiguous portions circumscribed by Dayton
             Note: Includes the easternmost noncontiguous portions that border Moraine
      Kettering
      Moraine
      Oakwood
```

# **HOUSE DISTRICT 37**

MONTGOMERY COUNTY (part)

Carlisle Centerville Farmersville German Township Germantown Jackson Township Miami Township (part) Precincts A, B, D, E, F, G, H, I, J, K, L, M, N, O, P, Q, R, S, T

Precinct C (part)

Note: Includes the noncontiguous portions that border Precinct J

Miamisburg

Springboro

Washington Township

#### **HOUSE DISTRICT 38**

MONTGOMERY COUNTY (part)

Dayton (part)

Wards 1, 2, 4, 5, 6, 7, 12, 13, 15, 16, 17, 18, 21, 22, 23

Ward 3 (part)

Note: Excludes the noncontiguous northernmost portion bordering

Vandalia

Ward 11 (part)

Precinct B

Ward 19 (part)

Precincts A, C

Riverside (part)

Note: Excludes the northernmost portions bordering Huber Heights

Trotwood (part)

Note: Includes the noncontiguous portions circumscribed by Dayton

#### **HOUSE DISTRICT 39**

PREBLE COUNTY

**BUTLER COUNTY (part)** 

Jacksonburg

Madison Township (part)

Note: Includes the noncontiguous portions circumscribed by Trenton

Milford Township

Seven Mile

St. Clair Township (part)

Note: Includes the noncontiguous portion circumscribed by Trenton

Trenton

Wayne Township

#### MONTGOMERY COUNTY (part)

Brookville

Jefferson Township (part)

Note: Excludes the noncontiguous portions circumscribed by Dayton

Note: Excludes the easternmost noncontiguous portions that border Moraine

Miami Township (part)

Precinct C (part)

Note: Excludes the noncontiguous portions that border Precinct J

```
New Lebanon
Perry Township
Trotwood (part)
Note: Excludes the noncontiguous portions circumscribed by Dayton
West Carrollton
```

# **HOUSE DISTRICT 40**

```
LUCAS COUNTY (part)
       Harbor View
       Holland
       Jerusalem Township
       Maumee
       Oregon
       Springfield Township
       Toledo (part)
              Ward 3
              Ward 1 (part)
                     Precincts A, C, D, F, G, H, I, J
              Ward 16 (part)
                     Precincts E, G, H
              Ward 18 (part)
                     Precincts B, D, E
              Ward 23 (part)
                     Precincts B, C, D, F, G, I, J, L
       Washington Township
```

# **HOUSE DISTRICT 41**

```
LUCAS COUNTY (part)
Toledo (part)
Wards 2, 4, 8, 9, 10, 11, 12, 13, 17, 19, 20
Ward 1 (part)
Precincts B, E
Ward 18 (part)
Precincts A, C, F
```

# **HOUSE DISTRICT 42**

```
LUCAS COUNTY (part)
```

Ottawa Hills

Sylvania Township (part)

Note: Includes noncontiguous portion circumscribed by Toledo Ward 23

Toledo (part)

Wards 5, 6, 7, 14, 15, 21, 22, 24

Ward 16 (part)

Precincts A, B, C, D, F, I, J

Ward 23 (part)

Precincts A, E, H, K

# **HOUSE DISTRICT 43**

# HANCOCK COUNTY (part)

Allen Township (part)

Note: Excludes the noncontiguous portion north of Liberty North and south of the northern border of Findlay Ward 7 Precinct A

Arcadia

Cass Township

Fostoria

McComb

Pleasant Township

Portage Township

Van Buren

Washington Township

# LUCAS COUNTY (part)

Berkey

Harding Township

Monclova

Providence Township

Richfield Township

Spencer Township

Swanton

Swanton Township

Sylvania

Sylvania Township (part)

Note: Excludes noncontiguous portion circumscribed by Toledo Ward 23

Waterville

Waterville Township

Whitehouse

#### WOOD COUNTY (part)

Custar

**Grand Rapids** 

Grand Rapids Township

Haskins

Hoytville

Jackson Township

Liberty Township

Middleton Township (part)

Note: Excludes noncontiguous portions circumscribed by Perrysburg

Milton Center

Milton Township

Plain Township (part)

Note: Excludes the noncontiguous portions surrounded by Bowling Green

Note: Excludes the noncontiguous portions that border both Bowling Green and

Center Township

Tontogany

Washington Township

Weston

Weston Township

# **HOUSE DISTRICT 44**

**BUTLER COUNTY (part)** 

College Corner

Fairfield Township (part)

Precincts 1, 2, 3, 4, 5, 6, 7, 8, 9, 10, 11, 12, 13, 15, 16, 17, 18, 19

Hamilton

Hanover Township

Millville

Oxford

Oxford Township

Reily Township

Ross Township (part)

Note: Includes the noncontiguous portion circumscribed by Hamilton

St. Clair Township (part)

Note: Includes the southernmost noncontiguous portion that borders Ross

**Township Precinct 4** 

Note: Includes the noncontiguous portion circumscribed by Hamilton

# **HOUSE DISTRICT 45**

BUTLER COUNTY (part)

Fairfield

Fairfield Township (part)

Precinct 14

Morgan Township

Ross Township (part)

Note: Excludes the noncontiguous portion circumscribed by Hamilton

Sharonville

West Chester Township

### **HOUSE DISTRICT 46**

**BUTLER COUNTY (part)** 

Lemon Township

Liberty Township

Madison Township (part)

Note: Excludes the noncontiguous portions circumscribed by Trenton

Middletown

Monroe

New Miami

St. Clair Township (part)

Note: Excludes the southernmost noncontiguous portion that borders Ross

**Township Precinct 4** 

Note: Excludes the noncontiguous portion circumscribed by Trenton

Note: Excludes the noncontiguous portion circumscribed by Hamilton

# **HOUSE DISTRICT 47**

STARK COUNTY (part)

Canal Fulton

Canton Township (part)

Precincts 2, 4, 5, 7

Precinct 1 (part)

Note: Excludes noncontiguous portions circumscribed by Canton

Precinct 6 (part)

Note: Excludes noncontiguous portion circumscribed by Canton

Note: Excludes northernmost noncontiguous portion bordering Plain

**Township Precinct 23** 

**East Canton** 

Jackson Township (part)

Note: Includes the noncontiguous portions circumscribed by Massillon

Lawrence Township

Louisville

Magnolia

Massillon

Minerva

Nimishillen Township (part)

Precinct 5

Precinct 1 (part)

Note: Includes noncontiguous portions circumscribed by Louisville

Precinct 2 (part)

Note: Includes noncontiguous portions circumscribed by Louisville

Osnaburg Township (part)

Note: Excludes noncontiguous portion circumscribed by Canton

Paris Township

Perry Township (part)

Note: Excludes the two noncontiguous portions of Precinct 4 that border

Tuscarawas Township

Sandy Township

Tuscarawas Township (part)

Precinct 1

Precinct 2 (part)

Note: Includes noncontiguous portions circumscribed by Massillon

Washington Township (part)

Note: Excludes noncontiguous portion circumscribed by Alliance

Waynesburg

# **HOUSE DISTRICT 48**

STARK COUNTY (part)

Alliance

Hartville

Lake Township

Lexington Township

Marlboro Township

Nimishillen Township (part)

Precincts 3, 4, 6, 7

Precinct 1 (part)

Note: Excludes noncontiguous portions circumscribed by Louisville

Precinct 2 (part)

Note: Excludes noncontiguous portions circumscribed by Louisville

North Canton

Plain Township (part)

Precincts 3, 5, 8, 9, 10, 11, 14, 15, 16, 17, 18, 19, 20, 22, 24, 25, 26, 27, 28

Precinct 2 (part)

Note: Includes the noncontiguous portions that border North Canton

Precinct 4B or 4C

Precinct 4 (part)

Note: Excludes the noncontiguous portions circumscribed by Canton

Precinct 6 (part)

Note: Excludes the noncontiguous portion circumscribed by Canton

Precinct 12 (part)

Note: Excludes the noncontiguous portion circumscribed by Canton

Precinct 23 (part)

Note: Excludes the noncontiguous portions circumscribed by Canton

Note: Excludes the noncontiguous portions that border Nimishillen

Precinct 1

Washington Township (part)

Note: Includes noncontiguous portion circumscribed by Alliance

#### **HOUSE DISTRICT 49**

STARK COUNTY (part)

Canton

Canton Township (part)

Precinct 1 (part)

Note: Includes noncontiguous portions circumscribed by Canton

Precinct 3

Precinct 6 (part)

Note: Includes noncontiguous portion circumscribed by Canton

Note: Includes northernmost noncontiguous portion bordering Plain

**Township Precinct 23** 

Hills and Dales

Jackson Township (part)

Note: Excludes the noncontiguous portions circumscribed by Massillon

Meyers Lake

Osnaburg Township (part)

Note: Includes noncontiguous portion circumscribed by Canton

Plain Township (part)

Precincts 1, 7, 13, 21

Precinct 2 (part)

Note: Excludes the noncontiguous portions that border North Canton

Precinct 4B or 4C

Precinct 4 (part)

Note: Includes the noncontiguous portions circumscribed by Canton

Precinct 6 (part)

Note: Includes the noncontiguous portion circumscribed by Canton

Precinct 12 (part)

Note: Includes the noncontiguous portion circumscribed by Canton

Precinct 23 (part)

Note: Includes the noncontiguous portions circumscribed by Canton

Note: Includes the noncontiguous portions that border Nimishillen

Precinct 1

#### **HOUSE DISTRICT 50**

**TUSCARAWAS COUNTY** 

STARK COUNTY (part)

Beach City

Bethlehem Township

Brewster

East Sparta

Navarre

Perry Township (part)

Note: Includes the two noncontiguous portions of Precinct 4 that border

Tuscarawas Township

Pike Township

Sugar Creek Township

Tuscarawas Township (part)

Precincts 3, 4 Precinct 2 (part)

Note: Excludes noncontiguous portions circumscribed by Massillon

Wilmot

#### **HOUSE DISTRICT 51**

LORAIN COUNTY (part)

Carlisle Township (part)

Note: Includes noncontiguous portions circumscribed by Elyria

Eaton Township (part)

Note: Includes noncontiguous portion circumscribed by Elyria

Elyria

Elyria Township

Lorain

Sheffield Township

#### **HOUSE DISTRICT 52**

LORAIN COUNTY (part)

Avon

Avon Lake

Carlisle Township (part)

Note: Excludes noncontiguous portions circumscribed by Elyria

Columbia Township

Eaton Township (part)

Note: Excludes noncontiguous portion circumscribed by Elyria

Grafton (part)

Note: Excludes noncontiguous portion circumscribed by Grafton Township

Precinct 1

North Ridgeville

Sheffield

Sheffield Lake

### **HOUSE DISTRICT 53**

**HURON COUNTY** 

# LORAIN COUNTY (part)

Amherst

Amherst Township

**Brighton Township** 

Brownhelm Township

Camden Township

Grafton (part)

Note: Includes the noncontiguous portion circumscribed by Grafton Township

Precinct 1

Grafton Township

Henrietta Township

**Huntington Township** 

Kipton

LaGrange

LaGrange Township

New Russia Township

Oberlin

Penfield Township

Pittsfield Township

Rochester

Rochester Township

South Amherst

Vermillion

Wellington

Wellington Township

# **HOUSE DISTRICT 54**

WARREN COUNTY (part)

Deerfield Township

Lebanon

Mason

Monroe

South Lebanon

Turtlecreek Township

Union Township

# **HOUSE DISTRICT 55**

WARREN COUNTY (part)

Blanchester

Butlerville

Carlisle

Clear Creek Township

Corwin

Franklin

Franklin Township

Hamilton Township

Harlan Township

Harveysburg

Loveland

Maineville

Massie Township

Middletown

Morrow

Pleasant Plain

Salem Township

Springboro

Washington Township

Wayne Township

Waynesville

# **HOUSE DISTRICT 56**

LAKE COUNTY (part)

Eastlake

Lakeline

Mentor

Mentor-on-the-Lake

Timberlake

Waite Hill

Wickliffe

Willoughby

Willowick

# **HOUSE DISTRICT 57**

ASHTABULA COUNTY (part)

Austinburg Township

Geneva

Geneva-on-the-Lake

Geneva Township

Harpersfield Township

Morgan Township

Rock Creek

# LAKE COUNTY (part)

Concord Township

Fairport Harbor

Grand River

Kirtland

Kirtland Hills

Leroy Township

Madison

Madison Township

North Perry

Painesville

Painesville Township

Perry

Perry Township

Willoughby Hills

# **HOUSE DISTRICT 58**

# MAHONING COUNTY (part)

Austintown Township

Campbell

Coitsville Township

Lowellville

Struthers

Youngstown

# **HOUSE DISTRICT 59**

# COLUMBIANA COUNTY (part)

**Butler Township** 

Knox Township

Minerva

West Township

# MAHONING COUNTY (part)

Alliance

Beaver Township

**Beloit** 

Berlin Township

Boardman

Canfield

Canfield Township

Craig Beach

Ellsworth Township

Fairfield

Goshen Township

Green Township

Jackson Township

Milton Township

New Middletown

Perry

Poland

Poland Township

Sebring

Smith Township

Springfield Township

Washingtonville

# **HOUSE DISTRICT 60**

**DELAWARE COUNTY (part)** 

Ashley

Berlin Township

Brown Township

Concord Township

Delaware

Delaware Township

Dublin

Kingston Township

Liberty Township

Marlboro Township

Ostrander

Oxford Township

**Powell** 

Radnor Township

Shawnee Hills

Scioto Township

Thompson Township

Troy Township

#### **HOUSE DISTRICT 61**

**DELAWARE COUNTY (part)** 

Berkshire Township

Columbus

Galena

Genoa Township

Harlem Township

Orange Township

Porter Township

Sunbury

Trenton Township

Westerville

#### MORROW COUNTY (part)

Bennington Township

Cardington

Cardington Township

**Fulton** 

Harmony Township

Lincoln Township

Marengo

Peru Township

Westfield Township

# **HOUSE DISTRICT 62**

# CLERMONT COUNTY (part)

Goshen Township

Loveland

Miami Township

Milford

Owensville

Stonelick Township

Union Township

# **HOUSE DISTRICT 63**

# **BROWN COUNTY (part)**

Clark Township

Fayetteville

Georgetown

Green Township

Hamersville

Higginsport

Lewis Township

Mount Orab

Perry Township

Pike Township

Pleasant Township

Scott Township

Sterling Township

# CLERMONT COUNTY (part)

Batavia

Batavia Township

Bethel

Chilo

Felicity

Franklin Township

Jackson Township

Monroe Township

Moscow

Neville

New Richmond

Ohio Township

Pierce Township

Tate Township

Washington Township

Wayne Township

Williamsburg

Williamsburg Township

# **HOUSE DISTRICT 64**

TRUMBULL COUNTY (part)

Girard

Howland Township

Hubbard

**Hubbard Township** 

Liberty Township

McDonald

**Niles** 

Vienna Township

Warren

Warren Township (part)

Note: Includes noncontiguous portions circumscribed by the City of Warren

Weathersfield Township

Youngstown

# **HOUSE DISTRICT 65**

PORTAGE COUNTY (part)

Atwater Township

Charlestown Township

Deerfield Township

**Edinburg Township** 

Freedom Township

Garrettsville

Hiram

Hiram Township

Mantua

Mantua Township

Nelson Township

Palmyra Township

Paris Township

Shalersville Township

Windham

Windham Township

# TRUMBULL COUNTY (part)

Bazetta Township

Bloomfield Township

Braceville Township

**Bristol Township** 

**Brookfield Township** 

Champion Township

Courtland

Farmington Township

Fowler Township

Greene Township

Gustavus Township

Hartford Township

Johnston Township

Kinsman Township

Lordstown

Mecca Township

Mesopotamia Township

**Newton Falls** 

Newton Township

Orangeville

Southington Township

Vernon Township

Warren Township (part)

Note: Excludes noncontiguous portions circumscribed by the City of Warren

West Farmington

Yankee Lake

-

### **HOUSE DISTRICT 66**

MEDINA COUNTY (part)

Canaan

Chippewa Lake

Gloria Glens Park

Granger Township

Guilford Township

Harrisville Township

Hinckley Township

Lafayette Township

Lodi

Medina

Medina Township

Montville Township

Rittman

Seville

Sharon Township

Wadsworth

Wadsworth Township

Westfield Center

Westfield Township

York Township (part)

Note: Includes the easternmost noncontiguous portion of Precinct A

Note: Includes the noncontiguous portion touching the northern boundary of

Lafayette Township Precinct D

Note: Includes noncontiguous portions circumscribed by Medina

# **HOUSE DISTRICT 67**

**ASHLAND COUNTY** 

#### MEDINA COUNTY (part)

Brunswick

Brunswick Hills Township

Chatham Township

Homer Township

Litchfield Township

Liverpool Township

Spencer

Spencer Township

York Township (part)

Note: Excludes the easternmost noncontiguous portion of Precinct A

Note: Excludes the noncontiguous portion touching the northern boundary of

Lafayette Township Precinct D

Note: Excludes noncontiguous portions circumscribed by Medina

#### **HOUSE DISTRICT 68**

LICKING COUNTY (part)

Alexandria

Bennington Township

**Burlington Township** 

Granville

Granville Township

Harrison Township (part)

Note: Includes the noncontiguous portion circumscribed by Pataskala

Hartford (Croton)

Hartford Township

Heath

Jersey Township

Johnstown

Liberty Township

Madison Township (part)

Note: Includes noncontiguous portion circumscribed by Newark

McKean Township

Monroe Township

New Albany

Newark

Newark Township

**Newton Township** 

Pataskala (part)

Note: Excludes the south-westernmost noncontiguous portion of Pataskala

Precinct 1B

St. Albans Township

St. Louisville

#### **HOUSE DISTRICT 69**

**COSHOCTON COUNTY** 

**HOLMES COUNTY (part)** 

**Baltic** 

Clark Township

Glenmont

Killbuck

Killbuck Township

Mechanic Township

Richland Township

Walnut Creek Township

LICKING COUNTY (part)

**Bowling Green Township** 

Buckeye Lake

Eden Township

Etna Township

**Fallsbury** 

Franklin Township

Gratiot

Hanover

Hanover Township

Harrison Township (part)

Note: Excludes the noncontiguous portion circumscribed by Pataskala

Hebron

Hopewell Township

Kirkersville

Licking Township

Madison Township (part)

Note: Excludes noncontiguous portion circumscribed by Newark

Mary Ann Township

Pataskala (part)

Note: Includes the south-westernmost noncontiguous portion of Pataskala

Precinct 1B

Perry Township

Reynoldsburg

Union Township

Utica

Washington Township

#### **HOUSE DISTRICT 70**

GREENE COUNTY (part)

Bath Township

Beavercreek

Beavercreek Township

Bellbrook

Caesarscreek Township

Centerville

Dayton

Fairborn

Kettering

Spring Valley

Spring Valley Township

Sugarcreek Township

Wright Patterson AFB

#### **HOUSE DISTRICT 71**

#### **MADISON COUNTY**

#### CLARK COUNTY (part)

Clifton

Enon

Green Township

Harmony Township

Mad River Township

Madison Township

South Charleston

South Vienna

#### GREENE COUNTY (part)

Bowersville

Cedarville

Cedarville Township

Clifton

Jamestown

Jefferson Township

Miami Township

New Jasper Township

Ross Township

Silvercreek Township

Xenia

Xenia Township

Yellow Springs

#### **HOUSE DISTRICT 72**

#### PORTAGE COUNTY (part)

Aurora

Brimfield Township

Franklin Township

Kent

Mogadore

Randolph Township

Ravenna

Ravenna Township

Rootstown

Streetsboro

Suffield Township

Sugar Bush Knolls

Tallmadge

#### **HOUSE DISTRICT 73**

FAIRFIELD COUNTY (part)

**Baltimore** 

Buckeye Lake

Canal Winchester (part)

Note: Excludes the southernmost noncontiguous portion

Carroll

Columbus

Greenfield Township

Lancaster

Liberty Township

Pickerington

Pleasant Township

Pleasantville

Millersport

Reynoldsburg

Thurston

Violet Township (part)

Note: Excludes the southernmost noncontiguous portion of Precinct D that

touches the Franklin County border

Walnut Township

#### **HOUSE DISTRICT 74**

HOCKING COUNTY PICKAWAY COUNTY

#### FAIRFIELD COUNTY (part)

Amanda

Amanda Township

Berne Township

Bloom Township

Bremen

Canal Winchester (part)

Note: Includes the southernmost noncontiguous portion

Clearcreek Township

Hocking Township

Lithopolis

Madison Township

Richland Township

Rush Creek Township

Rushville

Stoutsville

Sugar Grove

Tarlton

Violet Township (part)

Note: Includes the southernmost noncontiguous portion of Precinct D that touches the Franklin County border

West Rushville

#### **HOUSE DISTRICT 75**

CLARK COUNTY (part)

Bethel Township

Catawba

Donnelsville

German Township

Moorefield Township

New Carlisle

North Hampton

Pike Township

Pleasant Township

Springfield

Springfield Township

Tremont City

#### **HOUSE DISTRICT 76**

WOOD COUNTY (part)

Bairdstown

Bloom Township

Bloomdale

**Bowling Green** 

Bradner

Center Township

Cygnet

Fostoria

Freedom Township

Henry Township

Jerry City

Lake Township

Luckey

Middleton Township (part)

Note: Includes noncontiguous portions circumscribed by Perrysburg

Millbury

Montgomery Township

North Baltimore

Northwood

Pemberville

Perry Township

Perrysburg

Perrysburg Township

Plain Township (part)

Note: Includes the noncontiguous portions surrounded by Bowling Green Note: Includes the noncontiguous portions that border both Bowling Green and Center Township

Portage

Portage Township

Risingsun

Rossford

Troy Township

Walbridge

Wayne

Webster Township

West Millgrove

#### **HOUSE DISTRICT 77**

RICHLAND COUNTY

#### **HOUSE DISTRICT 78**

WAYNE COUNTY

#### **HOUSE DISTRICT 79**

CARROLL COUNTY

#### COLUMBIANA COUNTY (part)

Center Township

Columbiana

East Liverpool

East Palestine

Elkrun Township

Fairfield Township

Franklin Township

Hanover Township

Hanoverton

Leetonia

Lisbon

Liverpool Township

Madison Township

Middleton Township

New Waterford

Perry Township

Rogers

Salem

Salem Township

Salineville

St. Clair Township

Summitville

**Unity Township** 

Washington Township

Washingtonville

Wayne Township

Wellsville

Yellow Creek Township

#### **HOUSE DISTRICT 80**

**MIAMI COUNTY** 

#### DARKE COUNTY (part)

Arcanum

**Butler Township** 

Castine

Franklin Township

Gordon

Harrison Township

Hollansburg

Ithaca

Liberty Township

Monroe Township

Neave Township

New Madison

Palestine

Pitsburg

Twin Township

Van Buren Township

Wayne Lakes

#### **HOUSE DISTRICT 81**

FULTON COUNTY HENRY COUNTY

WILLIAMS COUNTY

#### **DEFIANCE COUNTY (part)**

Adams Township

Farmer Township

Milford Township

Ney

Tiffin Township

Washington Township

#### **HOUSE DISTRICT 82**

MERCER COUNTY PAULDING COUNTY VAN WERT COUNTY

#### **DEFIANCE COUNTY (part)**

Defiance

**Defiance Township** 

Delaware Township

Hicksville

Hicksville Township

Highland Township

Mark Township

Noble Township

Richland Township

Sherwood

#### **HOUSE DISTRICT 83**

**PUTNUM COUNTY** 

#### HANCOCK COUNTY (part)

Allen Township (part)

Note: Includes the noncontiguous portion north of Liberty North and south of the northern border of Findlay Ward 7 Precinct A

Amanda Township

Arlington

Benton Ridge

Big Lick Township

Blanchard Township

Bluffton

Delaware Township

Eagle Township

Findlay

Jackson Township

Jenera

Liberty Township

Madison Township

Marion Township

Mount Blanchard

Mount Cory

Orange Township

Rawson

Union Township

Van Buren Township

Vanlue

#### WYANDOT COUNTY (part)

Carey

Crane Township

Crawford Township

Jackson Township

Kirby

Mifflin Township

Richland Township

Ridge Township

Salem Township

Upper Sandusky

Wharton

#### **HOUSE DISTRICT 84**

SHELBY COUNTY

#### AUGLAIZE COUNTY (part)

Clay Township

Duchouquet Township (part)

Note: Includes the noncontiguous portions circumscribed by Wapakoneta

Note: Includes the noncontiguous portion of Precinct E that borders Wapakoneta

Precinct 3A and Wapakoneta Precinct 3B

Note: Includes the noncontiguous portion of Precinct W that borders both

Wapakoneta Precinct 1A and Wapakoneta Precinct 4B

Note: Includes the noncontiguous portion of Precinct W that borders both

Wapakoneta Precinct 4B and Wapakoneta Precinct 3A

German Township

Jackson Township

Minster

New Bremen

New Knoxville

Noble Township (part)

Note: Includes the two noncontiguous portions south of the northern border of St.

Marys Precinct 4A

Pusheta Township

St. Marys

St. Marys Township

Wapakoneta (part)

Note: Excludes the noncontiguous piece of Precinct 2B that is along the western

border of Duchouquet Township Precinct E

Washington Township

#### DARKE COUNTY (part)

Adams Township

Allen Township

Ansonia

Bradford

Brown Township

Burkettsville

Gettysburg

Greenville

Greenville Township

Jackson Township

Mississinawa Township

New Weston

North Star

Osgood

Patterson Township

Richland Township

Rossburg

**Union City** 

Versailles

Wabash Township

Washington Township

Wayne Township

York Township

Yorkshire

#### **HOUSE DISTRICT 85**

CHAMPAIGN COUNTY HARDIN COUNTY LOGAN COUNTY

#### **HOUSE DISTRICT 86**

**ALLEN COUNTY** 

AUGLAIZE COUNTY (part)

Buckland

Cridersville

Duchouquet Township (part)

Note: Excludes the noncontiguous portions circumscribed by Wapakoneta

Note: Excludes the noncontiguous portion of Precinct E that borders Wapakoneta

Precinct 3A and Wapakoneta Precinct 3B

Note: Excludes the noncontiguous portion of Precinct W that borders both

Wapakoneta Precinct 1A and Wapakoneta Precinct 4B

Note: Excludes the noncontiguous portion of Precinct W that borders both

Wapakoneta Precinct 4B and Wapakoneta Precinct 3A

Goshen Township

Logan Township

Moulton Township

Noble Township (part)

Note: Excludes the two noncontiguous portions south of the northern border of St.

Marys Precinct 4A

Salem Township

Union Township

Wapakoneta (part)

Note: Only includes the noncontiguous piece of Precinct 2B that is along the

western border of Duchouquet Township Precinct E

Wayne Township

Waynesfield

#### **HOUSE DISTRICT 87**

CRAWFORD COUNTY

**MARION COUNTY** 

#### WYANDOT COUNTY (part)

Antrim Township

Eden Township

Harpster

Marseilles

Marseilles Township

Nevada

Pitt Township

Sycamore

Sycamore Township

Tymochtee Township

#### **HOUSE DISTRICT 88**

SANDUSKY COUNTY SENECA COUNTY

#### **HOUSE DISTRICT 89**

ERIE COUNTY OTTAWA COUNTY

#### **HOUSE DISTRICT 90**

ADAMS COUNTY SCIOTO COUNTY

#### **BROWN COUNTY (part)**

Aberdeen

Byrd Township

Eagle Township

Franklin Township

**Huntington Township** 

Jackson Township

Jefferson Township

Ripley

Russellville

Sardinia

Union Township

Washington Township

#### **HOUSE DISTRICT 91**

CLINTON COUNTY FAYETTE COUNTY HIGHLAND COUNTY

#### **HOUSE DISTRICT 92**

GALLIA COUNTY ROSS COUNTY VINTON COUNTY

#### **HOUSE DISTRICT 93**

JACKSON COUNTY LAWRENCE COUNTY PIKE COUNTY

#### **HOUSE DISTRICT 94**

ATHENS COUNTY MEIGS COUNTY MORGAN COUNTY

#### WASHINGTON COUNTY (Part)

Barlow Township

Belpre

Belpre Township

Decatur Township

**Dunham Township** 

Fairfield Township

Palmer Township

Warren Township

Wesley Township

#### **HOUSE DISTRICT 95**

GUERNSEY COUNTY HARRISON COUNTY NOBLE COUNTY

#### **BELMONT COUNTY (part)**

Fairview

Flushing

Flushing Township

Holloway

Kirkwood Township

Morristown

Richland Township

St. Clairsville

Union Township

Wheeling Township

#### WASHINGTON COUNTY (part)

Adams Township

Aurelius Township

Beverly

Fearing Township

Grandview Township

Independence Township

Lawrence Township

Liberty Township

Lowell

Lower Salem

**Ludlow Township** 

Macksburg

Marietta

Marietta Township

Matamoras

Muskingum Township

Newport Township

Salem Township

Waterford Township

Watertown Township

#### **HOUSE DISTRICT 96**

JEFFERSON COUNTY MONROE COUNTY

#### **BELMONT COUNTY (part)**

Barnesville

Bellaire

Belmont

Bethesda

Bridgeport

Brookside

Colerain Township

Goshen Township

Martins Ferry

Mead Township

Pease Township

**Powhatan Point** 

Pultney Township

Shadyside

Smith Township

Somerset Township

Warren Township

Washington Township

Wayne Township

Wilson

York Township

Yorkville

#### **HOUSE DISTRICT 97**

MUSKINGUM COUNTY PERRY COUNTY

#### **HOUSE DISTRICT 98**

KNOX COUNTY

#### **HOLMES COUNTY (part)**

Berlin Township

Hardy Township

Holmesville

Knox Township

Loudonville

Millersburg

Monroe Township

Nashville

Paint Township

Prairie Township

Ripley Township

Salt Creek Township

Washington Township

#### MORROW COUNTY (Part)

Canaan Township

Chester Township

Chesterville

Congress Township

Edison

Franklin Township

Galion

Gilead Township

Mount Gilead

North Bloomfield Township

Perry Township

South Bloomfield Township

Sparta

Troy Township

Washington Township

#### **HOUSE DISTRICT 99**

ASHTABULA COUNTY (part)

Andover

Andover Township

Ashtabula

Ashtabula Township

Cherry Valley Township

Colebrook Township

Conneaut

Denmark Township

**Dorset Township** 

Hartsgrove

Jefferson

Jefferson Township

Kingsville Township

Lenox Township

Monroe Township

New Lyme Township

North Kingsville

Orwell

Orwell Township

Pierpont Township

Plymouth Township

Richmond Township

Roaming Shores

Rome Township

Saybrook Township

Sheffield Township

Trumbull Township

Wayne Township

Williamsfield Township

Windsor Township

#### GEAUGA COUNTY (part)

Aquilla

Chardon

Chardon Township

Claridon Township

Hambden Township

Huntsburg Township

Middlefield

Middlefield Township

Montville Township

Munson Township

Parkman Township

Thompson Township

Ohio's 33 Senate districts are comprised of the following Ohio House districts.

Senate District 1:	House Districts 81, 82, 83	
Senate District 2:	House Districts 43, 76, 89	
Senate District 3:	House Districts 4, 5, 6	
Senate District 4:	House Districts 44, 45, 46	
Senate District 5:	House Districts 35, 39, 80	
Senate District 6:	House Districts 36, 37, 38	
Senate District 7:	House Districts 27, 54, 55	
Senate District 8:	House Districts 28, 29, 30	
Senate District 9:	House Districts 24, 25, 26	
Senate District 10:	House Districts 70, 71, 75	
Senate District 11:	House Districts 40, 41, 42	
Senate District 12:	House Districts 84, 85, 86	
Senate District 13:	House Districts 51, 52, 53	
Senate District 14:	House Districts 62, 63, 90	
Senate District 15:	House Districts 1, 2, 3	
Senate District 16:	House Districts 10, 11, 12	
Senate District 17:	House Districts 91, 92, 93	
Senate District 18:	House Districts 56, 57, 99	Assigned to Senator Cirino
Senate District 19:	House Districts 60, 61, 98	
Senate District 20:	House Districts 73, 74, 97	
Senate District 21:	House Districts 19, 21, 22	
Senate District 22:	House Districts 66, 67, 78	Assigned to Senator Romanchuk
Senate District 23:	House Districts 13, 18, 20	_
Senate District 24:	House Districts 14, 15, 16	Assigned to Senator Dolan
Senate District 25:	House Districts 7, 8, 9	-
Senate District 26:	House Districts 77, 87, 88	Assigned to Senator Reineke
Senate District 27:	House Districts 17, 23, 31	_
Senate District 28:	House Districts 32, 33, 34	
Senate District 29:	House Districts 47, 48, 49	
Senate District 30:	House Districts 94, 95, 96	
Senate District 31:	House Districts 50, 68, 69	
Senate District 32:	House Districts 64, 65, 72	Assigned to Senator O'Brien
Senate District 33:	House Districts 58, 59, 79	-

All of the above assignments of Senators are made pursuant to Section 5, Article XI of the Ohio Constitution.

#### **Statistical Information – Ohio House Districts**

House District	Population	Deviation
1	115,498	-3.09%
2	117,559	-1.37%
3	114,104	-4.26%
4	114,500	-3.93%
5	116,735	-2.06%
6	115,517	-3.08%
7	115,170	-3.37%
8	115,189	-3.35%
9	120,997	1.52%
10	113,326	-4.92%
11	114,236	-4.15%
12	113,760	-4.55%
13	124,554	4.50%
14	125,064	4.93%
15	125,088	4.95%
16	121,879	2.26%
17	124,819	4.73%
18	123,226	3.39%
19	124,679	4.61%
20	125,098	4.96%
21	122,023	2.38%
22	124,633	4.57%
23	122,775	3.01%
24	123,469	3.59%
25	123,568	3.68%
26	124,802	4.71%
27	116,286	-2.43%
28	114,050	-4.31%
29	114,653	-3.80%
30	113,811	-4.51%
31	124,467	4.43%
32	122,679	2.93%
33	123,791	3.86%
34	121,807	2.20%
35	121,171	1.67%

36	114,991	-3.52%
37	125,125	4.98%
38	122,075	2.42%
39	116,366	-2.37%
40	113,280	-4.96%
41	113,996	-4.35%
42	115,350	-3.22%
43	115,804	-2.84%
44	123,473	3.60%
45	123,472	3.60%
46	121,992	2.35%
47	115,745	-2.89%
48	113,975	-4.37%
49	124,555	4.50%
50	113,841	-4.48%
51	125,115	4.97%
52	124,642	4.58%
53	121,772	2.17%
54	121,704	2.11%
55	120,633	1.21%
56	124,454	4.42%
57	124,671	4.60%
58	116,292	-2.43%
59	123,105	3.29%
60	113,964	-4.38%
61	113,860	-4.47%
62	124,425	4.40%
63	113,544	-4.73%
64	124,731	4.65%
65	117,025	-1.81%
66	116,342	-2.39%
67	118,575	-0.51%
68	115,385	-3.19%
69	114,369	-4.04%
70	116,643	-2.13%
71	115,026	-3.49%
72	122,012	2.37%
73	123,971	4.01%
74	121,539	1.97%

75	116100	0.550/
	116,122	-2.57%
76	116,323	-2.40%
77	124,936	4.82%
78	116,894	-1.92%
79	117,815	-1.15%
80	124,211	4.22%
81	113,487	-4.78%
82	122,541	2.81%
83	113,996	-4.35%
84	118,816	-0.31%
85	115,560	-3.04%
86	114,486	-3.94%
87	113,433	-4.83%
88	113,965	-4.38%
89	115,986	-2.68%
90	115,793	-2.85%
91	114,286	-4.11%
92	119,113	-0.06%
93	117,981	-1.01%
94	122,131	2.47%
95	124,027	4.06%
96	124,223	4.23%
97	121,818	2.21%
98	113,571	-4.71%
99	125,112	4.97%

#### **Statistical Information – Ohio Senate Districts**

Senate District	Population	Deviation
1	350,024	-2.11%
2	348,113	-2.64%
3	346,752	-3.02%
4	368,937	3.18%
5	361,748	1.17%
6	362,191	1.30%
7	358,623	0.30%
8	342,514	-4.21%
9	371,839	3.99%
10	347,791	-2.73%
11	342,626	-4.18%
12	348,862	-2.43%
13	371,529	3.91%
14	353,762	-1.06%
15	347,161	-2.91%
16	341,322	-4.54%
17	351,380	-1.73%
18	374,237	4.66%
19	341,395	-4.52%
20	367,328	2.73%
21	371,335	3.85%
22	351,811	-1.61%
23	372,878	4.28%
24	372,031	4.05%
25	351,356	-1.73%
26	352,334	-1.46%
27	372,061	4.06%
28	368,277	3.00%
29	354,275	-0.92%
30	370,381	3.59%
31	343,595	-3.91%
32	363,768	1.74%
33	357,212	-0.10%

# Comparison of OCRC, Sykes, and Wise district plans

Geoff Wise, Ph.D. Cincinnati, OH Submitted 9/7/21

### Background

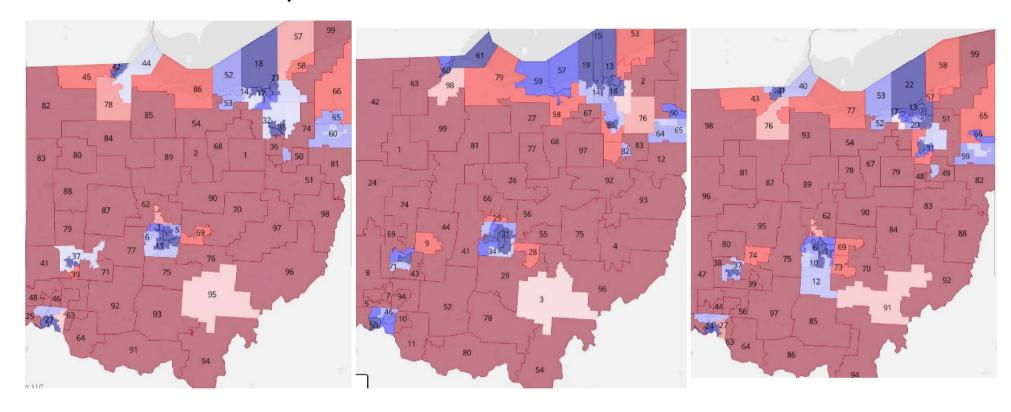
- Article XI of the Ohio Constitution substantially reforms the 2021 process for drawing Ohio Statehouse boundaries
  - The process is charged to an Ohio Redistricting Commission (ORC) comprised of 7 state leaders, with the intent of bipartisan collaboration that does not favor or disfavor a party
  - Multiple constraints were added to minimize slicing of counties, large municipalities, and communities of color
  - Delay in receipt of US Census data has compressed the time to finalize maps
- The ORC has not produced a map by the 9/1/21 deadline
  - The 8/31/21 public meeting of the ORC failed to even set a timetable for meeting the second-round 9/15 deadline
- Several maps were submitted via the ORC's public input portal by 9/1
  - Of particular note were two maps from:
    - ORC co-chair Vernon Sykes (Democrat)
    - the Ohio Citizens' Redistricting Commission, a left-leaning public advocacy group associated with the constitutional reform advocates
  - These maps were guided by Article XI principles, but have some drawbacks

### Why another map?

- The dynamics of the 8/31/21 ORC meeting suggest we are far from a collaborative bipartisan process to meet the mandated deadline
  - As of 9/5/21, there have been no plans proposed from the Republican members of the ORC
- I have analyzed the Sykes and OCRC maps and determined that they have emphasized proportionality over district competitiveness.
  - They also appear unclear on Senate incumbency
- I am therefore proposing a more competitive map that also strikes a more natural balance between GOP and Dem interests.
- To correct weaknesses in my pre-9/1/21 submission, I have redrawn several districts to increase minority empowerment and minimize big-city splits, and specified Senate incumbency

A comparison of my plan to OCRC and Sykes is presented in this document

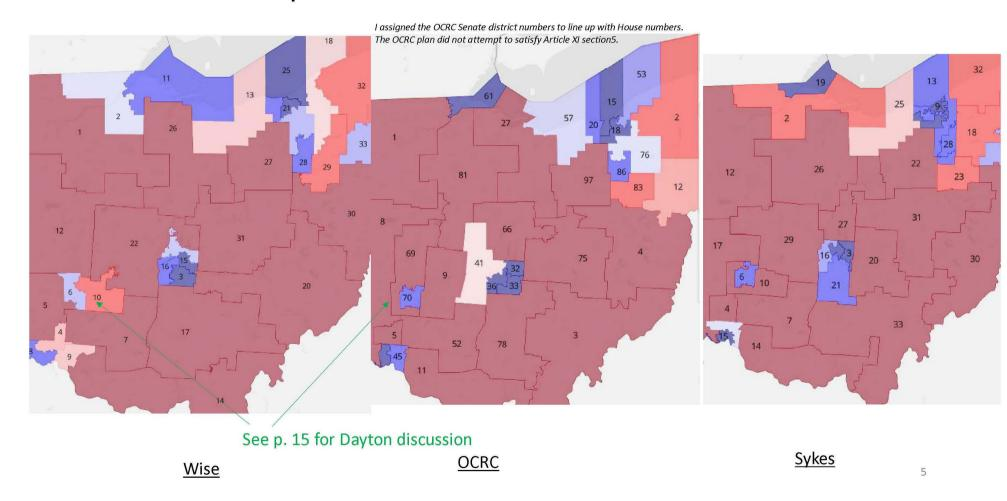
### Visual comparison - Statehouse



<u>Wise</u> <u>OCRC</u> <u>Sykes</u>

4

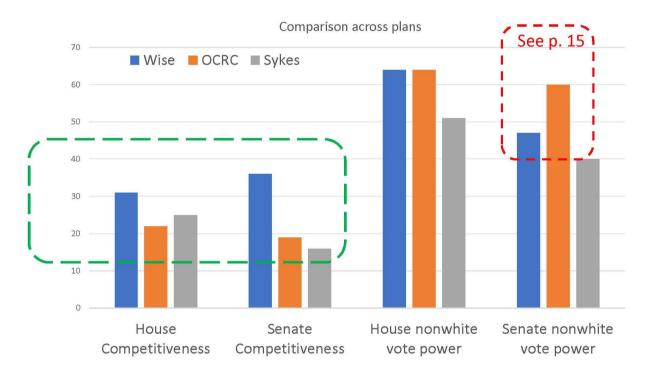
### Visual comparison – State senate



### Quantitative analysis methodology

- My maps, tweaked from my 8/31 submission to improve minority representation, were generated in Dave's Redistricting Analysis (DRA), a common platform for re-districting efforts
- To compare key metrics of map quality, the Sykes and OCRC maps were loaded into DRA from the .csv / .txt files posted to redistricting.ohio.gov/public-input
- According to DavesRedistricting.org, DRA uses the 2020 Census for precinct shape and demographics. The anticipated GOP/Dem two-party vote splits are a composite of the 2016 and 2020 presidential elections, the 2016 and 2018 U.S. Senate elections, and the 2018 Governor + Attorney General election.
- I have a personal contact at DRA who would be happy to walk the ORC through any questions on the analysis algorithms.

### Analysis: competitiveness, minority power



We can significantly increase the number of competitive districts

7

### Detail: Competitive districts

#### **Ohio House**

	Wise	OCRC	Sykes
>55% Dem	22	28	26
50-55% Dem	23	14	17
Likely DEM	22 - 50	28 - 46	26 - 48
45 – 55%	28	18	22
50-55% GOP	5	4	5
>55% GOP	49	53	51
Likely GOP	49 – 77	53 – 71	51 - 73

#### **Ohio Senate**

	Wise	OCRC	Sykes
>55% Dem	9	11	11
50-55% Dem	5	3	3
Likely DEM	5 - 18	11 - 16	11 - 15
45 – 55%	9	5	4
50-55% GOP	4	2	1
>55% GOP	15	17	18
Likely GOP	<i>15 – 24</i>	17 – 21	18 - 22

More seats in play = stronger campaigns & candidates = better government.

8

### Analysis – District shape

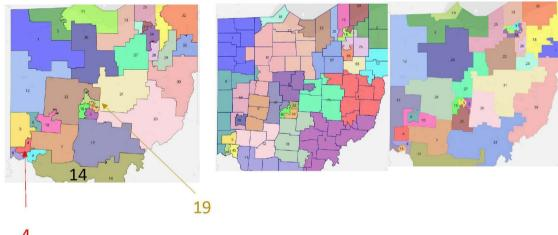
Know It When You See It scores	Wise	OCRC	Sykes
House KIWYSI compactness	56	56	52
Senate KIWYSI compactness	53	62	48

#### For the Senate, I get dinged for:

19: capturing city of Delaware with a N. Columbus district

4: bundling SE Butler w/ N. Hamilton

14: Keeping S. Ohio river area together



# of Big City splits	Wise	OCRC	Sykes
Columbus	10	10	11
Cleveland	3	7	3
Cincinnati	3**	4	2
Toledo	2	2	2
Akron	1	3	1
Dayton	1	2	1
Parma	0	0	0
Canton	0	0	0
Youngstown	0	0	0
Lorain	0	0	0
Hamilton	0	0	0

<sup>\*\*</sup> A tiny piece of Cincinnati was used to foster a competitive GOP district in eastern Hamilton County.

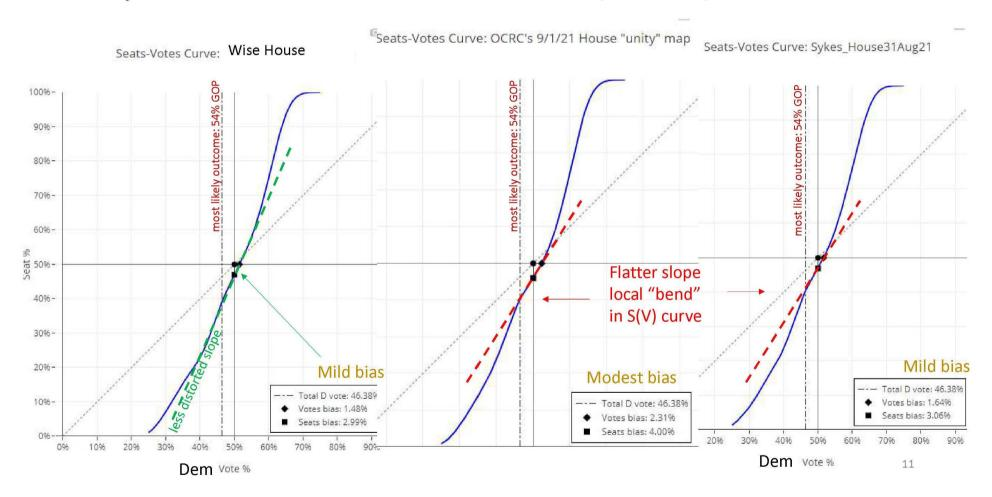
Rural county splits*	Wise	OCRC	Sykes
House	15	21	12
Senate	7	9	6

<sup>\*</sup>Splits are inevitable in urban and suburban counties

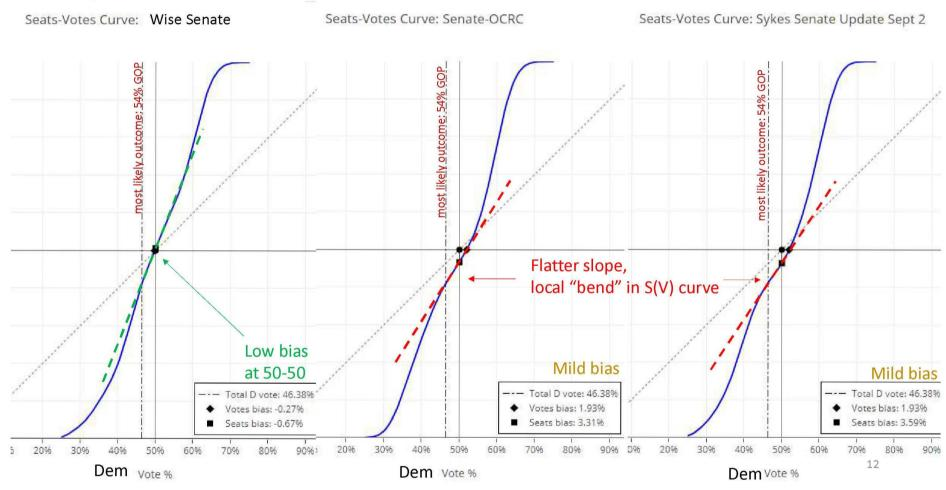
### Analysis: partisan bias

- The main focus of map-making is how votes will translate into seats
  - Often illustrated as a x-y plot of votes → seats (see next 2 pages)
  - Precincts can be "horse-traded" to manipulate this within the politically relevant range
    - To achieve a biased "gerrymandered" result
    - To enforce legal requirements
    - To correct for random fluctuations
  - Making districts more competitive will make the seats more responsive (stronger than proportional) to vote swings
  - Mandating proportionality will
    - Force a "bend" in the votes-seats curve
    - Make it harder for GOP- or Dem-leaning (unbalanced) states to achieve 50% seats at 50% votes
- All three plans have reasonable predicted votes → seats in the politically relevant range
  - Refer back to slide 9 for expected seats table
  - See next two pages for seats-vote curve comparisons

### Analysis: Partisan bias via seats(votes) curves



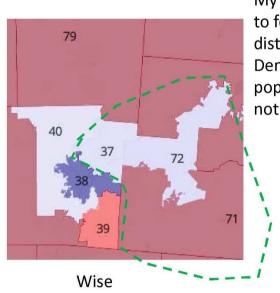
### Analysis: Partisan bias via seats(votes) curves



### Comments on design choices

- District-drawing creates tradeoffs among representation, district shape, partisan bias and competitiveness
- Adhering to municipal non-splitting will drive down compactness and the flexibility to tradeoff other considerations
- Increasing the number of competitive seats naturally makes the seats more responsive to votes (greater than proportional)
- Given the "creative" shapes of 2011 districts and the above constraints, it is unrealistic to also solve perfectly for Senate incumbency

## Why OCRC scores better on Senate representation for nonwhites: Dayton option



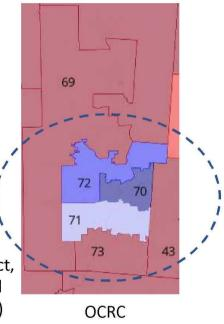
My map pulls district 37 in with 71 & 72 to form a GOP-leaning competitive district. 38+39+40 form a competitive Dem-leaning district with a 32.4% Black population, which is strong but does not qualify as a minority district.

OCRC's map combines 70, 71, 72

Dayton-area House districts into one

37.5% Black Dem-heavy Senate district, surrounded by an irregular, elongated

GOP-dominated district (69 + 73 + 74)



I decided to split Dayton's 2 Statehouse districts into separate Senate districts to increase competition and compactness. The ORC is welcome to reverse the Senate assignments of 37 and 39 if keeping communities together is higher priority.

OCRC's excessive partitioning of Cleveland and Akron may have also been done to boost minority vote power.

## Assigning Senate "incumbency" (Article XI, Section 5)

"At any time the boundaries of senate districts are changed in any general assembly district plan made pursuant to any provision of this article, a senator whose term will not expire within two years of the time the plan becomes effective shall represent, for the remainder of the term for which the senator was elected, the senate district that contains the largest portion of the population of the district from which the senator was elected, and the district shall be given the number of the district from which the senator was elected. If more than one senator whose term will not so expire would represent the same district by following the provisions of this section, the plan shall designate which senator shall represent the district and shall designate which district the other senator or senators shall represent for the balance of their term or terms."

The extreme 2011 Senate district shapes create problems for assigning old districts to new ones. For 11 districts in my plan, the mapping appears straightforward; see next page. For most other districts, it is less clear-cut but there appears to be a lead choice.

The unavoidable problem is in Cuyahoga County. The 2011 map packed Dems (with addition of a western Lake County House district) into three deep blue Senate districts to create a snaky, near-tossup district 24, making it difficult to map onto compact shapes..

See next page for details and a possible solution.

15

## Putting OH Senators in their places

Colored = Wise plan
Black district lines: 2011 map

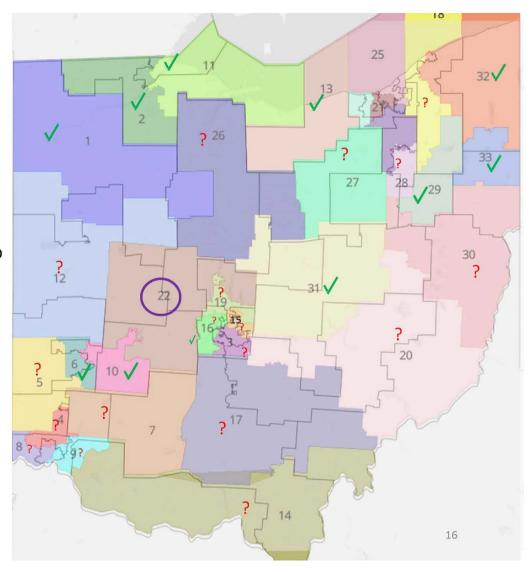
= reasonable 1:1 match

? = imperfect. ? placed in area that seems best overlap

= "orphan" seat

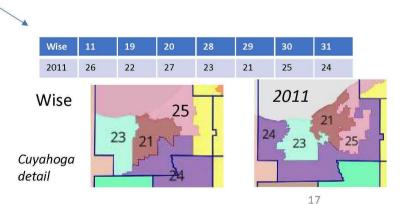
Hamilton, Franklin, Lucas, and Montgomery counties can be mapped reasonably well.

See next page for addressing Cuyahoga County and the "orphan" seat.



### Fixing incumbency problems from 2011 gerrymandering

- Unfortunately, both Senate districts 22 and 26 are held by Senators whose terms continue into 2024, with hometowns in the new #26.
  - Reineke (22) in Tiffin
  - Romanchuk (26) in Ontario
- Ideally, one of these Senators (tentatively Reineke) could agree to represent new #22 through 2024.
- Additionally, Sen. Dolan (current snake#24) must find a new home among new #21,23,24,25. The remaining 3 new seats will then open for 2023.
- Current Senators for districts 4, 8, 12, 14, 18, 20, 22, 26, 28, 30 have imperfect but less problematic new assignments
  - · see previous page



### Assessing political viability

- Publicly available technology has advanced to the point that an obviously biased map will be detected and rejected.
- Voters will reward a transparent process that is faithful to Article XI.
   The reverse of this statement is also true.
- Therefore, it is in the ORC's best interest to follow both the spirit and letter of Article XI
  - GOP members of the ORC may believe they will be punished for adopting a plan proposed by Democrats or left-leaning think tanks
  - The best chance for a 10-year map (accepted by both parties) is a GOP-led proposal that is demonstrably fair

### Files to accompany this submission

- .csv file of precincts → districts for both House and Senate
- Excel file with raw statistical data supporting this analysis

#### Links to Wise maps on Dave's Redistricting app:

Wise competitive House map:

https://davesredistricting.org/maps#viewmap::f8133db6-fa78-4c13-8ac6-b49cf9f3ad0d Wise competitive Senate map:

https://davesredistricting.org/maps#viewmap::ee043422-043d-43af-8058-4d64e87847da

#### My imports of OCRC and Sykes maps into DRA can be found here:

OCRC House: https://davesredistricting.org/maps#viewmap::0daeda07-8e6f-4293-ad84-88bd9a833c0f
OCRC Senate: https://davesredistricting.org/maps#viewmap::cc92ad13-c129-4c8d-b7c0-9ce46c5d5e6f
\*Sykes House: https://davesredistricting.org/maps#viewmap::049a4505-0c99-4850-ac35-42f3cb01218b
\*Sykes Senate: https://davesredistricting.org/maps#viewmap::4eed93ec-eb58-493b-8388-d78a8f625132

<sup>\*</sup>these are from Sykes version2, posted between 9/1 and 9/5/21, which appear similar to 8/31 version1

### Approximate time spent on this effort: 68 hours

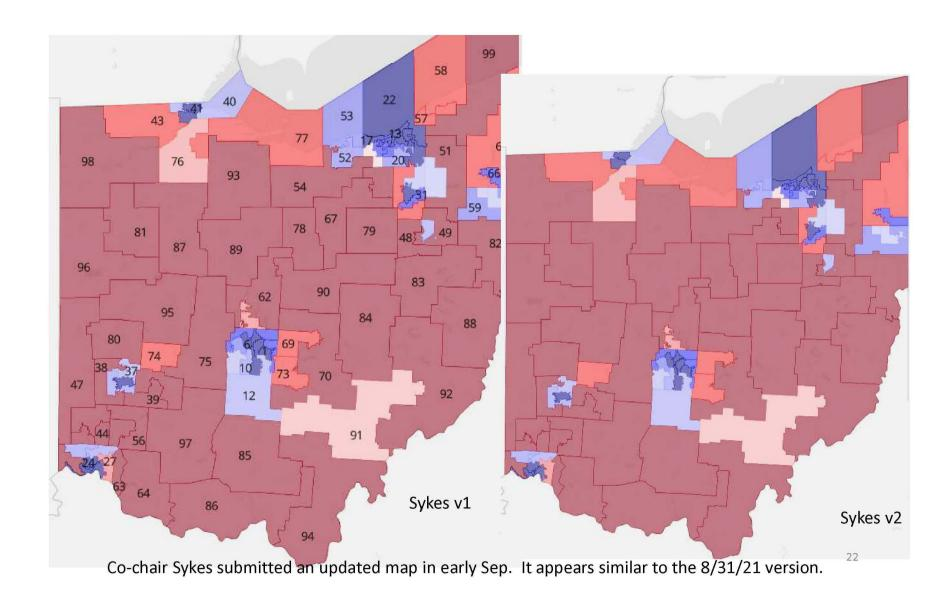
•		Approximate Hours	
	Reading background material (Article XI, public literature on redistricting state-of-the-art)	6	Pre-Census prep work. 26.1 hours Started 8/13/21
	Contacting my House/Senate reps and ORC members to offer my technical assistance – no positive response received	4	
	Capturing my technical assistance as public input to submit to the ORC	8	
	Preparing to speak and attending the 8/24 UC hearing	8	
	Learning to use Dave's Redistricting	0.1	
	Creating House map version 1	10	Census data required: Started 8/25/21 41.5 hours
rted	Converting House v1 to Senate v1	1	
29	Optimizing House for competitiveness, minority splits, etc	14	
	Converting House v2 to Senate v2	0.5	
	Addressing the "Senate incumbency" problem	3	
	Preparing this summary	13	Completed 9/6/21

Respectfully submitted September 7, 2021.

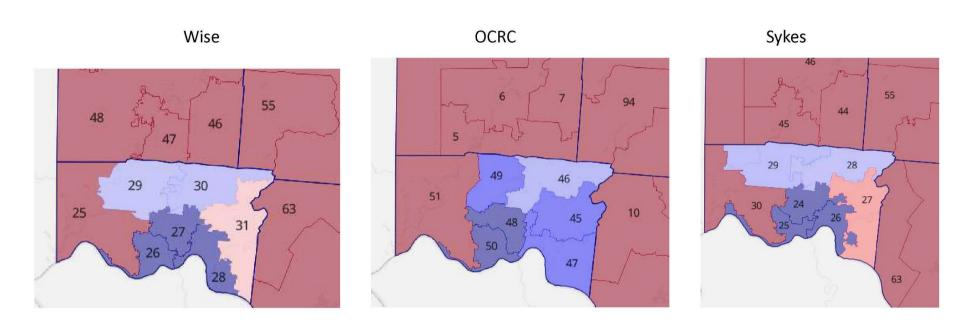
I did not coordinate with any groups or persons in creating these maps or analyses. Any errors are my sole responsibility. Geoff Wise

### Appendix

- Sykes v1 vs. Sykes v2
- Zoom-ins on urban areas
  - (See earlier for Dayton and Cleveland)

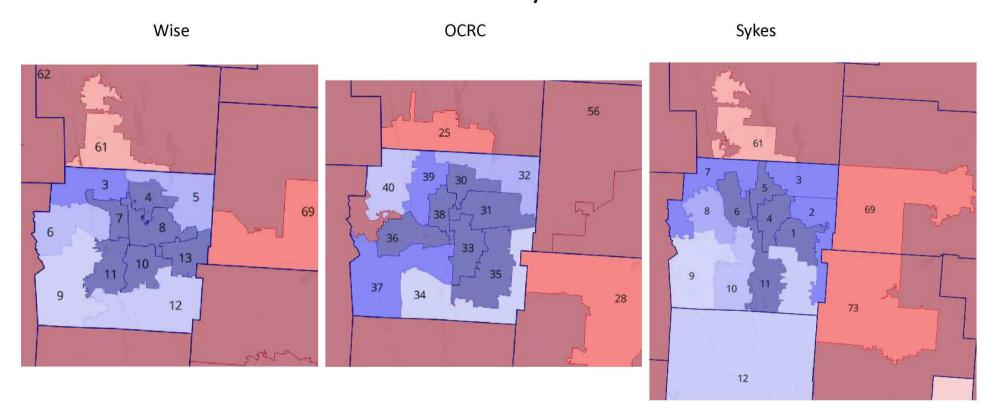


## Urban detail: Hamilton county

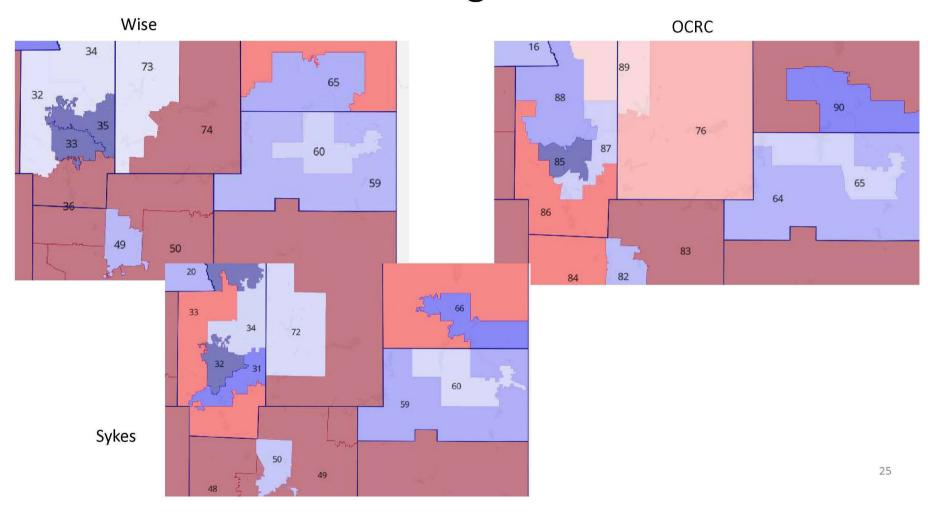


Cuyahoga and Montgomery counties are compared on pp. 14 & 17  $\,^{23}$ 

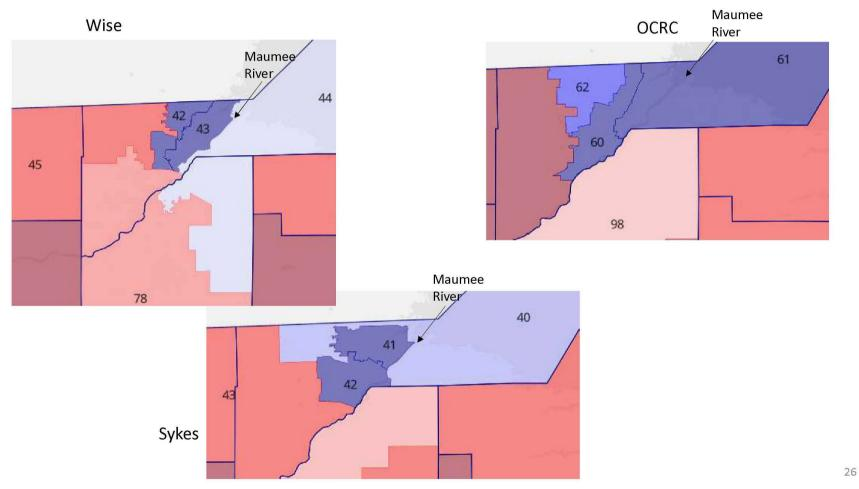
### Urban detail: Franklin county



### Urban detail: Akron-Youngstown



### Urban detail: Toledo area



#### Rule 01 | Establishing authority.

- (A) Article XI, Section 1 of the Ohio Constitution creates the Ohio Redistricting Commission, which is comprised of seven persons who are responsible for the redistricting of the State of Ohio for the general assembly, and, if necessary, for congress. Such persons, collectively, shall be referred to in these rules as "Members" and, individually, as "Member."
- (B) These rules are adopted in compliance with, and under the authority of, Article XI, Section 1 of the Ohio Constitution.
- (C) The rules stated herein, as supplemented by Robert's Rules of Order, shall be the procedural rules for the operation of the Ohio Redistricting Commission.

#### Rule 02 | Notices of meetings and hearings.

- (A) Any person may ascertain the time and place of all regularly scheduled meetings, the time, place, and purpose of all specially scheduled meetings, and the time and place of public hearings of the Ohio Redistricting Commission through one of the following methods:
  - (1) Consulting the website of the Ohio Redistricting Commission at:

#### www.redistricting.ohio.gov

- (2) Consulting the public bulletin boards located outside of the chambers of the Ohio House of Representatives and the Ohio Senate on the second floor of the Ohio Statehouse, Columbus, Ohio 43215.
- (3) Requesting electronic notice of all meetings of the Ohio Redistricting Commission. The Co-Chairs' designated staff shall jointly maintain a list of all persons who have requested such notification. A request for such notification shall:
  - (a) Contain the name of the person making the request and an email address to which electronic notice should be sent;
  - (b) Be sent in writing either:
    - (i) By mail to:

Ohio Redistricting Commission c/o Clerk of the Ohio Senate Ohio Statehouse Columbus, Ohio 43215

(ii) Or, by electronic mail to: meetings@redistricting.ohio.gov

- (c) Be received forty-eight hours prior to any regularly scheduled meeting, specially scheduled meeting, or public hearing.
- (C) In the event of a regularly scheduled meeting, specially scheduled meeting not of an emergency nature, or public hearing, the Co-Chairs' designated staff shall provide notice of such meeting or hearing by providing the notice described in paragraph (A)(1), (A)(2), or (A)(3) of this rule not later than twenty-four hours prior to the meeting or hearing. In the event of a special meeting of an emergency nature, the Co-Chairs' designated staff shall provide notice of such meeting by providing the notice described in paragraph (A)(1), (A)(2), or (A)(3) of this rule. In such event, however, the notice need not be given twenty-four hours prior to the meeting, but shall be given immediately upon the scheduling of such meeting.

#### Rule 03 | Open meetings.

All meetings and public hearings of the Ohio Redistricting Commission shall be held in accordance with the Sunshine Law, section 121.22 of the Revised Code, as amended. All meetings and public hearings of the Ohio Redistricting Commission shall be broadcast by electronic means of transmission using a medium readily accessible by the general public.

#### Rule 04 | Officers; participation of members; minutes.

- (A) The Ohio Redistricting Commission shall have two Co-Chairs selected by the legislative leaders in the Senate and the House of Representatives of each of the two largest political parties represented in the general assembly, acting jointly by political party to serve.
- (B) Each member of the Ohio Redistricting Commission shall be entitled to participate in all voting and debates, regardless of position held on the Commission.
- (C) Minutes of each meeting of the Ohio Redistricting Commission shall be maintained by the Co-Chairs' designated staff. Such minutes shall be circulated among the members and adopted by majority vote at a subsequent meeting of the Ohio Redistricting Commission. Transcripts of meetings of the Ohio Redistricting Commission shall be provided upon request and completion and verification through the Ohio Government Telecommunications Service.

#### Rule 05 | Calling of meetings.

After the initial meeting of the Ohio Redistricting Commission, at which the Commission is convened, a meeting of the Commission may be called upon twenty-four hours notice. Such call and notice to each member of the Ohio Redistricting Commission shall be issued jointly by the Co-Chairs, or may be dispensed with if a motion to recess a meeting designates a time certain for continuation of that meeting. However, a meeting may be jointly called by the Co-Chairs, upon proper notice, prior to a previously designated meeting, should the Co-Chairs deem it necessary.

#### Rule 06 | Quorum.

A majority of the seven members of the Ohio Redistricting Commission constitutes a quorum. A majority of the Ohio Redistricting Commission is required for any official actions of the Commission, including but not limited to the adoption of a plan of redistricting. All motions before the Ohio Redistricting Commission shall be determined by majority vote and in accordance with Article XI of the Ohio Constitution, and, if necessary, Article XIX of the Ohio Constitution. Members of the Ohio Redistricting Commission or their designees may, from time to time, conduct public hearings referred to in Rule 08, absent a quorum of members.

#### Rule 07 | Records retention and public records policies.

- (A) Pursuant to section 149.34 of the Revised Code, the Ohio Redistricting Commission shall adopt the Ohio department of administrative services general records retention schedules for general administration records, personnel records, fiscal records, and information technology records.
- (B) Pursuant to division (E) of section of 149.43 of the Revised Code, the Ohio Redistricting Commission shall adopt a public records policy.

#### Rule 08 | Public hearings.

The Co-Chairs' designated staff shall organize a series of public hearings in locations around the State of Ohio for the Ohio Redistricting Commission's members or their designees to receive public comment and input on the redistricting process. The Co-Chairs' designated staff shall notify the members of the Ohio Redistricting Commission or their designees of the time, date, and location of each public hearing in the manner prescribed in paragraph (A)(1), (A)(2), or (A)(3) of Rule 02 and in no event less than twenty-four hours prior to each public hearing.

The Co-Chairs of the Ohio Redistricting Commission, or their designees, shall preside over these public hearings. Members of the Ohio Redistricting Commission need not be present at these public hearings. Each member of the Ohio Redistricting Commission may designate an individual(s) to represent the member at any or all of these public hearings. Any individual so designated to represent a member of the Ohio Redistricting Commission shall have no voting rights. No official business or action of the Ohio Redistricting Commission shall take place at the public hearings referred to in this rule, except for the receiving of public comment and input or adopting procedural rules for the operation of the Commission; provided that, the Co-Chairs must provide at least twenty-four hours written notice to the Commission members for there to be a vote on adopting procedural rules for the operation of the Commission.

#### Rule 09 | Redistricting plans.

Any member of the Ohio Redistricting Commission, person, or organization may submit for the consideration of the Commission a proposed general assembly district plan. Any member of the Ohio Redistricting Commission, person or organization may submit for the consideration of the

Commission a congressional redistricting plan, following the expiration of the September 30, 2021 deadline in Article XIX, Section 1 of the Ohio Constitution.

Redistricting plans submitted to the Ohio Redistricting Commission for consideration should contain visual representations of the proposed boundaries. The Ohio Redistricting Commission's website shall give any person or organization access to necessary Census data.

Redistricting plans submitted by the public to the Ohio Redistricting Commission for consideration shall be submitted on the Commission's website at:

www.redistricting.ohio.gov

or by mailing to:

Ohio Redistricting Commission c/o Clerk of the Ohio Senate Ohio Statehouse Columbus, Ohio 43215

Upon receipt, the Co-Chairs' designated staff shall promptly provide electronic notification of a submitted plan to all the members of the Ohio Redistricting Commission, and cause each submitted plan to be posted on the Commission's website for the public to view.

#### Rule 10 | Consideration of redistricting plans; adoption of plan.

The Ohio Redistricting Commission shall reconvene during the week of August 29, 2021, to consider the various plans submitted to the Commission and shall meet on or before September 1, 2021, to adopt a general assembly district plan.

If no general assembly district plan is adopted on or before September 1, 2021, as contemplated in Article XI, Section 1 of the Ohio Constitution, at least three public hearings shall be held prior to the September 15, 2021 deadline, but subsequent to the September 1, 2021 meeting. Following the public hearings, the Ohio Redistricting Commission shall reconvene the week of September 12, 2021 to adopt a final general assembly district plan.

If necessary, the Ohio Redistricting Commission shall convene no later than the week of October 24, 2021 for purposes of adopting a congressional redistricting plan under Oh. Const. Art. XIX.

During the meeting or meetings of the commission, a sponsor of a plan may personally or through a representative present the substance of their plan to the members of the Redistricting Commission for a period not to exceed ten minutes, unless extended by a majority of the commission. The public may offer testimony or comment not to exceed five minutes on any redistricting plan before the commission, unless extended by a majority of the commission. The co-chairs of the Ohio Redistricting Commission may limit testimony or comments on plans before the Commission, as the Co-Chairs deem necessary.

Any person wishing to testify on a given plan must provide written notice to the Co-Chairs' designated staff prior to the meeting scheduled to consider the various plans submitted.

Members of the Ohio Redistricting Commission may ask questions of any person testifying on the various redistricting plans before the Commission during the meeting scheduled to consider these plans. Members of the Ohio Redistricting Commission may request testimony from experts during this meeting.

Only members of the Ohio Redistricting Commission may offer amendments to a general assembly district plan or, if necessary, a congressional district plan.

The Co-Chairs of the Ohio Redistricting Commission may offer amendments on behalf of those persons sponsoring redistricting plans who are not members of the Commission.

#### Rule 11 | Publication of redistricting plan.

After a final general assembly district plan is adopted by the Ohio Redistricting Commission in accordance with Article XI of the Ohio Constitution, the Co-Chairs of the Commission shall coordinate with the Governor for the publication of the adopted plan no later than September 30, 2021. The first publication of the plan shall be made electronically on the Ohio Redistricting Commission's website and in its entirety in at least four Ohio newspapers that are geographically diverse, and may be made in a preprinted insert. The second publication shall be made in abbreviated form in those newspapers pursuant to section 7.16 of the Revised Code. No further newspaper publications are required if the second, abbreviated notice meets the requirements of section 7.16 of the Revised Code.

If the Ohio Redistricting Commission adopts a congressional district plan in accordance with Article XIX of the Ohio Constitution, the Co-Chairs of the Commission shall publish the plan no later than November 15, 2021. The first publication of the plan shall be made electronically on the Ohio Redistricting Commission's website and in its entirety in at least four Ohio newspapers that are geographically diverse, and may be made in a preprinted insert. The second publication shall be made in abbreviated form in those newspapers pursuant to section 7.16 of the Revised Code. No further newspaper publications are required if the second, abbreviated notice meets the requirements of section 7.16 of the Revised Code

#### Rule 12 | Reconvening the Redistricting Commission.

Should further action be necessary pursuant to either Article XI, Section 9 or Article XIX, Section 3 of the Ohio Constitution, the Ohio Redistricting Commission shall reconvene at the joint request of the Co-Chairs subject to this chapter.

This is a working draft and subject to revision

#### Rule 01 | Establishing authority.

- (A) Article XI, Section 1 of the Ohio Constitution creates the Ohio Redistricting Commission, which is comprised of seven persons who are responsible for the redistricting of the State of Ohio for the general assembly, and, if necessary, for congress. Such persons, collectively, shall be referred to in these rules as "Members" and, individually, as "Member."
- (B) These rules are adopted in compliance with, and under the authority of, Article XI, Section 1 of the Ohio Constitution.
- (C) The rules stated herein, as supplemented by Robert's Rules of Order, shall be the procedural rules for the operation of the Ohio Redistricting Commission.

#### Rule 02 | Notices of meetings and hearings.

- (A) Any person may ascertain the time and place of all regularly scheduled meetings, the time, place, and purpose of all specially scheduled meetings, and the time and place of public hearings of the Ohio Redistricting Commission through one of the following methods:
  - (1) Consulting the website of the Ohio Redistricting Commission at:

www.redistricting.ohio.gov

- (2) Consulting the public bulletin boards located outside of the chambers of the Ohio House of Representatives and the Ohio Senate on the second floor of the Ohio Statehouse, Columbus, Ohio 43215.
- (3) Requesting electronic notice of all meetings of the Ohio Redistricting Commission. The Co-Chairs' designated staff shall jointly maintain a list of all persons who have requested such notification. A request for such notification shall:
  - (a) Contain the name of the person making the request and an email address to which electronic notice should be sent;
  - (b) Be sent in writing either:
    - (i) By mail to:

Ohio Redistricting Commission c/o Clerk of the Ohio Senate Ohio Statehouse Columbus, Ohio 43215

(ii) Or, by electronic mail to: meetings@redistricting.ohio.gov

1

- (c) Be received forty-eight hours prior to any regularly scheduled meeting, specially scheduled meeting, or public hearing.
- (C) In the event of a regularly scheduled meeting, specially scheduled meeting not of an emergency nature, or public hearing, the Co-Chairs' designated staff shall provide notice of such meeting or hearing by providing the notice described in paragraph (A)(1), (A)(2), or (A)(3) of this rule not later than twenty-four hours prior to the meeting or hearing. In the event of a special meeting of an emergency nature, the Co-Chairs' designated staff shall provide notice of such meeting by providing the notice described in paragraph (A)(1), (A)(2), or (A)(3) of this rule. In such event, however, the notice need not be given twenty-four hours prior to the meeting, but shall be given immediately upon the scheduling of such meeting.

#### Rule 03 | Open meetings.

All meetings and public hearings of the Ohio Redistricting Commission shall be held in accordance with the Sunshine Law, section 121.22 of the Revised Code, as amended. All meetings and public hearings of the Ohio Redistricting Commission shall be broadcast by electronic means of transmission using a medium readily accessible by the general public.

#### Rule 04 | Officers; participation of members; minutes.

- (A) The Ohio Redistricting Commission shall have two Co-Chairs selected by the legislative leaders in the Senate and the House of Representatives of each of the two largest political parties represented in the general assembly, acting jointly by political party to serve.
- (B) Each member of the Ohio Redistricting Commission shall be entitled to participate in all voting and debates, regardless of position held on the Commission.
- (C) Minutes of each meeting of the Ohio Redistricting Commission shall be maintained by the Co-Chairs' designated staff. Such minutes shall be circulated among the members and adopted by majority vote at a subsequent meeting of the Ohio Redistricting Commission. Transcripts and archived video of meetings of the Ohio Redistricting Commission shall be provided upon request and completion and verification through the Ohio Government Telecommunications Service.

#### Rule 05 | Calling of meetings.

After the initial meeting of the Ohio Redistricting Commission, at which the Commission is convened, a meeting of the Commission may be called upon twenty-four hours notice. Such call and notice to each member of the Ohio Redistricting Commission shall be issued jointly by the Co-Chairs, or may be dispensed with if a motion to recess a meeting designates a time certain for continuation of that meeting. However, a meeting may be jointly called by the Co-Chairs, upon proper notice, prior to a previously designated meeting, should the Co-Chairs deem it necessary.

This is a working draft and subject to revision

#### Rule 06 | Quorum.

A majority of the Seven members of the Ohio Redistricting Commission constitutes a quorum. A majority of the Ohio Redistricting Commission is required for any official actions of the Commission, including but not limited to the adoption of a plan of redistricting. All motions before the Ohio Redistricting Commission shall be determined by majority vote and in accordance with Article XI of the Ohio Constitution, and, if necessary, Article XIX of the Ohio Constitution. Members of the Ohio Redistricting Commission or their designees may, from time to time, conduct public hearings referred to in Rule 08, absent a quorum of members.

#### Rule 07 | Records retention and public records policies.

- (A) Pursuant to section 149.34 of the Revised Code, the Ohio Redistricting Commission shall adopt the Ohio department of administrative services general records retention schedules for general administration records, personnel records, fiscal records, and information technology records.
- (B) Pursuant to division (E) of section of 149.43 of the Revised Code, the Ohio Redistricting Commission shall adopt a public records policy.

#### Rule 08 | Public hearings on the process.

The Co-Chairs' designated staff shall organize a series of public hearings in locations around the State of Ohio for the Ohio Redistricting Commission's members or their designees to receive public comment and input on the redistricting process. The Co-Chairs' designated staff shall notify the members of the Ohio Redistricting Commission or their designees of the time, date, and location of each public hearing in the manner prescribed in paragraph (A)(1), (A)(2), or (A)(3) of Rule 02 and in no event less than twenty-four hours prior to each public hearing.

The Co-Chairs of the Ohio Redistricting Commission, or their designees, shall preside over these public hearings. Members of the Ohio Redistricting Commission need not be present at these public hearings. Each member of the Ohio Redistricting Commission may designate an individual(s) to represent the member at any or all of these public hearings. Any individual so designated to represent a member of the Ohio Redistricting Commission shall have no voting rights. No official business or action of the Ohio Redistricting Commission shall take place at the public hearings referred to in this rule, except for the receiving of public comment and input or adopting procedural rules for the operation of the Commission; provided that, the Co-Chairs must provide at least twenty-four hours written notice to the Commission members for there to be a vote on adopting procedural rules for the operation of the Commission.

#### Rule 09 | Redistricting plans.

Any member of the Ohio Redistricting Commission, person, or organization may submit for the consideration of the Commission a proposed general assembly district plan. Any member of the Ohio Redistricting Commission, person or organization may submit for the consideration of the Commission a congressional redistricting plan.

3

Commented [SS1]: This seems redundant.

Redistricting plans submitted to the Ohio Redistricting Commission for consideration should contain visual representations of the proposed boundaries. The Ohio Redistricting Commission's website shall give any person or organization access to necessary Census data.

Redistricting plans submitted by the public to the Ohio Redistricting Commission for consideration shall be submitted on the Commission's website at:

www.redistricting.ohio.gov

or by mailing to:

Ohio Redistricting Commission c/o Clerk of the Ohio Senate Ohio Statehouse Columbus, Ohio 43215

Upon receipt, the Co-Chairs' designated staff shall promptly provide electronic notification of a submitted plan to all the members of the Ohio Redistricting Commission, and cause each submitted plan to be posted on the Commission's website for the public to view.

#### Rule 10 | Consideration of redistricting plans; adoption of plan.

The Ohio Redistricting Commission shall reconvene during the week of August 29, 2021, to consider the various plans submitted to the Commission and shall meet on or before September 1, 2021, to adopt a general assembly district plan.

If no general assembly district plan is adopted on or before September 1, 2021, as contemplated in Article XI, Section 1 of the Ohio Constitution, at least three public hearings shall be held prior to the September 15, 2021 deadline, but subsequent to the September 1, 2021 meeting. Following the public hearings,

If no final general assembly district plan is adopted pursuant to Article XI, Section 1(C) of the Ohio Constitution on or before September 1, 2021, tthe Ohio Redistricting Commission shall reconvene the week of September 12, 2021 to adopt a final general assembly district plan.

If necessary, the Ohio Redistricting Commission shall convene no later than the week of October 24, 2021 for purposes of adopting a congressional redistricting plan under Oh. Const. Art. XIX.

During the meeting or meetings of the commission, a sponsor of a plan may personally or through a representative present the substance of their plan to the members of the Redistricting Commission for a period not to exceed ten minutes, unless extended by a majority of the commission. The public may offer testimony or comment not to exceed five minutes on any redistricting plan before the commission, unless extended by a majority of the commission. The co-chairs of the Ohio Redistricting Commission may limit testimony or comments on plans before the Commission, as the Co-Chairs deem necessary.

4

Any person wishing to testify on a given plan must provide written notice to the Co-Chairs' designated staff prior to the meeting scheduled to consider the various plans submitted.

Members of the Ohio Redistricting Commission may ask questions of any person testifying on the various redistricting plans before the Commission during the meeting scheduled to consider these plans. Members of the Ohio Redistricting Commission may request testimony from experts during this meeting.

Only members of the Ohio Redistricting Commission may offer amendments to a general assembly district plan or, if necessary, a congressional district plan.

The Co-Chairs of the Ohio Redistricting Commission may offer amendments on behalf of those persons sponsoring redistricting plans who are not members of the Commission.

#### Rule 11 | Publication of redistricting plan.

After a final general assembly district plan is adopted by the Ohio Redistricting Commission in accordance with Article XI of the Ohio Constitution, the Co-Chairs of the Commission shall coordinate with the Governor for the publication of the adopted plan no later than September 30, 2021. The first publication of the plan shall be made electronically on the Ohio Redistricting Commission's website and in its entirety in at least four Ohio newspapers that are geographically diverse, and may be made in a preprinted insert. The second publication shall be made in abbreviated form in those newspapers pursuant to section 7.16 of the Revised Code. No further newspaper publications are required if the second, abbreviated notice meets the requirements of section 7.16 of the Revised Code.

If the Ohio Redistricting Commission adopts a congressional district plan in accordance with Article XIX of the Ohio Constitution, the Co-Chairs of the Commission shall publish the plan no later than November 15, 2021. The first publication of the plan shall be made electronically on the Ohio Redistricting Commission's website and in its entirety in at least four Ohio newspapers that are geographically diverse, and may be made in a preprinted insert. The second publication shall be made in abbreviated form in those newspapers pursuant to section 7.16 of the Revised Code. No further newspaper publications are required if the second, abbreviated notice meets the requirements of section 7.16 of the Revised Code

#### Rule 12 | Reconvening the Redistricting Commission.

Should further action be necessary pursuant to either Article XI, Section 9 or Article XIX, Section 3 of the Ohio Constitution, the Ohio Redistricting Commission shall reconvene at the joint request of the Co-Chairs subject to this chapter.

5

From: Rowe, Mike

To: Strigari, Frank; PAUL.DISANTIS@OHIOHOUSE.GOV; "Matthew.Donahue@governor.ohio.gov"; Grodhaus,

Michael; Oliveti, Chris; eeredman@ohioauditor.gov
Cc: "Samantha.Herd@ohiohouse.gov"; Boas, George
Subject: [EXTERNAL] Commission map updates
Date: Sunday, September 12, 2021 9:24:31 PM

Attachments: CommissionMapUpdated.zip

## \*\*\*\*Secretary of State Security Notice\*\*\*\* This e-mail is from an external source. Think before you click links or open attachments.

Hello all,

Per our conversation, here's the data and links to maps we have drafted to address the problems with the Commission maps.

Mike Rowe Chief of Staff Ohio Senate Democratic Caucus

From: Routt, Randall < Randall.Routt@ohiosenate.gov>

**Sent:** Sunday, September 12, 2021 9:12 PM **To:** Rowe, Mike < Mike.Rowe@ohiosenate.gov>

Subject: Commission map updates

Mike,

See attached plus links below:

House

https://davesredistricting.org/join/b1601c40-811e-4b3f-bc40-744f70b0e243

Senate

https://davesredistricting.org/join/73c68188-869f-4792-bd0e-81af2e46c8a7

From: Rowe, Mike

To: <u>Strigari, Frank; Paul.Disantis@ohiohouse.gov; eeredman@ohioauditor.gov; Oliveti, Chris;</u>

Matthew.Donahue@governor.ohio.gov; Grodhaus, Michael

Subject: [EXTERNAL] Map slides

Date: Saturday, September 11, 2021 4:57:56 PM

Attachments: Senate Slides.pptx
House Slides.pptx

\*\*\*\*Secretary of State Security Notice\*\*\*\*
This e-mail is from an external source. Think before you click links or open attachments.

Hello,

Here's the slides of the House and Senate districts we discussed.

Mike Rowe

Chief of Staff Ohio Senate Minority Caucus 614-466-4371 From: Rowe, Mike

To: "Matthew.Donahue@governor.ohio.gov"; Grodhaus, Michael; Strigari, Frank;

PAUL.DISANTIS@OHIOHOUSE.GOV; eeredman@ohioauditor.gov; Oliveti, Chris

Subject: [EXTERNAL] Map slides

Date: Saturday, September 11, 2021 6:14:20 PM

Attachments: House Slides.pptx

#### \*\*\*\*Secretary of State Security Notice\*\*\*\*

This e-mail is from an external source. Think before you click links or open attachments.

Resending House slides. Let me know if you're still having trouble.

Mike

From: Matthew.Donahue@governor.ohio.gov < Matthew.Donahue@governor.ohio.gov >

Sent: Saturday, September 11, 2021 5:52 PM

To: Mgrodhaus@OhioSoS.gov; Rowe, Mike <Mike.Rowe@ohiosenate.gov>; Strigari, Frank

<Frank.Strigari@ohiosenate.gov>; PAUL.DISANTIS@OHIOHOUSE.GOV; eeredman@ohioauditor.gov;

Oliveti, Chris <coliveti@OhioSOS.Gov> **Subject:** RE: [EXTERNAL] Map slides

Mike R,

I am having the same issue as Mike D. Thank you for hosting us this afternoon.

Matt

From: Grodhaus, Michael <mgrodhaus@OhioSOS.Gov>

Sent: Saturday, September 11, 2021 5:17 PM

To: Rowe, Michael < MIKE.ROWE@OHIOSENATE.GOV >; Strigari, Francis

<<u>FRANK.STRIGARI@OHIOSENATE.GOV</u>>; Disantis, Paul <<u>PAUL.DISANTIS@OHIOHOUSE.GOV</u>>; <u>eeredman@ohioauditor.gov</u>; Oliveti, Chris <<u>coliveti@OhioSOS.Gov</u>>; Donahue, Matthew

<Matthew.Donahue@governor.ohio.gov>

Subject: RE: [EXTERNAL] Map slides

Mike,

Maybe it's just me, but the House PowerPoint files appears to be blank.

D. Michael Grodhaus | Chief Legal Counsel

Office of the Ohio Secretary of State



**Notice:** This message is intended for use only by the individual or entity to whom or which it is addressed and may contain information that is privileged, confidential and/or otherwise exempt from disclosure under applicable law. If the reader of this message is not the intended recipient, or the employee or agent responsible for delivering the message to the intended recipient, you are hereby notified that any dissemination, distribution or copying of this communication is strictly prohibited. If you have received this communication in error, please notify me immediately by telephone. Thank you.

From: Rowe, Mike < Mike.Rowe@ohiosenate.gov > Sent: Saturday, September 11, 2021 4:57 PM

To: Strigari, Frank < Frank. Strigari@ohiosenate.gov >; Paul. Disantis@ohiohouse.gov;

eeredman@ohioauditor.gov; Oliveti, Chris <coliveti@OhioSOS.Gov>;

Matthew.Donahue@governor.ohio.gov; Grodhaus, Michael <mgrodhaus@OhioSOS.Gov>

Subject: [EXTERNAL] Map slides

\*\*\*\*Secretary of State Security Notice\*\*\*\*

This e-mail is from an external source. Think before you click links or open attachments.

Hello,

Here's the slides of the House and Senate districts we discussed.

Mike Rowe

Chief of Staff Ohio Senate Minority Caucus 614-466-4371

**CAUTION:** This is an external email and may not be safe. If the email looks suspicious, please do not click links or open attachments and forward the email to <a href="mailto:csc@ohio.gov">csc@ohio.gov</a> or click the Phish Alert Button if available.

From: Rowe, Mike

Strigari, Frank; PAUL.DISANTIS@OHIOHOUSE.GOV; Emily Redman; Oliveti, Chris; Matthew.Donahue@governor.ohio.gov; Grodhaus, Michael; Samantha.Herd@ohiohouse.gov; Andy.DiPalma@ohiohouse.gov; Sarah.Cherry@ohiohouse.gov To:

Cc: Stockman, Scott; Rothey, Kristin [EXTERNAL] Meeting delay Subject:

Date: Sunday, September 12, 2021 12:38:36 PM

#### \*\*\*\*Secretary of State Security Notice\*\*\*\* This e-mail is from an external source. Think before you click links or open attachments.

Hello all,

We need to delay our meeting today until 2pm. Let's meet then in the Minority Conference room. Thanks.

#### Mike Rowe

Chief of Staff Ohio Senate Minority Caucus 614-466-4371

From: Rowe, Mike

To: Grodhaus, Michael; Oliveti, Chris; Strigari, Frank; PAUL.DISANTIS@OHIOHOUSE.GOV; Emily Redman;

Matthew.Donahue@governor.ohio.gov; Samantha.Herd@ohiohouse.gov; Sarah.Cherry@ohiohouse.gov

Subject: [EXTERNAL] Presentation of Democratic map changes

**Date:** Monday, September 13, 2021 3:20:36 PM

\*\*\*\*Secretary of State Security Notice\*\*\*\*
This e-mail is from an external source. Think before you click links or open attachments.

Hello all,

Here's the slide presentation for our changes to the Commission maps.

Mike Rowe

Senate: https://docs.google.com/presentation/d/1WvOHAn6KBiEGCjOZMPhanPefQRwKIDel/edit?usp=sharing&ouid=115913037707256495266&rtpof=true&sd=true

House: <a href="https://docs.google.com/presentation/d/1gvgEs3-CBe6N6t\_G0BDLLZl1FK\_qENMo/edit?usp=sharing&ouid=115913037707256495266&rtpof=true&sd=true">https://docs.google.com/presentation/d/1gvgEs3-CBe6N6t\_G0BDLLZl1FK\_qENMo/edit?usp=sharing&ouid=115913037707256495266&rtpof=true&sd=true</a>

From: Paul.Disantis@ohiohouse.gov

To: "Matthew.Donahue@governor.ohio.gov"; Frank.Strigari@ohiosenate.gov; Grodhaus, Michael

Subject: [EXTERNAL] RE: Draft-Oath

Date: Thursday, August 5, 2021 10:30:25 AM

**Attachments:** image001.png

image002.jpg

#### \*\*\*\*Secretary of State Security Notice\*\*\*\* This e-mail is from an external source. Think before you click links or open attachments.

Do we need to get the schedule of meetings approved at the first hearing on Friday?

From: Matthew.Donahue@governor.ohio.gov < Matthew.Donahue@governor.ohio.gov >

Sent: Thursday, August 5, 2021 8:39 AM

To: Disantis, Paul <Paul.Disantis@ohiohouse.gov>; Frank Strigari <Frank.Strigari@ohiosenate.gov>;

Mgrodhaus@OhioSoS.gov

Subject: Draft-Oath

Gentlemen,

Would this be acceptable to everyone?

Matt

PRIVILEGED ATTORNEY-CLIENT COMMUNICATION AND/OR PRIVILEGED ATTORNEY WORK PRODUCT AND/OR SUBJECT TO THE COMMON INTEREST PRIVILEGE

#### NOT FOR PUBLIC RELEASE

Matthew J. Donahue Chief Legal Counsel Office of Ohio Governor Mike DeWine (614) 644-0825 matthew.donahue@governor.ohio.gov

www.governor.ohio.gov

Confidentiality Notice: This message is intended for use only by the individual or entity to whom or which it is addressed and may contain information that is privileged, confidential and/or otherwise exempt from disclosure under applicable law. If the reader of this message is not the intended recipient, or the employee or agent responsible for delivering the message to the intended recipient, you are hereby notified that any dissemination, distribution or copying of this communication is strictly prohibited. If you have received this communication in error, please notify me immediately by telephone. Thank you.

From: Paul.Disantis@ohiohouse.gov

To: Frank.Strigari@ohiosenate.gov; Matthew.Donahue@governor.ohio.gov

Cc: Grodhaus, Michael
Subject: [EXTERNAL] RE: Draft-Oath

**Date:** Thursday, August 5, 2021 8:57:41 AM

\*\*\*\*Secretary of State Security Notice\*\*\*\*
This e-mail is from an external source. Think before you click links or open attachments.

### Agreed Sent from my Verizon, Samsung Galaxy smartphone ----- Original message -----From: "Strigari, Frank" < Frank. Strigari@ohiosenate.gov> Date: 8/5/21 8:56 AM (GMT-05:00) To: Matthew.Donahue@governor.ohio.gov Cc: "Disantis, Paul" < Paul. Disantis@ohiohouse.gov>, Mgrodhaus@ohiosos.gov Subject: Re: Draft-Oath Looks good to me. Thanks, Matt. Frank Sent from my iPhone On Aug 5, 2021, at 8:41 AM, Matthew.Donahue@governor.ohio.gov wrote: Gentlemen, Would this be acceptable to everyone? Matt PRIVILEGED ATTORNEY-CLIENT COMMUNICATION AND/OR PRIVILEGED ATTORNEY WORK PRODUCT AND/OR SUBJECT TO THE COMMON INTEREST PRIVILEGE NOT FOR PUBLIC RELEASE

<image003.jpg>

Matthew J. Donahue Chief Legal Counsel Office of Ohio Governor Mike DeWine (614) 644-0825 matthew.donahue@governor.ohio.gov www.governor.ohio.gov

Confidentiality Notice: This message is intended for use only by the individual or entity to whom or which it is addressed and may contain information that is privileged, confidential and/or otherwise exempt from disclosure under applicable law. If the reader of this message is not the intended recipient, or the employee or agent responsible for delivering the message to the intended recipient, you are hereby notified that any dissemination, distribution or copying of this communication is strictly prohibited. If you have received this communication in error, please notify me immediately by telephone. Thank you.

< Redistricting Commission Oath draft 1.rtf>

From: Paul.Disantis@ohiohouse.gov
To: Frank.Strigari@ohiosenate.gov

Cc: Matthew.Donahue@governor.ohio.gov; Grodhaus, Michael

Subject: [EXTERNAL] RE: Draft-Oath

**Date:** Thursday, August 5, 2021 10:46:36 AM

## \*\*\*\*Secretary of State Security Notice\*\*\*\* This e-mail is from an external source. Think before you click links or open attachments.

Sounds right to me. We are trying to get the Ds to agree to the schedule but Sam requested an additional stop in Akron/Canton. Matt, can you add the setting of the meeting establishing the rules to the agenda so they address it tomorrow?

From: Strigari, Frank <Frank.Strigari@ohiosenate.gov>

Sent: Thursday, August 5, 2021 10:43 AM

To: Disantis, Paul < Paul. Disantis@ohiohouse.gov>

Cc: Matthew.Donahue@governor.ohio.gov; Mgrodhaus@ohiosos.gov

Subject: Re: Draft-Oath

Like a chair of any board/commission, I think the co-chairs could simply announce/set the schedule of informal regional hearings without a vote of the commission tomorrow. But, the co-chairs could propose a schedule to the commission tomorrow (that should hopefully be agreed on in advance of tomorrow) and have the commission approve without objection?

Of course, establishing the date of the commission meeting where the rules are considered/voted on will need approval of the commission in accordance with the constitution.

Does anyone agree/disagree with any of this?

Frank

Sent from my iPhone

On Aug 5, 2021, at 10:30 AM, Paul.Disantis@ohiohouse.gov wrote:

Do we need to get the schedule of meetings approved at the first hearing on Friday?

From: Matthew.Donahue@governor.ohio.gov < Matthew.Donahue@governor.ohio.gov > Sent: Thursday, August 5, 2021 8:39 AM

**To:** Disantis, Paul < <u>Paul.Disantis@ohiohouse.gov</u>>; Frank Strigari < <u>Frank.Strigari@ohiosenate.gov</u>>; <u>Mgrodhaus@OhioSoS.gov</u>

Subject: Draft-Oath

Gentlemen,

Would this be acceptable to everyone?

Matt

PRIVILEGED ATTORNEY-CLIENT COMMUNICATION AND/OR PRIVILEGED ATTORNEY WORK PRODUCT AND/OR SUBJECT TO THE COMMON INTEREST PRIVILEGE

NOT FOR PUBLIC RELEASE

<image002.jpg>
Matthew J. Donahue
Chief Legal Counsel
Office of Ohio Governor Mike DeWine
(614) 644-0825
matthew.donahue@governor.ohio.gov
www.governor.ohio.gov

Confidentiality Notice: This message is intended for use only by the individual or entity to whom or which it is addressed and may contain information that is privileged, confidential and/or otherwise exempt from disclosure under applicable law. If the reader of this message is not the intended recipient, or the employee or agent responsible for delivering the message to the intended recipient, you are hereby notified that any dissemination, distribution or copying of this communication is strictly prohibited. If you have received this communication in error, please notify me immediately by telephone. Thank you.

From: <u>Matthew.Donahue@governor.ohio.gov</u>

To: PAUL.DISANTIS@OHIOHOUSE.GOV; FRANK.STRIGARI@OHIOSENATE.GOV

Cc: Grodhaus, Michael
Subject: [EXTERNAL] RE: Draft-Oath

**Date:** Thursday, August 5, 2021 9:23:27 AM

## \*\*\*\*Secretary of State Security Notice\*\*\*\* This e-mail is from an external source. Think before you click links or open attachments.

Than you

From: Paul.Disantis@ohiohouse.gov < Paul.Disantis@ohiohouse.gov >

Sent: Thursday, August 5, 2021 8:58 AM

To: Strigari, Francis <FRANK.STRIGARI@OHIOSENATE.GOV>; Donahue, Matthew

<Matthew.Donahue@governor.ohio.gov>

Cc: Grodhaus, David < Mgrodhaus@OhioSoS.gov>

Subject: RE: Draft-Oath

Agreed

Sent from my Verizon, Samsung Galaxy smartphone

----- Original message -----

From: "Strigari, Frank" < Frank. Strigari@ohiosenate.gov>

Date: 8/5/21 8:56 AM (GMT-05:00)

To: Matthew.Donahue@governor.ohio.gov

Cc: "Disantis, Paul" < Paul. Disantis@ohiohouse.gov >, Mgrodhaus@ohiosos.gov

Subject: Re: Draft-Oath

Looks good to me. Thanks, Matt.

Frank

Sent from my iPhone

On Aug 5, 2021, at 8:41 AM, Matthew.Donahue@governor.ohio.gov wrote:

Gentlemen,

Would this be acceptable to everyone?

Matt

PRIVILEGED ATTORNEY-CLIENT COMMUNICATION AND/OR PRIVILEGED ATTORNEY WORK PRODUCT AND/OR SUBJECT TO THE COMMON INTEREST PRIVILEGE

NOT FOR PUBLIC RELEASE

<image003.jpg>
Matthew J. Donahue
Chief Legal Counsel
Office of Ohio Governor Mike DeWine
(614) 644-0825
matthew.donahue@governor.ohio.gov
www.governor.ohio.gov

Confidentiality Notice: This message is intended for use only by the individual or entity to whom or which it is addressed and may contain information that is privileged, confidential and/or otherwise exempt from disclosure under applicable law. If the reader of this message is not the intended recipient, or the employee or agent responsible for delivering the message to the intended recipient, you are hereby notified that any dissemination, distribution or copying of this communication is strictly prohibited. If you have received this communication in error, please notify me immediately by telephone. Thank you.

<Redistricting Commission Oath draft 1.rtf>

**CAUTION:** This is an external email and may not be safe. If the email looks suspicious, please do not click links or open attachments and forward the email to <a href="mailto:csc@ohio.gov">csc@ohio.gov</a> or click the Phish Alert Button if available.

From: Strigari, Frank

To: Rowe, Mike; Samantha.Herd@ohiohouse.gov

Cc: PAUL.DISANTIS@OHIOHOUSE.GOV; Emily Redman; Oliveti, Chris; Matthew.Donahue@governor.ohio.gov;

Grodhaus, Michael; Andy.DiPalma@ohiohouse.gov; Stockman, Scott; Rothey, Kristin;

Sarah.Cherry@ohiohouse.gov

Subject: [EXTERNAL] RE: Meeting delay

**Date:** Sunday, September 12, 2021 9:12:36 PM

## \*\*\*\*Secretary of State Security Notice\*\*\*\* This e-mail is from an external source. Think before you click links or open attachments.

#### Mike/Sam,

As a follow up to our discussion at our meeting today, can we still expect to receive from you the electronic equivalency files sometime today/tonight? We're really looking forward to seeing those files so that our respective Commission members can have clearer insight into the specifics of your proposals, and correspondingly enable them to work with your members towards a possible solution.

Any insight you can provide on timing would be greatly appreciated.

Thanks again for your efforts.

Frank

From: Rowe, Mike

Sent: Sunday, September 12, 2021 12:38 PM

**To:** Strigari, Frank; PAUL.DISANTIS@OHIOHOUSE.GOV; Emily Redman; Oliveti, Chris; Matthew.Donahue@governor.ohio.gov; Grodhaus, Michael; Samantha.Herd@ohiohouse.gov;

Andy.DiPalma@ohiohouse.gov; Sarah.Cherry@ohiohouse.gov

Cc: Stockman, Scott; Rothey, Kristin

Subject: Meeting delay

Hello all,

We need to delay our meeting today until 2pm. Let's meet then in the Minority Conference room. Thanks.

#### Mike Rowe

Chief of Staff Ohio Senate Minority Caucus 614·466·4371

#### CERTIFICATE OF SERVICE

I, Freda J. Levenson, hereby certify that on October 22, 2021, I caused a true and correct copy of the following documents to be served by email upon the counsel listed below:

- 1. Affidavit of Freda J. Levenson
- 2. Evidence of Relators, Documents Produced in Discovery, Volume 1 of 13
- 3. Evidence of Relators, Documents Produced in Discovery, Volume 2 of 13
- 4. Evidence of Relators, Documents Produced in Discovery, Volume 3 of 13
- 5. Evidence of Relators, Documents Produced in Discovery, Volume 4 of 13
- 6. Evidence of Relators, Documents Produced in Discovery, Volume 5 of 13
- 7. Evidence of Relators, Documents Produced in Discovery, Volume 6 of 13
- 8. Evidence of Relators, Documents Produced in Discovery, Volume 7 of 13
- 9. Evidence of Relators, Documents Produced in Discovery, Volume 8 of 13
- 10. Evidence of Relators, Documents Produced in Discovery, Volume 9 of 13
- 11. Evidence of Relators, Documents Produced in Discovery, Volume 10 of 13
- 12. Evidence of Relators, Documents Produced in Discovery, Volume 11 of 13
- 13. Evidence of Relators, Documents Produced in Discovery, Volume 12 of 13
- 14. Evidence of Relators, Documents Produced in Discovery, Volume 13 of 13

DAVE YOST

OHIO ATTORNEY GENERAL

Bridget C. Coontz (0072919)

Julie M. Pfeiffer (0069762)

Michael A. Walton (0092201)

Michael J. Hendershot (0081842)

30 E. Broad St.

Columbus, OH 43215

Tel: (614) 466-2872

Fax: (614) 728-7592

bridget.coontz@ohioago.gov

julie.pfeiffer@ohioago.gov

michael.walton@ohioago.gov

michael.hendershot@ohioago.gov

Counsel for Respondents Governor Mike DeWine, Secretary of State Frank LaRose, and Auditor Keith Faber

W. Stuart Dornette (0002955)

Beth A. Bryan (0082076)

Philip D. Williamson (0097174)

TAFT STETTINIUS & HOLLISTER LLP

425 Walnut St., Suite 1800

Cincinnati, OH 45202

Tel: (513) 381-2838

dornette@taftlaw.com

bryan@taftlaw.com

pwilliamson@taftlaw.com

Phillip J. Strach (PHV 25444-2021)

Thomas A. Farr (PHV 25461-2021)

John E. Branch (PHV 25460-2021)

Alyssa M. Riggings (PHV 25441-2021)

Greg McGuire (PHV 25483-2021)

NELSON MULLINS RILEY & SCARBOROUGH LLP

4140 Parklake Ave., Ste. 200

Raleigh, NC 27612

phil.strach@nelsonmullins.com

tom.farr@nelsonmullins.com

john.branch@nelsonmullins.com

alyssa.riggins@nelsonmullins.com greg.mcguire@nelsonmullins.com

Tel: (919) 329-3812

Counsel for Respondents Senate President Matt Huffman and House Speaker Robert Cupp

John Gilligan (0024542)
Diane Menashe (0070305)
ICE MILLER LLP
250 West St., Ste., 700
Columbus, OH 43215
john.gilligan@icemiller.com
diane.menashe@icemiller.com

Counsel for Respondents Senator Vernon Sykes and House Minority Leader Emilia Sykes

Erik J. Clark (0078732) Ashley Merino (0096853) ORGAN LAW LLP 1330 Dublin Rd. Columbus, OH 43215

Tel: (614) 481-0900 Fax: (614) 481-0904

Counsel for Respondent Ohio Redistricting Commission

/s/ Freda J. Levenson